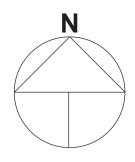


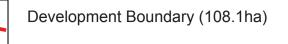
J:\5300\5352\LANDS\Plans\5352-L-01-E Masterplan.indd

North Barton Road Land Owners Group Cambridge

## ILLUSTRATIVE MASTERPLAN



## <u>KEY</u>



- Residential Development (32.8ha)
- Proposed School (2.2ha)
- Proposed Local Centre (0.7ha)
- Indicative Equipped Play Areas



1

2

3

4

Site access via Barton Road with signal controlled crossroad junctions

Links with wider footpath and cycleway network



6

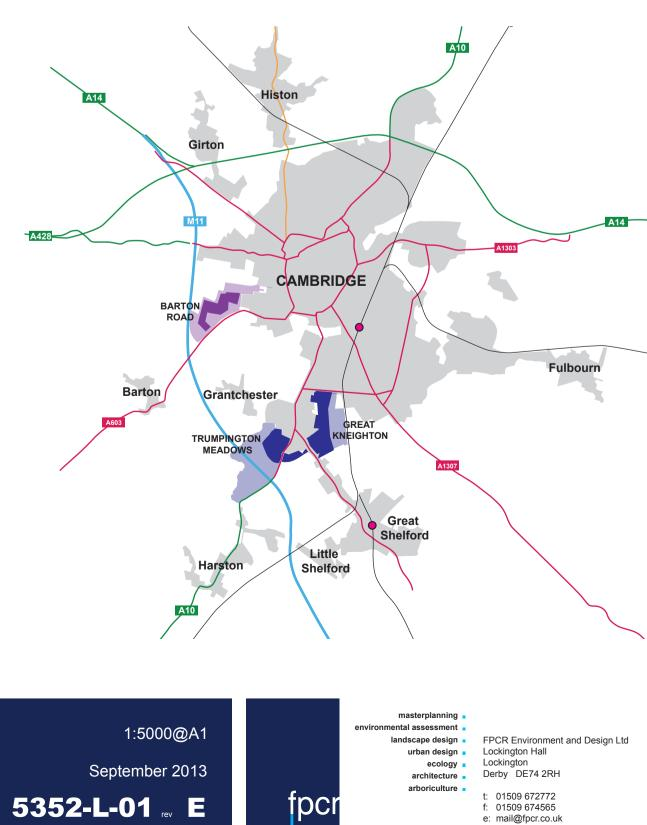
Retained Trees and Hedgerows

- Proposed Trees and Woodland
- Public Open Space/New Habitat (72.4ha)
- Lake/Attenuation Pond
- Existing Public Right of Way
- Existing Cycleway/National Trail



. ->

Footpath/Cycleway



e: mail@fpcr.co.uk w: www.fpcr.co.uk