

PLANNED TREE MAINTENANCE

Tree Works Notification	С	created By:			
Public Scrutiny	D	Pate:			
Tree Works reference nu	mber and schedule	e title			
Wards included within p	anned works:				
Abbey	East Chesterton	Queen Ediths			
Arbury	Kings Hedges	Romsey			
Castle	Market	Trumpington			
Cherry Hinton	Newnham	West Chesterton			
Coleridge	Petersfield				
Within following Council Highways	Housing	Parks			
Size of schedule – based	on number of tree	s included witihin:			
Small	Medium	Large $(> 50 \text{ trees})$			
Small (< 10 trees) Imedium (11 - 50 trees) Large (> 50 trees) Brief description of the works					

PO Box 700, Cambridge, CB1 0JH

www.cambridge.gov.uk • Switchboard: 01223 457000



Tree Works Notification

For tree works submitted under a 'Tree Works Notification' I refer you to Policy GM3 of the Cambridge City Council Citywide Tree Strategy 2016-2026 Part 2:

"All planned tree works will be published on the Council website and through site notices for the community to access at least 20 working days before implementation. The council sees this as an important tool for communicating to the local community about tree work planned for their area and the reasons why the works are necessary." https://www.cambridge.gov.uk/tree-strategy

The notification period will run for 20 days from the date of publication of the schedule.

The majority of the works contained within these schedules consists of minor pruning to address health and safety issues, or more significant works to remove trees that are obviously dead, dying or diseased, or replacement planting for trees that have been removed.

A brief outline of the planned works can be found in the table shown above however; full details of the planned works can be found within the attached schedules and maps.

Please note: where trees are due to be felled, these are marked on site with green tape.

Public Scrutiny

For tree works submitted for 'Public Scrutiny' A brief outline of the planned works which we wish to be publicly scrutinised can be found within the attached schedules and maps which will be available for ten working days following the date of publication.

The planned works could involve either removing healthy trees over 75mm in diameter as measured at 1.5m above ground level and/or any tree work or batch of works that will have a significant impact on the landscape character of an area as assessed by an arboricultural officer. This will include crown reductions of over 30% in branch length on trees that have not previously been reduced.

The table above provides details of the works which are open for public scrutiny, please note that some tree works schedules may contain other works in other service areas than those open to this level of scrutiny. The following details only relate to the significant works considered for scrutiny. Please note: where trees are

due to be felled, these are clearly marked on site with green tape.

I refer you to Policy GM5 of the Cambridge City Council <u>Citywide Tree Strategy</u> <u>2016-2026 Part 2</u>:

"When considering tree works on City Council land, the Council will invite resident and stakeholder comment regarding the following kinds of work:

- a) Any tree work which will have a significant impact on the character of an area.
- b) Felling healthy trees of over 75mm diameter"

If you wish to make a comment about any of the works proposed, please submit them via this link: <u>Comment on a tree work schedule</u>. All unresolved objections to tree work subject to public scrutiny will be determined by the relevant Executive Councillor.

ARBORICULTURAL WORKS ORDER

CAMBRIDGE CITY COUNCIL

Sheet: 1 of 29

Works Order

Item Ref: 02403

UTT COUNCIL				
Location: April/May25		Order no/ref:		
		Contract/Client Ref: Item created: 21 May 2025		
Site type:		Priority of works: Start on/after: Complete by:		
Tree/Item code	Species/Work required	Rate Quantity	Cost	

Alex Wood Road (ALEXWO), Arbury

Sgl/7 (080632)	Prunus (Purple-leaf Plum) (Prunus cerasifera 'Nigra') o/s 80		
	(///caves.palm.carry)		
RDW Rem	deadwood	1 tree	0.00

Anstey Way (ANSTEW), Trumpington

Sgl/32 (390500) Prunus (Flowering Cherry) (Prunus 'Tai Haku') Grass area outside shops (///asks.held.items) RFR Rem - tree for replant dead tree	1 tree	0.00
Sgl/35 (390464) Prunus (Flowering Cherry) (Prunus 'Tai Haku') Grass area outside shops (///type.along.just) RFR Rem - tree for replant dead tree	1 tree	0.00
Brookside (BROOKT), Market		
Sgl/5 (382016) Beech (Common) (Fagus sylvatica) opp 30 (///lonely.insist.worry) RDW Rem - deadwood	1 tree	0.00
Cherry Hinton Road (CHERRI), Cherry Hinton		
SgI/53 (322272) Prunus (Unspecified) (Prunus species) (///pest.saying.grand) BRANC Reduce specified branch by prune the end of the primary branch by 2-3m on the southwestern side of the tree and over the road adjacent house no. 470	1 tree	

Sheet: 1



ARBORICULTURAL WORKS ORDER

Sheet: 2 of 29

Works Order

Tree/Item code Species/Work required	Rate	Quantity	Cost
Chesterton Road (CHESTS), West Chesterton			
Sgl/110 (041468) Lime (Common) (Tilia x europaea) (///sunset.harp.combini CL3 Crown lift to 3m	ng)	1 tree	
Sgl/111 (041448) Lime (Common) (Tilia x europaea) (///policy.sage.reach) CL3 Crown lift to 3m CRB C/R - to clear building by 1m		1 tree 1 tree	0.00
Sgl/112 (041472) Lime (Common) (Tilia x europaea) (///pans.trying.liked) CL3 Crown lift to 3m		1 tree	
Coleridge Recreation Ground (COLERT), Coleridge			
Sgl/152 (511656) Hornbeam (Common) (Carpinus betulus) (///harder.flat.dw CL2.5 Crown lift to 2.5m	ell)	1 tree	
Sgl/154 (511648) Hornbeam (Common) (Carpinus betulus) (///villa.cases.too CL2.5 Crown lift to 2.5m	ls)	1 tree	
Craister Court (CRAISC), Kings Hedges			
Sgl/7 (236828) Maple (Norway) (Acer platanoides) r/o 4 (///thanks.rash.soft CLG C/L - gardenside to over no.4's garden and building extension by	ly)	1 tree	0.00
4m CRG C/R - gardenside by gentally prune back lower canopy over the garden of no.5 Craister Courts rear garden.		1 tree	0.00
Crematorium (CREMAT), South Cambs			
Sgl/248 (512712) Beech (Common) (Fagus sylvatica) 1 (///flops.serve.bride) RT1 Remove tree leaving 1m high stump		1 tree	
Sgl/251 (512724) Beech (Common) (Fagus sylvatica) (///magic.search.noses) RT1 Remove tree leaving 1m high stump		1 tree	



ARBORICULTURAL WORKS ORDER

Sheet: 3 of 29

Works Order

Tree/Item code	Species/Work required	Rate	Quantity	Cost
Danesbury Court (D	ANESC), Romsey			
	Apple (Crab Cv.) (Malus x moerlandsii 'Profusion') s/o 93a Vine (///broad.breed.crest) by over drive by 1-1.5m to clear building by 0.5m	ery Road	1 tree 1 tree	0.00 0.00
Galfrid Road (GALFF	RR), Abbey			
	Prunus (Wild Cherry) (Prunus avium) along out building of no (///weeks.hurry.games) tree and kill root (x 7 tree) - remove all stems with red er paint.	5	7 trees	0.00
	Prunus (Wild Cherry) (Prunus avium) along fence of no 5 (/// nmended Works - see Comments (x 2 tree) - reduce in t to approx 6 ft, to be maintained as part of hedgerow in e.	'images.b	ugs.castle) 2 trees	
Golding Road (GOLD	IR), Coleridge			
SgI/1 (189940) CRG C/R -	Lime (Small Leaved) (Tilia cordata) s/o 30 (///wires.undulat gardenside by back to boundary 30 Ashbury close	ion.drill)	1 tree	0.00
Gunhild Court (GUN	HID), Queen Ediths			
SgI/14 (325056) CRB C/R - soft g	Maple (Sycamore Cv.) (Acer pseudoplatanus 'Negenia') o/s 30 (///surely.pink.rival) to clear building by 1-2m only pruning secondary branches or rowth	0	1 tree	0.00
Iver Close (IVERCL),	Cherry Hinton			
SgI/1 (981944) RT1 Remo	Elder (Common) (Sambucus nigra) (///bleat.sweep.oiled) ve tree leaving 1m high stump		1 tree	



Sheet: 4 of 29

ARBORICULTURAL WORKS ORDER

Works Order

Tree/Item code Species/V	Vork required	Rate	Quantity	Cost
Lammas Land (LAMMAN), Newn	ham			
	(Goat) (Salix caprea) (///purple.length.silly) coundary of bowling green fence line edge		1 tree	0.00
Logans Way (LOGANW), East Ch	esterton			
	(Golden Weeping) (Salix x sepulcralis var. chrysoco	ma)		
	nds.risks.beard) branch remove fallen primary banch		1 tree	0.00
Orchard Avenue (ORCHAA), We	st Chesterton			
Sgl/18 (427428) Apple (T RFR Rem - tree for rep	hree Lobed Crab) (Malus trilobata) o/s 25/27 (/// plant	ranks.rang	jes.match) 1 tree	0.00
Perse Way (PERSEW), Arbury				
(///share	Wild Cherry) (Prunus avium) s/o 64 Roseford Road es.guess.chefs)		1 +	0.00
RDW Rem - deadwood .	3 to 4 major pieces of Deadwood in Lower crown		1 tree	0.00
a	acia (Common) (Robinia pseudoacacia) o/s 132-134 ed.ranked.master)	ļ		
CRX C/R - to previous BRANC Reduce specified front garden of 13	branch by reduce lowest primary branch over		1 tree 1 tree	0.00
Romsey Recreation Ground (RO	MSES), Romsey			
Sgl/1 (529604) Lime (Uns	specified) (Tilia species) (///gasp.cotton.mute) located over drive of 93a		1 tree	0.00
RDW Rem - deadwood 2	specified) (Tilia species) (///puppy.tens.return) 2 x large pieces located within the mid crown. path and the other Parkside		1 tree	0.00
RDW Rem - deadwood 2	nspecified) (Tilia species) (///jobs.erase.pool) 2 x large pieces located within the mid crown. path and the other Parkside		1 tree	0.00



Sheet: 5 of 29

ARBORICULTURAL WORKS ORDER

Works Order

Tree/Item code Species/Work required Rate	Quantity	Cost
Sgl/117 (529628) Lime (Unspecified) (Tilia species) (///sorry.share.grin) RDW Rem - deadwood 2 x large pieces located within the mid crown. one over the footpath and the other Parkside	1 tree	0.00
Sandwick Close (SANDWC), Kings Hedges		
Sgl/5 (239416) Gleditsia (Honey Locust) (Gleditsia triacanthos) o/s 5 (///crate.eate CRB C/R - to clear building by - prune back from building to achieve 4-5m clearance.	n.shaky) 1 tree	0.00
Sheeps Green South (COEFEO), Newnham		
Sgl/37 (511244) Willow (Goat) (Salix caprea) (///lamp.honest.lend) BRANC Reduce specified branch by reduce primary stem leaning on top of building back by 2-3m. make sure remaining stem is not touching the building	1 tree	
Teversham Drift (TEVERE), Cherry Hinton		
 Grp/12 (155839) Elder (Common) (Sambucus nigra) (///vows.hooks.ashes) COP Coppice (x 10 tree) coppice elder, ash and elm suckers growing next to property wall and garden fence of no.7 also cut clear fallen branch from beech. Leave stacked at base of tree. 	10 trees	0.00
Topham Way (TOPHAW), Arbury		
Sgl/14 (093832) Ash (Common) (Fraxinus excelsior) Dec-14 (///nodded.marked.outf RDW Rem - deadwood	fit) 1 tree	0.00
Sgl/22 (093872) Ash (Common) (Fraxinus excelsior) opp 30-32 (///wire.spray.feeds) CRG C/R - gardenside by - reduce over rear garden by 2-3m RDW Rem - deadwood	1 tree 1 tree	0.00 0.00
Sgl/30 (093816) Ash (Common) (Fraxinus excelsior) opp 2 (///woes.deny.jukebox) RDW Rem - deadwood	1 tree	0.00
Sgl/31 (093808) Ash (Common) (Fraxinus excelsior) corner (///cages.gravel.cried) RDW Rem - deadwood	1 tree	0.00
Sgl/32 (093804) Ash (Common) (Fraxinus excelsior) opp 6 (///hugs.descended.glitz) RDW Rem - deadwood	1 tree	0.00



Sheet: 6 of 29

ARBORICULTURAL WORKS ORDER

Works Order

Tree/Item code	Species/Work required	Rate Quan	tity Cost
Wulfstan Way (WUL	.FSW), Queen Ediths		
SgI/1 (330721) RBR Rem	Stump (Stump) os 16 stump (///parks.meals.driven) - tree by root	1 tr	ree 0.00
Expenditure co	2		
	Expenditure code not specified		
Schedule item	analysis :-		
CLG	C/L - gardenside to	1 tree @	0.00
COP	Coppice	10 trees @	0.00
CRB	C/R - to clear building by	4 trees @	0.00
CRG	C/R - gardenside by	3 trees @	0.00
CRS	C/R - sides by	1 tree @	0.00
CRT	C/R - by	1 tree @	0.00
CRX	C/R - to previous reduction points	1 tree @	0.00
RBR	Rem - tree by root	1 tree @	0.00
RDW	Rem - deadwood	12 trees @	0.00
RFR	Rem - tree for replant	4 trees @	0.00
RHG	Remove - lodging branch	1 tree @	0.00
<pre></pre>	Rem - tree and kill root	7 trees @	0.00

Contractor:	Total c	ost: 0.00
	(Issued by:	
	Issued by:	
		Kenny McGregeor

ARBORICULTURAL WORKS ORDER



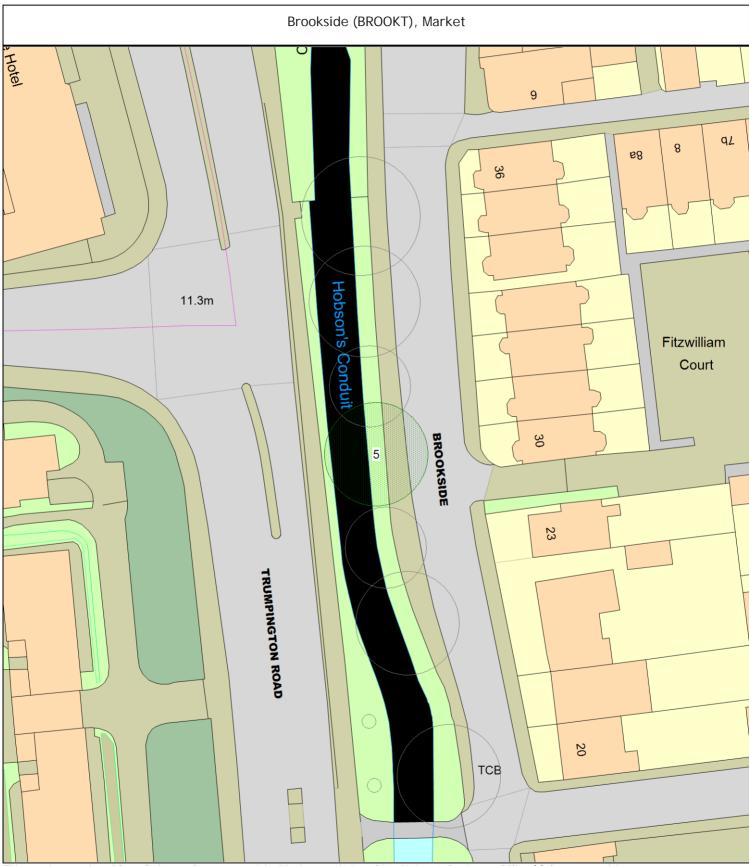
This map is reproduced from Ordnance Survey material with the permission of Her Majesty's Stationery Office (c) Crown copyright. Unauthorised reproduction infringes Crown copyright and may lead to prosecution or civil proceedings." Cambridge City Council (Licence No. 100019730) 2006.

CAMBRIDGE CITY COUNCIL



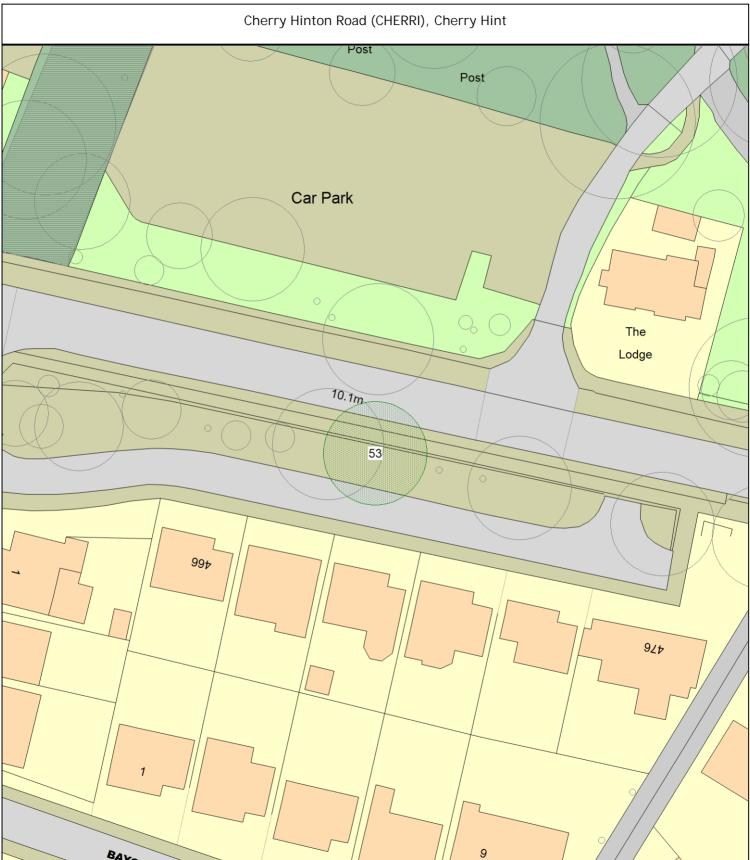
This map is reproduced from Ordnance Survey material with the permission of Her Majesty's Stationery Office (c) Crown copyright. Unauthorised reproduction infringes Crown copyright and may lead to prosecution or civil proceedings." Cambridge City Council (Licence No. 100019730) 2006.

CAMBRIDGE CITY COUNCIL



This map is reproduced from Ordnance Survey material with the permission of Her Majesty's Stationery Office (c) Crown copyright. Unauthorised reproduction infringes Crown copyright and may lead to prosecution or civil proceedings." Cambridge City Council (Licence No. 100019730) 2006.



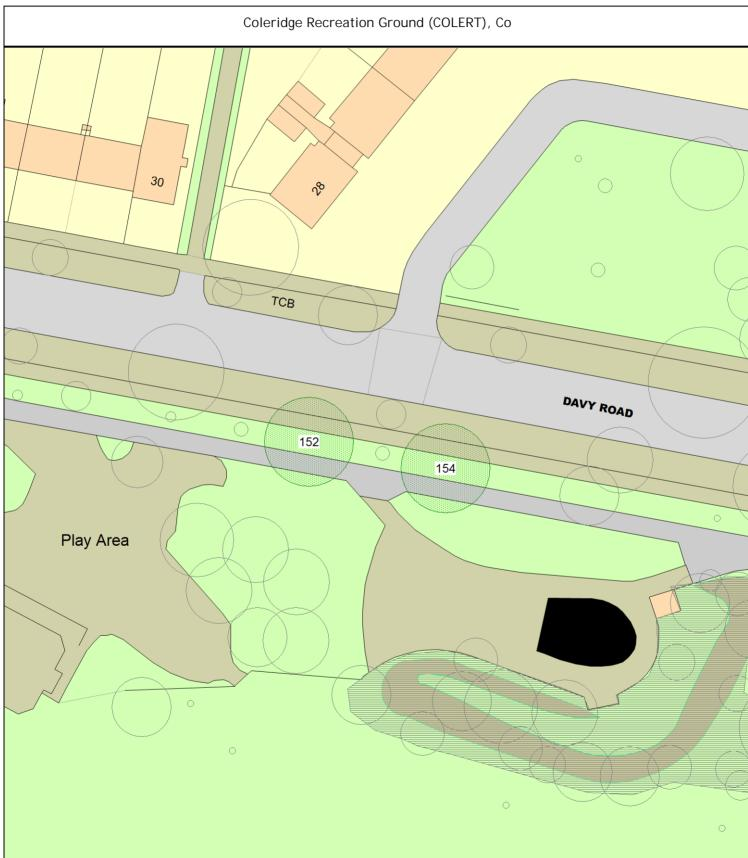






This map is reproduced from Ordnance Survey material with the permission of Her Majesty's Stationery Office (c) Crown copyright. Unauthorised reproduction infringes Crown copyright and may lead to prosecution or civil proceedings." Cambridge City Council (Licence No. 100019730) 2006.





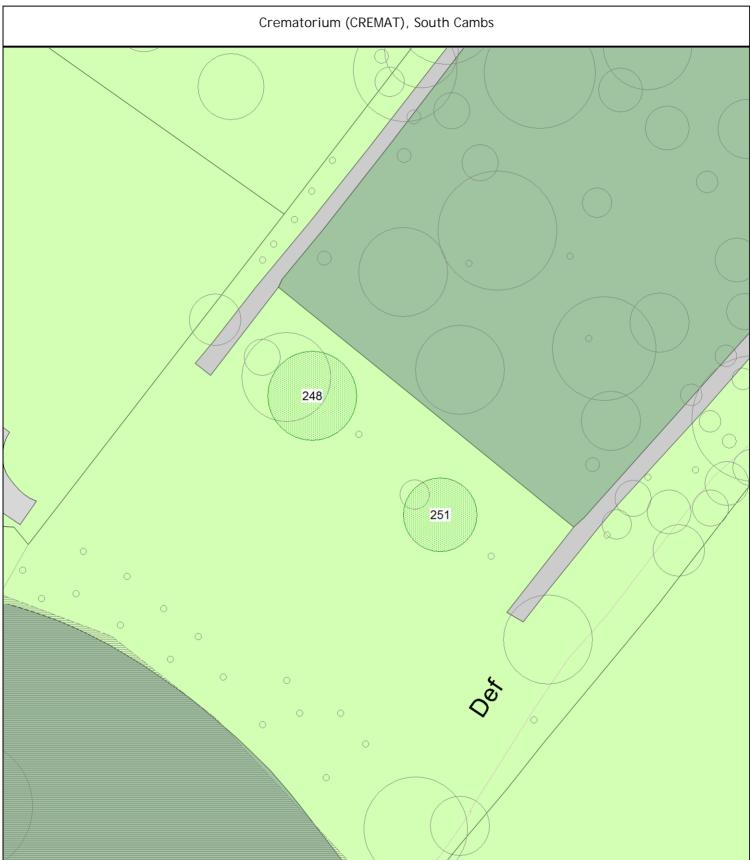
This map is reproduced from Ordnance Survey material with the permission of Her Majesty's Stationery Office (c) Crown copyright. Unauthorised reproduction infringes Crown copyright and may lead to prosecution or civil proceedings." Cambridge City Council (Licence No. 100019730) 2006.





This map is reproduced from Ordnance Survey material with the permission of Her Majesty's Stationery Office (c) Crown copyright. Unauthorised reproduction infringes Crown copyright and may lead to prosecution or civil proceedings." Cambridge City Council (Licence No. 100019730) 2006.





This map is reproduced from Ordnance Survey material with the permission of Her Majesty's Stationery Office (c) Crown copyright. Unauthorised reproduction infringes Crown copyright and may lead to prosecution or civil proceedings." Cambridge City Council (Licence No. 100019730) 2006.

CAMBRIDGE CITY COUNCIL



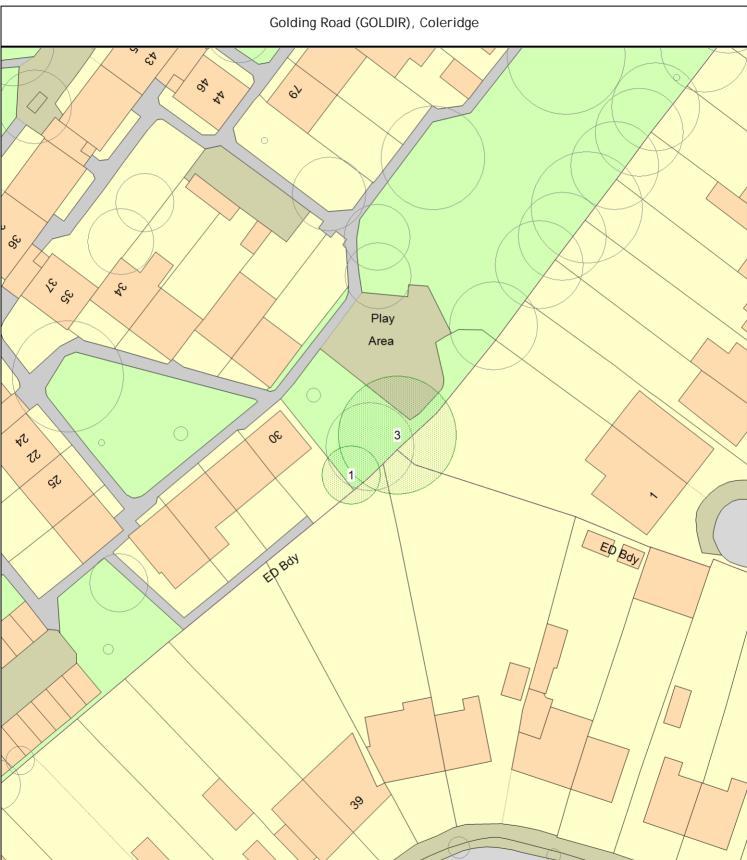
This map is reproduced from Ordnance Survey material with the permission of Her Majesty's Stationery Office (c) Crown copyright. Unauthorised reproduction infringes Crown copyright and may lead to prosecution or civil proceedings." Cambridge City Council (Licence No. 100019730) 2006.





This map is reproduced from Ordnance Survey material with the permission of Her Majesty's Stationery Office (c) Crown copyright. Unauthorised reproduction infringes Crown copyright and may lead to prosecution or civil proceedings." Cambridge City Council (Licence No. 100019730) 2006.





This map is reproduced from Ordnance Survey material with the permission of Her Majesty's Stationery Office (c) Crown copyright. Unauthorised reproduction infringes Crown copyright and may lead to prosecution or civil proceedings." Cambridge City Council (Licence No. 100019730) 2006.





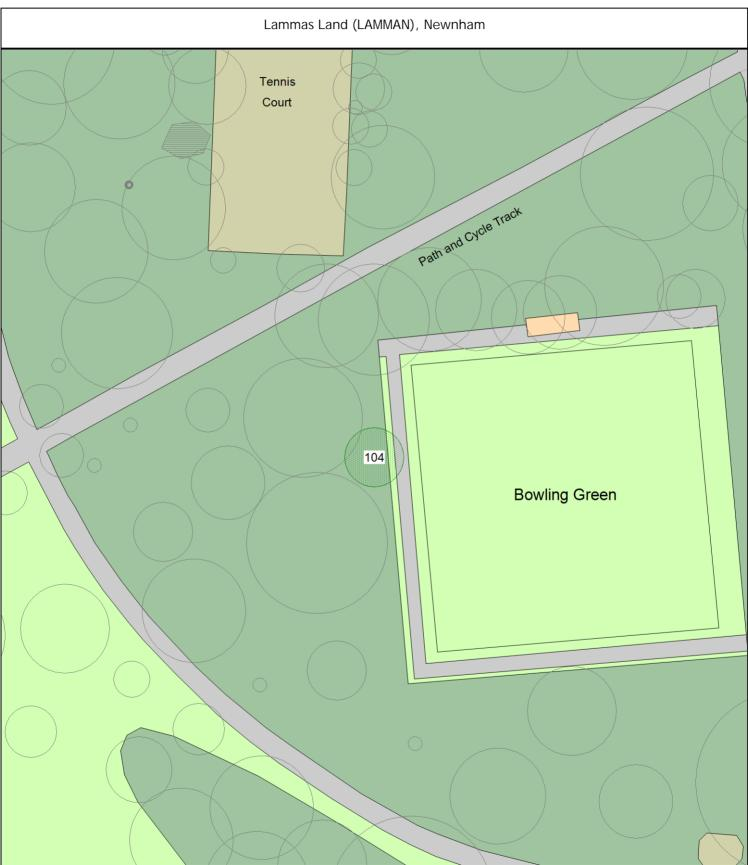
This map is reproduced from Ordnance Survey material with the permission of Her Majesty's Stationery Office (c) Crown copyright. Unauthorised reproduction infringes Crown copyright and may lead to prosecution or civil proceedings." Cambridge City Council (Licence No. 100019730) 2006.





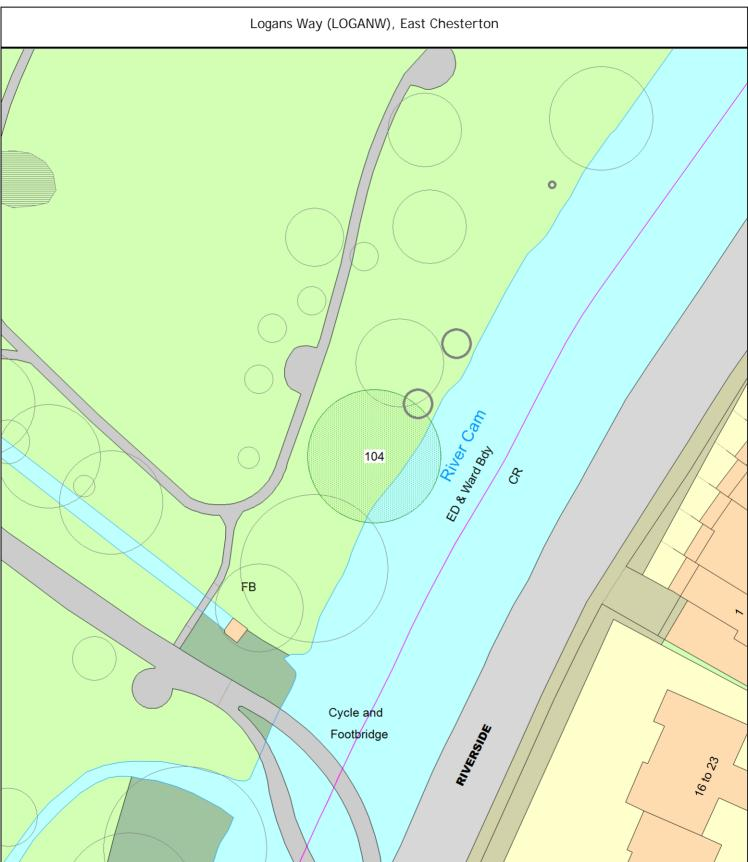
This map is reproduced from Ordnance Survey material with the permission of Her Majesty's Stationery Office (c) Crown copyright. Unauthorised reproduction infringes Crown copyright and may lead to prosecution or civil proceedings." Cambridge City Council (Licence No. 100019730) 2006.

ARBORICULTURAL WORKS ORDER



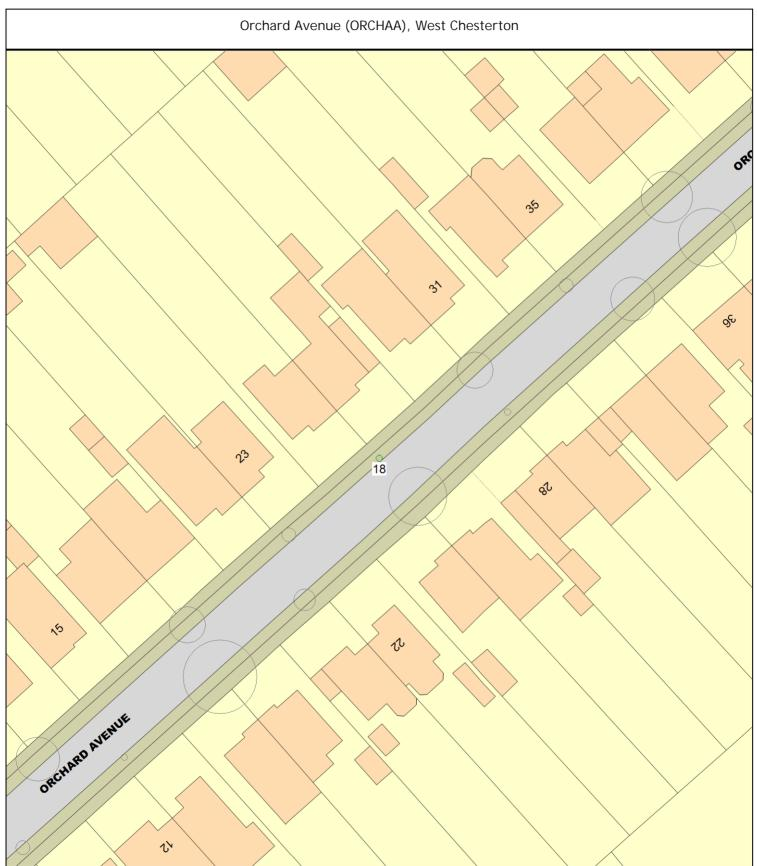
This map is reproduced from Ordnance Survey material with the permission of Her Majesty's Stationery Office (c) Crown copyright. Unauthorised reproduction infringes Crown copyright and may lead to prosecution or civil proceedings." Cambridge City Council (Licence No. 100019730) 2006.





This map is reproduced from Ordnance Survey material with the permission of Her Majesty's Stationery Office (c) Crown copyright. Unauthorised reproduction infringes Crown copyright and may lead to prosecution or civil proceedings." Cambridge City Council (Licence No. 100019730) 2006.

CAMBRIDGE CITY COUNCIL



This map is reproduced from Ordnance Survey material with the permission of Her Majesty's Stationery Office (c) Crown copyright. Unauthorised reproduction infringes Crown copyright and may lead to prosecution or civil proceedings." Cambridge City Council (Licence No. 100019730) 2006.





This map is reproduced from Ordnance Survey material with the permission of Her Majesty's Stationery Office (c) Crown copyright. Unauthorised reproduction infringes Crown copyright and may lead to prosecution or civil proceedings." Cambridge City Council (Licence No. 100019730) 2006.

CAMBRIDGE CITY COUNCIL



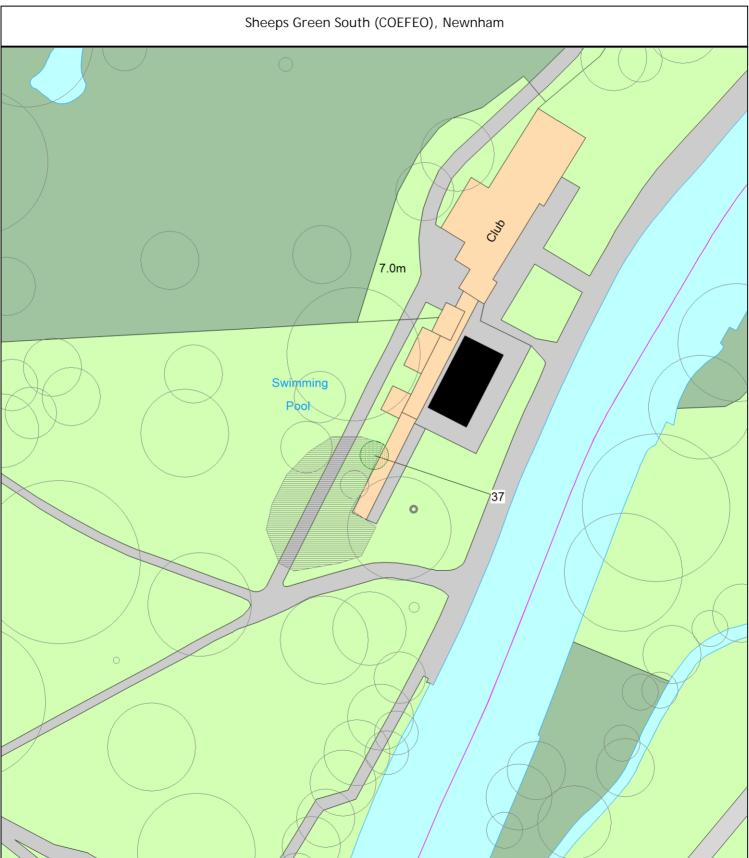
This map is reproduced from Ordnance Survey material with the permission of Her Majesty's Stationery Office (c) Crown copyright. Unauthorised reproduction infringes Crown copyright and may lead to prosecution or civil proceedings." Cambridge City Council (Licence No. 100019730) 2006.





This map is reproduced from Ordnance Survey material with the permission of Her Majesty's Stationery Office (c) Crown copyright. Unauthorised reproduction infringes Crown copyright and may lead to prosecution or civil proceedings." Cambridge City Council (Licence No. 100019730) 2006.





This map is reproduced from Ordnance Survey material with the permission of Her Majesty's Stationery Office (c) Crown copyright. Unauthorised reproduction infringes Crown copyright and may lead to prosecution or civil proceedings." Cambridge City Council (Licence No. 100019730) 2006.





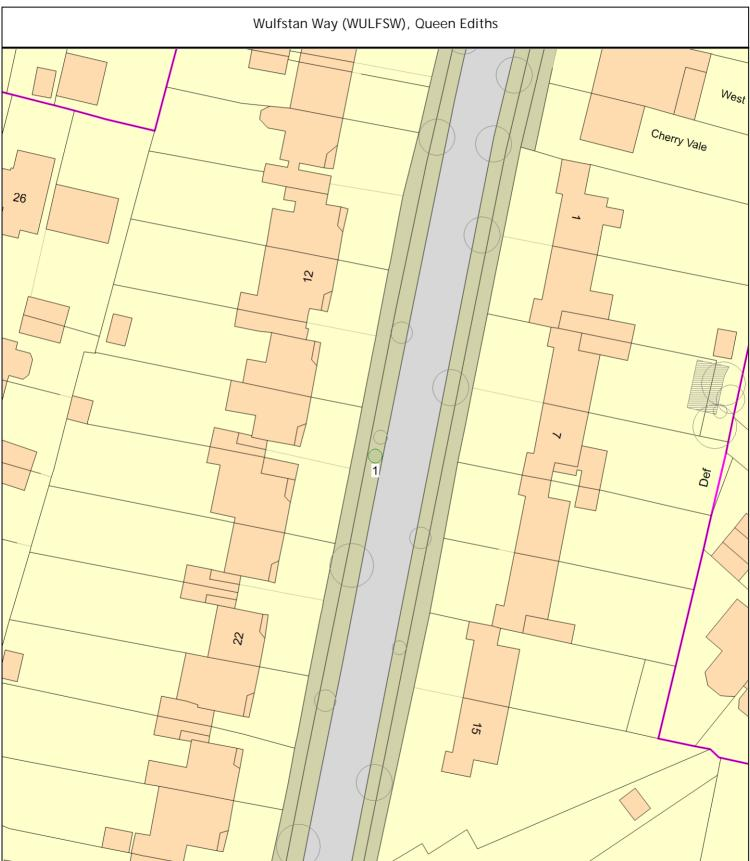
This map is reproduced from Ordnance Survey material with the permission of Her Majesty's Stationery Office (c) Crown copyright. Unauthorised reproduction infringes Crown copyright and may lead to prosecution or civil proceedings." Cambridge City Council (Licence No. 100019730) 2006.





This map is reproduced from Ordnance Survey material with the permission of Her Majesty's Stationery Office (c) Crown copyright. Unauthorised reproduction infringes Crown copyright and may lead to prosecution or civil proceedings." Cambridge City Council (Licence No. 100019730) 2006.





This map is reproduced from Ordnance Survey material with the permission of Her Majesty's Stationery Office (c) Crown copyright. Unauthorised reproduction infringes Crown copyright and may lead to prosecution or civil proceedings." Cambridge City Council (Licence No. 100019730) 2006.