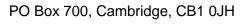


PLANNED TREE MAINTENANCE

Tree Works Notification			Created	l By:		
Public Scrutiny			Date:			
Tree Works reference number and schedule title						
Wards included v	within nla	anned works:				
Abbey		East Chestertor	า 📗		en Ediths	
Arbury		Kings Hedges		Romsey		
Castle		Market		Trumpington		
Cherry Hinton		Newnham		West Chesterton		
Coleridge		Petersfield				
Within following Council service areas: Highways Housing Parks						
Size of schedule – based on number of trees included witihin:						
Small		Medium		Large		
(< 10 trees)		(11 - 50 trees)			O trees)	
Brief description of the works						



www.cambridge.gov.uk • Switchboard: 01223 457000



Tree Works Notification

For tree works submitted under a 'Tree Works Notification' I refer you to Policy GM3 of the Cambridge City Council Citywide Tree Strategy 2016-2026 Part 2:

"All planned tree works will be published on the Council website and through site notices for the community to access at least 20 working days before implementation. The council sees this as an important tool for communicating to the local community about tree work planned for their area and the reasons why the works are necessary." https://www.cambridge.gov.uk/tree-strategy

The notification period will run for 20 days from the date of publication of the schedule.

The majority of the works contained within these schedules consists of minor pruning to address health and safety issues, or more significant works to remove trees that are obviously dead, dying or diseased, or replacement planting for trees that have been removed.

A brief outline of the planned works can be found in the table shown above however; full details of the planned works can be found within the attached schedules and maps.

Please note: where trees are due to be felled, these are marked on site with green tape.

Public Scrutiny

For tree works submitted for 'Public Scrutiny' A brief outline of the planned works which we wish to be publicly scrutinised can be found within the attached schedules and maps which will be available for ten working days following the date of publication.

The planned works could involve either removing healthy trees over 75mm in diameter as measured at 1.5m above ground level and/or any tree work or batch of works that will have a significant impact on the landscape character of an area as assessed by an arboricultural officer. This will include crown reductions of over 30% in branch length on trees that have not previously been reduced.

The table above provides details of the works which are open for public scrutiny, please note that some tree works schedules may contain other works in other service areas than those open to this level of scrutiny. The following details only relate to the significant works considered for scrutiny. Please note: where trees are

due to be felled, these are clearly marked on site with green tape.

I refer you to Policy GM5 of the Cambridge City Council <u>Citywide Tree Strategy</u> 2016-2026 Part 2:

"When considering tree works on City Council land, the Council will invite resident and stakeholder comment regarding the following kinds of work:

- a) Any tree work which will have a significant impact on the character of an area.
- b) Felling healthy trees of over 75mm diameter"

If you wish to make a comment about any of the works proposed, please submit them via this link: <u>Comment on a tree work schedule</u>. All unresolved objections to tree work subject to public scrutiny will be determined by the relevant Executive Councillor.



Cambridge CC

ARBORICULTURAL WORKS ORDER

Sheet: 1 of 7 Works Order

Item Ref: 02186

Location:

LWO Feb - March 24

Order no/ref:

Contract/Client Ref:

Item created: 02 April 2024

Priority of works: Start on/after: Complete by:

Site type:

Tree/Item code Species/Work required Rate Quantity Cost

Cavendish Avenue (CAVENA), Queen Ediths

SgI/22 (321808) Beech (Fastigiate) (Fagus sylvatica 'Dawyck') o/s 34 (///cook.herds.decide)

RFR Rem - tree for replant 1 tree 0.00

Emperor Court (EMPERC), Kings Hedges

Sgl/9 (224640) Scholar's Tree (Common) (Styphnolobium japonica) o/s 17-20

(///sample.carry.feared)

CRC C/R - to clear - lift off roof of no 17. to create a 9ft gap between 1 tree 0.00

tree branches and roof. It may be necessary to remove branches

into mainstem. Complaints of squirrel ingress.

RDW Rem - deadwood 1 tree 0.00

Kelsey Crescent (KELSED), Cherry Hinton

Grp/1 (147425) Prunus (Wild Cherry) (Prunus avium) (///love.press.themes)

COP Coppice (x 10 tree) coppice 10 marked stems and multi stemmed 10 trees 0.00

self set trees.

Teversham Drift (TEVERE), Cherry Hinton

Sgl/7 (152136) Prunus (Unspecified) (Prunus species) grass o/s 142 (///intend.dawn.grain)

RFR Rem - tree for replant 1 tree 0.00

Victoria Park (VICTOP), West Chesterton

Sgl/18 (428068) Hornbeam (Fastigiate) (Carpinus betulus 'Fastigiata') Entrance/Victoria rd

(///complains.caller.cracks)

CLT C/L - to 3.5 - 4m 1 tree 0.00 CRW C/R - to clear BT wire by 0.5m prune to clear telegraph pole 1 tree 0.00



Cambridge CC

ARBORICULTURAL WORKS ORDER

Sheet: 2 of 7 Works Order

Item Ref: 02186

Expenditure code analysis:-

Expenditure code not specified

Schedule item analysis :-

CLT C/L - to 1 tree @ 0.00 COP Coppice 10 trees @ 0.00 CRC C/R - to clear 1 tree @ 0.00 CRW C/R - to clear BT wire by 0.5m 1 tree @ 0.00 **RDW** Rem - deadwood 1 tree @ 0.00 **RFR** Rem - tree for replant 2 trees @ 0.00

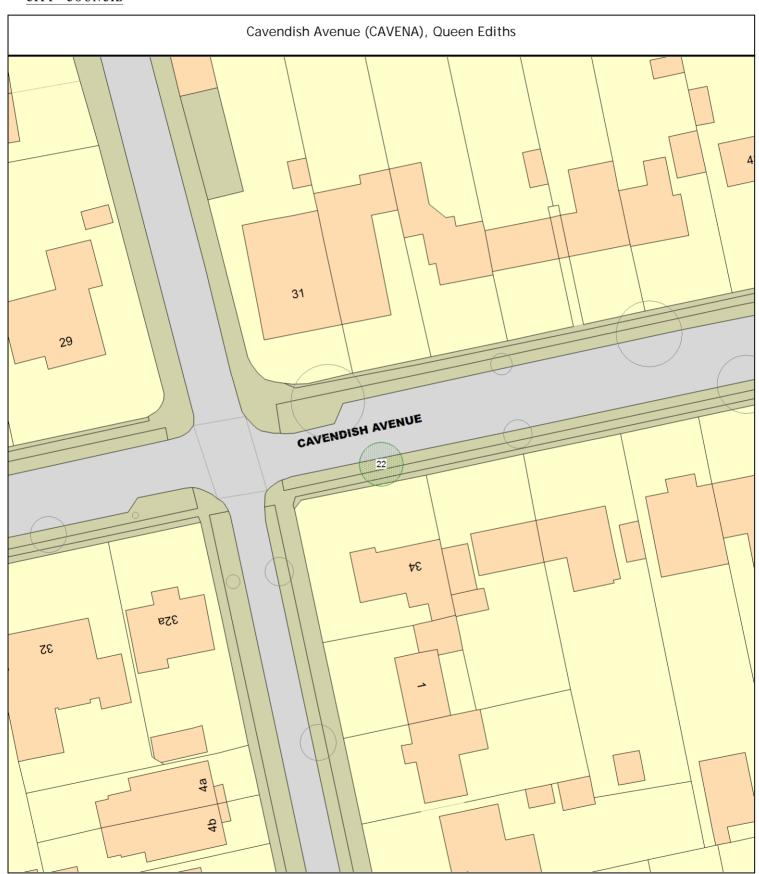
Contractor: Total cost: 0.00

Issued by:

Kenny McGregeor



Sheet: 3 of 7



This map is reproduced from Ordnance Survey material with the permission of Her Majesty's Stationery Office (c) Crown copyright.
Unauthorised reproduction infringes Crown copyright and may lead to prosecution or civil proceedings." Cambridge City Council (Licence No. 100019730) 2006.



Sheet: 4 of 7



This map is reproduced from Ordnance Survey material with the permission of Her Majesty's Stationery Office (c) Crown copyright.

Unauthorised reproduction infringes Crown copyright and may lead to prosecution or civil proceedings." Cambridge City Council (Licence No. 100019730) 2006.



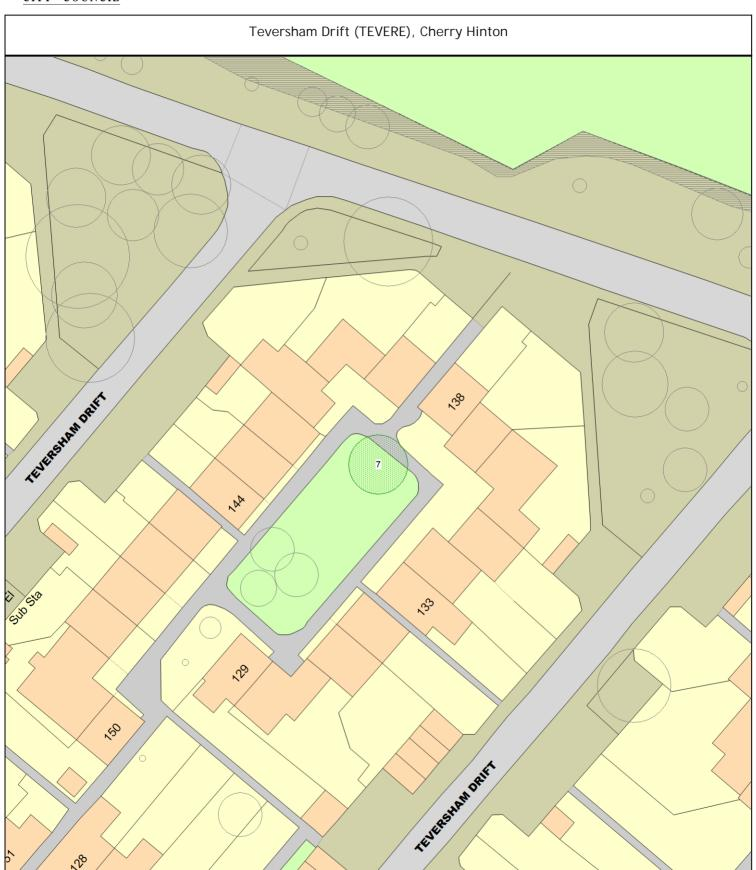
Sheet: 5 of 7



This map is reproduced from Ordnance Survey material with the permission of Her Majesty's Stationery Office (c) Crown copyright.
Unauthorised reproduction infringes Crown copyright and may lead to prosecution or civil proceedings." Cambridge City Council (Licence No. 100019730) 2006.



Sheet: 6 of 7



This map is reproduced from Ordnance Survey material with the permission of Her Majesty's Stationery Office (c) Crown copyright.
Unauthorised reproduction infringes Crown copyright and may lead to prosecution or civil proceedings." Cambridge City Council (Licence No. 100019730) 2006.



Sheet: 7 of 7



This map is reproduced from Ordnance Survey material with the permission of Her Majesty's Stationery Office (c) Crown copyright.
Unauthorised reproduction infringes Crown copyright and may lead to prosecution or civil proceedings." Cambridge City Council (Licence No. 100019730) 2006.