

PLANNED TREE MAINTENANCE

Tree Works Notification	С	created By:				
Public Scrutiny	D	Pate:				
Tree Works reference nu	Tree Works reference number and schedule title					
Wards included within p	anned works:					
Abbey	East Chesterton	Queen Ediths				
Arbury	Kings Hedges	Romsey				
Castle	Market	Trumpington				
Cherry Hinton	Newnham	West Chesterton				
Coleridge	Petersfield					
Within following Council Highways	Housing	Parks				
Size of schedule – based	on number of tree	s included witihin:				
Small	Medium	Large $(> 50 \text{ trees})$				
(< 10 trees) (11 - 50 trees) (> 50 trees) Brief description of the works						

PO Box 700, Cambridge, CB1 0JH

www.cambridge.gov.uk • Switchboard: 01223 457000



Tree Works Notification

For tree works submitted under a 'Tree Works Notification' I refer you to Policy GM3 of the Cambridge City Council Citywide Tree Strategy 2016-2026 Part 2:

"All planned tree works will be published on the Council website and through site notices for the community to access at least 20 working days before implementation. The council sees this as an important tool for communicating to the local community about tree work planned for their area and the reasons why the works are necessary." https://www.cambridge.gov.uk/tree-strategy

The notification period will run for 20 days from the date of publication of the schedule.

The majority of the works contained within these schedules consists of minor pruning to address health and safety issues, or more significant works to remove trees that are obviously dead, dying or diseased, or replacement planting for trees that have been removed.

A brief outline of the planned works can be found in the table shown above however; full details of the planned works can be found within the attached schedules and maps.

Please note: where trees are due to be felled, these are marked on site with green tape.

Public Scrutiny

For tree works submitted for 'Public Scrutiny' A brief outline of the planned works which we wish to be publicly scrutinised can be found within the attached schedules and maps which will be available for ten working days following the date of publication.

The planned works could involve either removing healthy trees over 75mm in diameter as measured at 1.5m above ground level and/or any tree work or batch of works that will have a significant impact on the landscape character of an area as assessed by an arboricultural officer. This will include crown reductions of over 30% in branch length on trees that have not previously been reduced.

The table above provides details of the works which are open for public scrutiny, please note that some tree works schedules may contain other works in other service areas than those open to this level of scrutiny. The following details only relate to the significant works considered for scrutiny. Please note: where trees are

due to be felled, these are clearly marked on site with green tape.

I refer you to Policy GM5 of the Cambridge City Council <u>Citywide Tree Strategy</u> <u>2016-2026 Part 2</u>:

"When considering tree works on City Council land, the Council will invite resident and stakeholder comment regarding the following kinds of work:

- a) Any tree work which will have a significant impact on the character of an area.
- b) Felling healthy trees of over 75mm diameter"

If you wish to make a comment about any of the works proposed, please submit them via this link: <u>Comment on a tree work schedule</u>. All unresolved objections to tree work subject to public scrutiny will be determined by the relevant Executive Councillor.

ARBORICULTURAL WORKS ORDER

CAMBRIDGE CITY COUNCIL

Works Order

Item Ref: 02372

enn cooncil				
Location:		Order no/ref:		
TMP East Chesterto	n	Contract/Client Ref: Item created: 03	April 2025	
			April 2025	
		Priority of works: Start on/after:		
Site type:		Complete by:		
Tree/Item code	Species/Work required	Rate	Quantity	Cost
Cam Causeway (CAM(CAU), East Chesterton			
SgI/28 (040284)	Lime (Small Leaved) (Tilia cordata)	shrubbery opp Laxton Way		
CLY Crown	(///dined.gentle.souk) lift by - remove lowest two limbs on r	oadside	1 tree	
Sgl/31 (040294)	Prunus (Purple-leaf Plum) (Prunus c (///dime.tribe.boot)	cerasifera 'Pissardii') opp The Grove	9	
\$WR Recom	mended Works - see Comments - prun	e back from lamp	1 tree	
SgI/36 (040308) CLY Crown	Lime (Small Leaved) (Tilia cordata) lift by - remove lowest limb on roadsi		figure) 1 tree	
	5			
-	Lime (Unspecified) (Tilia species) a o - Remove lowest limb over road, int		ving) 1 tree	0.00
			T tree	0.00
Chesterfield Road (Cl	HESTR), East Chesterton			
Sgl/16 (041020)	Sorbus (Japanese Rowan) (Sorbus co	ommixta) o/s 31/33		
DED Dom	(///congratulations.master.brain)		1 trop	0.00
RST Rem - s	tree for replant stump		1 tree 1 tree	0.00
SgI/20 (041028) RFR Rem - 1	Sorbus (Japanese Rowan) (Sorbus co tree for replant	ommixta) o/s 39/41 (///fetch.tak	er.budget) 1 tree	0.00
	'			
Dundee Close (DUND	EC), East Chesterton			
Sgl/24 (041889)	False Acacia (Common) (Robinia ps	eudoacacia) along building wall		
c	(///bride.issued.power)		1 4	0.00
KKK Kem - 1	tree and kill root		1 tree	0.00
Sgl/25 (041890)	Ash (Common) (Fraxinus excelsior)	along wall (///complains.churn.te	end)	

Sgl/25 (041890)Ash (Common) (Fraxinus excelsior) along wall (///complains.churn.tend)RKRRem - tree and kill root1 tree0.00



ARBORICULTURAL WORKS ORDER

Sheet: 2 of 22

Works Order

Tree/Item code	Species/Work required	Rate Quantity	Cost
Eastfield (EASTFI), I	East Chesterton		
SgI/7 (042020)	Birch (Silver) (Betula pendula) o/s 37 (///single.start.terms)		
CL4 Crowi		1 tree	
Sgl/19 (042164)	Pear (Callery Cv.) (Pyrus calleryana 'Chanticleer') Eastfield oppo (///skirt.bike.guess)	osite 3	
RPC Rem RSK REM -	epicormics stake	1 tree 1 tree	0.00 0.00
SgI/20 (042068)	Pear (Callery Cv.) (Pyrus calleryana 'Chanticleer') o/s 47 (///lin	mp.spin.fleet)	
RPC Rem RSK REM -	epicormics stake	1 tree 1 tree	0.00 0.00
SgI/22 (042144)	Pear (Unspecified) (Pyrus species) Eastfield near outside 9. (///cattle.race.lines)		
	epicormics	1 tree	0.00
RSK REM -	stake	1 tree	0.00
Sgl/2 (042404)	INBR), East Chesterton Sorbus (Whitebeam Cv.) (Sorbus aria 'Lutescens') o/s 41/43 (///r tree for replant	move.stone.blur) 1 tree	0.00
SgI/6 (042420)	Sorbus (Swedish Whitebeam) (Sorbus x intermedia) o/s 32/34		
\$WR Recor roads	(///axed.refers.proven) nmended Works - see Comments - Remove dead branch, over ide	1 tree	
- rem	ove dying branch in centre, growing towards road side		
⁻ allowfield (FALLO ⁾	N), East Chesterton		
	Prunus (Unspecified) (Prunus species) o/s 14/15 (///credit.ema	ail.images) 1 tree	0.00
SgI/23 (043884) RFR Rem ·	tree for replant	1 1 00	0.00
RFR Rem	EENE), East Chesterton		0.00
RFR Rem			0.00



ARBORICULTURAL WORKS ORDER

Sheet: 3 of 22

Works Order

Tree/Item code	Species/Work required	Rate	Quantity	Cost
High Street, East Ch	esterton (HIGHSW), East Chesterton			
SgI/2 (045452) RPC Rem -	Lime (Unspecified) (Tilia species) o/s 88 (///pages.clocks.ho epicormics	oked)	1 tree	0.00
SgI/10 (045484) RPC Rem -	Lime (Unspecified) (Tilia species) o/s 175 (///jungle.frost.sepicormics	supply)	1 tree	0.00
	Apple (Pillar Crab) (Malus tschonoskii) o/s 230 (///saves.ma tree for replant stump	aps.unfair) 1 tree 1 tree	0.00 0.00
Izaak Walton Way (I	ZAAKW), East Chesterton			
	Sorbus (Whitebeam) (Sorbus aria) adj 22 (///slurs.wage.vouc nmended Works - see Comments - remove dead limb on n side of tree	ch)	1 tree	
Kendal Way (KENDA	W), East Chesterton			
	Prunus (Bird Cherry) (Prunus padus) o/s 68 (///slick.tools.vir tree for replant stump - leave ground flat and ready for replanting	ne)	1 tree 1 tree	0.00 0.00
SgI/37 (046356) RST Rem -	Birch (Silver) (Betula pendula) o/s 148 (///clubs.divisions.h stump	iorses)	1 tree	0.00
SgI/40 (046432) RDW Rem -	Birch (Silver) (Betula pendula) o/s 147 (///switch.toned.ton	wer)	1 tree	0.00
Laxton Way (LAXTO	W), East Chesterton			
	Maple (Field) (Acer campestre) (///gears.spark.flip) to - 4-5m over pavement to clear building by - prune back from house side by 1-2m		1 tree 1 tree	0.00 0.00



ARBORICULTURAL WORKS ORDER

Sheet: 4 of 22

Works Order

Tree/Item code	Species/Work required	Rate	Quantity	Cost
Loomworth Association	ONCW(A) Fast Chastertan			
Longworth Avenue (LONGWA), East Chesterton			
SgI/2 (980440)	Lime (Small Leaved Cv.) (Tilia cordata 'Streetwise') see map (///crass.enable.trash)			
FP Forma	tive prune - remove limb growing inbetween main fork		1 tree	
Sgl/5 (980452)	Lime (Small Leaved Cv.) (Tilia cordata 'Streetwise') see map (///shakes.oval.twigs)			
FP Forma	tive prune - remove two lowest limbs.		1 tree	
- prune	e back higher side branches from roadside			
SgI/7 (980408)	Lime (Small Leaved Cv.) (Tilia cordata 'Streetwise') see map (///arch.noted.labels)			
FP Forma	tive prune - Remove side branch growing towards road		1 tree	
- remo	ve lowest branch			
Sgl/8 (980412)	Lime (Small Leaved Cv.) (Tilia cordata 'Streetwise') see map (///after.define.cost)			
FP Forma	tive prune - remove poorly attached leader		1 tree	
Sgl/10 (980424)	Lime (Small Leaved Cv.) (Tilia cordata 'Streetwise') see map (///boss.influencing.flag)			
FP Forma roadsid	tive prune - remove the two low limbs growing over		1 tree	
- remo	ve branch growing out of centre fork toward road.			
Maitland Avenue (MA	NTLA), East Chesterton			
Sgl/3 (047212)	Apple (Crab Cv.) (Malus x moerlandsii 'Profusion') o/s 7 (///trad	ce.sits s	scans)	
	tree for replant		1 tree	0.00
RST Rem -	stump		1 tree	0.00
Sgl/32 (047288)	Prunus (Wild Cherry) (Prunus avium) o/s 39 (///spared.native	ly.race)		
BRANC Reduce cavity.	e specified branch by - reduce lowest branch by 3-4m due to		1 tree	



Sheet: 5 of 22

ARBORICULTURAL WORKS ORDER

Works Order

Item Ref: 02372

Tree/Item code Species/	Work required	Rate	Quantity	Cost
St Andrews Road (STANDS), Ea	ast Chesterton			
	arge Leaf) (Tilia platyphyllos) o/s 37 (///fills.l ormics up to the pollard head	oudly.dangerous	sly) 1 tree	
c	arge Leaf) (Tilia platyphyllos) o/s 29 (///deep Vorks - see Comments - remove growth hitting	ly.battle.keys)	1 tree	
	ormics up to the pollard head		1 tree	
	arge Leaf) (Tilia platyphyllos) o/s 15 (///caller ormics up to the pollard head	r.native.goes)	1 tree	
	arge Leaf) (Tilia platyphyllos) o/s 3/5 (///met Vorks - see Comments - prune off epi hitting fro		er) 1 tree	
5	ormics up to the pollard head		1 tree	
	arge Leaf) (Tilia platyphyllos) o/s 1 (///traded ormics up to the pollard head	l.bend.chose)	1 tree	
Stirling Close (STIRLC), East C	hesterton			
	Crab Cv.) (Malus x moerlandsii 'Profusion') o/s 4	(///gets.thank	-	
RFR Rem - tree for re RST Rem - stump	eplant		1 tree 1 tree	0.00 0.00
Sgl/5 (050208) Apple (0	Crab Cv.) (Malus x moerlandsii 'Profusion') o/s 8	(///gifts.zest.	period)	
RFR Rem - tree for re RST Rem - stump			1 tree 1 tree	0.00 0.00
Water Street (WATERS), East	Chesterton			
Sal (17 (050640) Alder (Cut Looved) (Alous glutinosa 'Imporialis'). Oppor	site DT polo po ()	

 Sgl/17 (050640)
 Alder (Cut Leaved) (Alnus glutinosa 'Imperialis') Opposite BT pole no.2 (//under.holds.snacks)

 CLT
 C/L - to - 2m

 1
 tree



Sheet: 6 of 22

ARBORICULTURAL WORKS ORDER

Works Order

Expenditure	code analysis :-	
	Expenditure code not specified	
Schedule ite	m analysis :-	
CLT	C/L - to	3 trees @ 0.00
CRB	C/R - to clear building by	1 tree @ 0.00
RDW	Rem - deadwood	1 tree @ 0.00
RFR	Rem - tree for replant	9 trees @ 0.00
RKR	Rem - tree and kill root	2 trees @ 0.00
RPC	Rem - epicormics	5 trees @ 0.00
RSK	REM - stake	4 trees @ 0.00
RST	Rem - stump	7 trees @ 0.00
_	·	

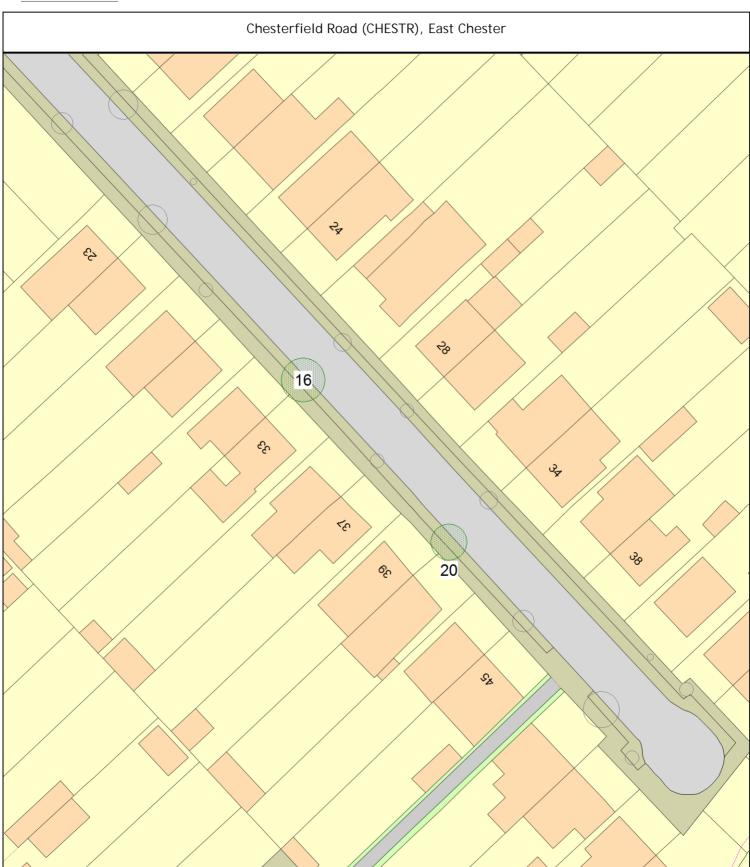
Contractor:	Total cost	: 0.00
	Issued by:	
X		Jake Camilleri





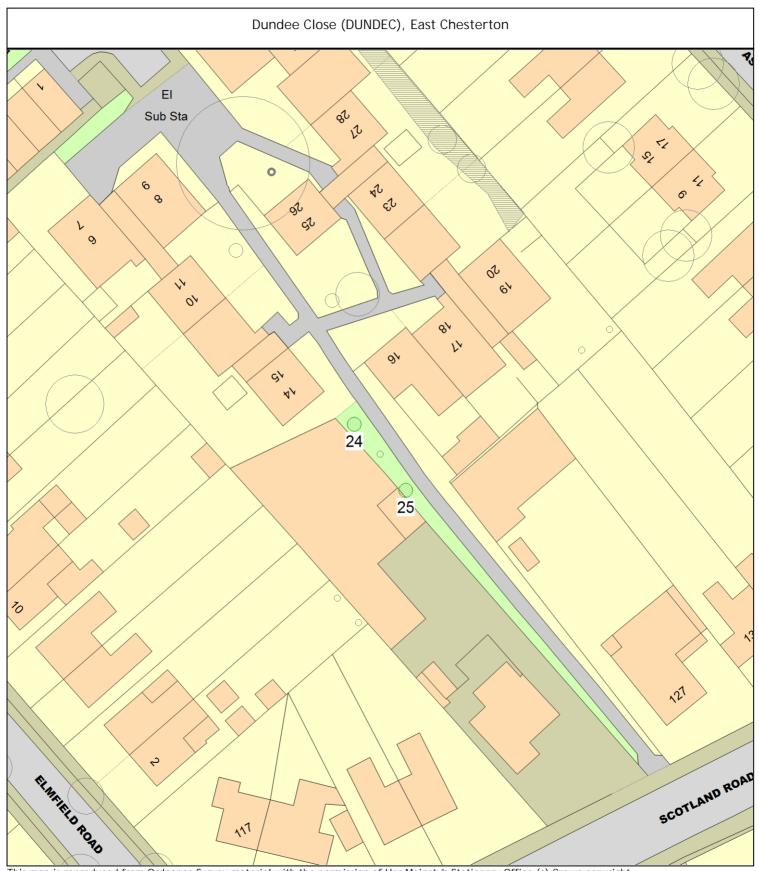
This map is reproduced from Ordnance Survey material with the permission of Her Majesty's Stationery Office (c) Crown copyright. Unauthorised reproduction infringes Crown copyright and may lead to prosecution or civil proceedings." Cambridge City Council (Licence No. 100019730) 2006.





This map is reproduced from Ordnance Survey material with the permission of Her Majesty's Stationery Office (c) Crown copyright. Unauthorised reproduction infringes Crown copyright and may lead to prosecution or civil proceedings." Cambridge City Council (Licence No. 100019730) 2006.

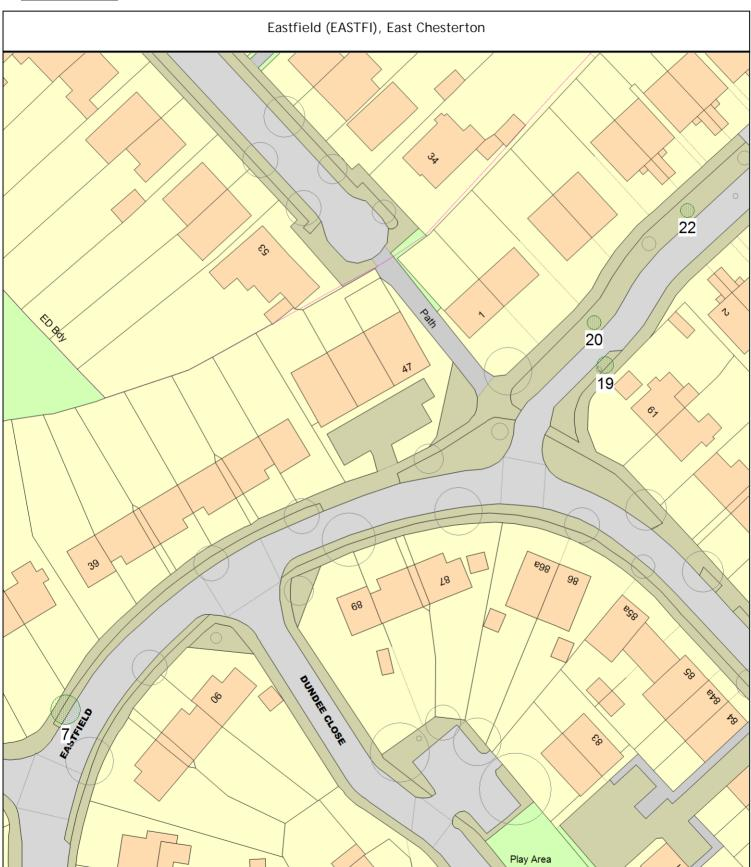
CAMBRIDGE CITY COUNCIL



This map is reproduced from Ordnance Survey material with the permission of Her Majesty's Stationery Office (c) Crown copyright. Unauthorised reproduction infringes Crown copyright and may lead to prosecution or civil proceedings." Cambridge City Council (Licence No. 100019730) 2006.







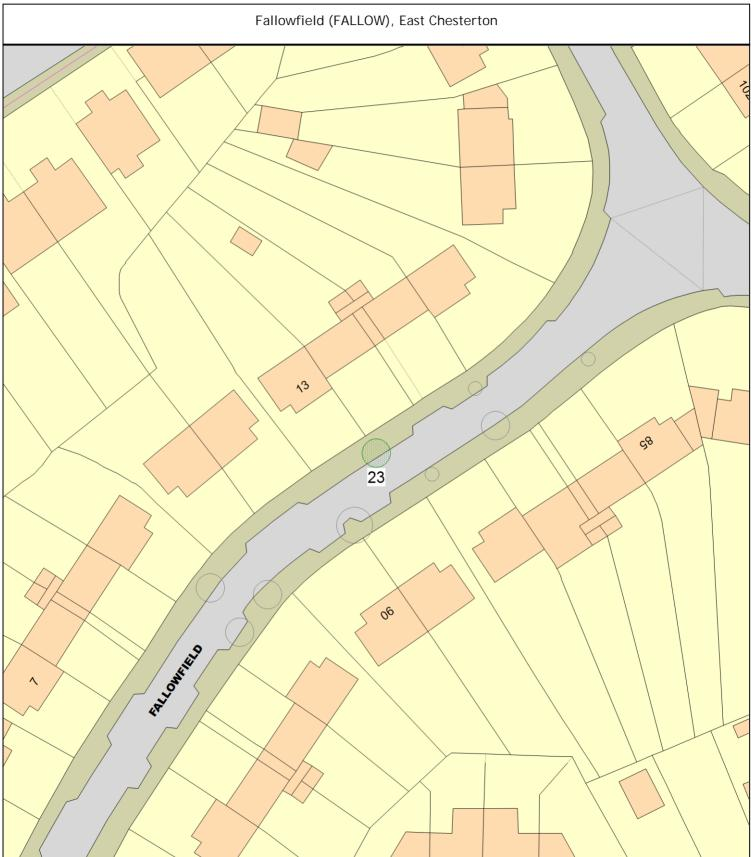
This map is reproduced from Ordnance Survey material with the permission of Her Majesty's Stationery Office (c) Crown copyright. Unauthorised reproduction infringes Crown copyright and may lead to prosecution or civil proceedings." Cambridge City Council (Licence No. 100019730) 2006.





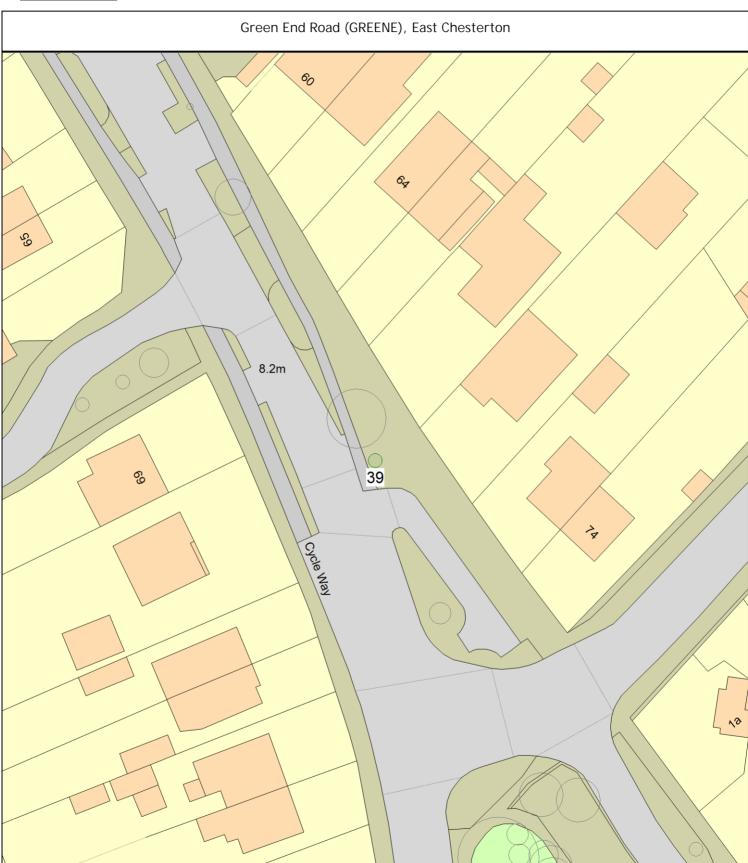
This map is reproduced from Ordnance Survey material with the permission of Her Majesty's Stationery Office (c) Crown copyright. Unauthorised reproduction infringes Crown copyright and may lead to prosecution or civil proceedings." Cambridge City Council (Licence No. 100019730) 2006.





This map is reproduced from Ordnance Survey material with the permission of Her Majesty's Stationery Office (c) Crown copyright. Unauthorised reproduction infringes Crown copyright and may lead to prosecution or civil proceedings." Cambridge City Council (Licence No. 100019730) 2006.





This map is reproduced from Ordnance Survey material with the permission of Her Majesty's Stationery Office (c) Crown copyright. Unauthorised reproduction infringes Crown copyright and may lead to prosecution or civil proceedings." Cambridge City Council (Licence No. 100019730) 2006.







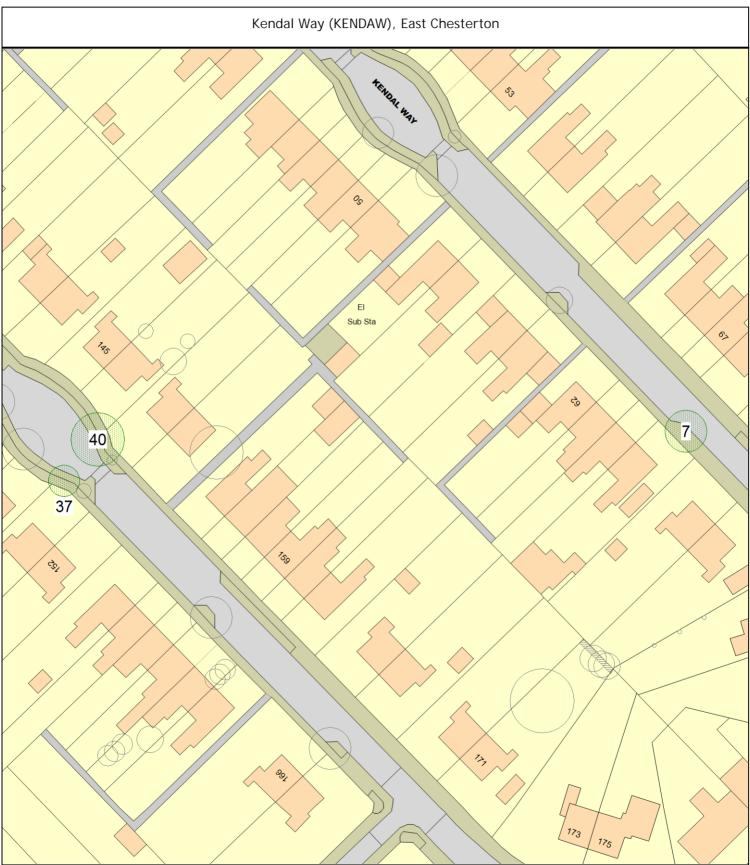
This map is reproduced from Ordnance Survey material with the permission of Her Majesty's Stationery Office (c) Crown copyright. Unauthorised reproduction infringes Crown copyright and may lead to prosecution or civil proceedings." Cambridge City Council (Licence No. 100019730) 2006.





This map is reproduced from Ordnance Survey material with the permission of Her Majesty's Stationery Office (c) Crown copyright. Unauthorised reproduction infringes Crown copyright and may lead to prosecution or civil proceedings." Cambridge City Council (Licence No. 100019730) 2006.





This map is reproduced from Ordnance Survey material with the permission of Her Majesty's Stationery Office (c) Crown copyright. Unauthorised reproduction infringes Crown copyright and may lead to prosecution or civil proceedings." Cambridge City Council (Licence No. 100019730) 2006.

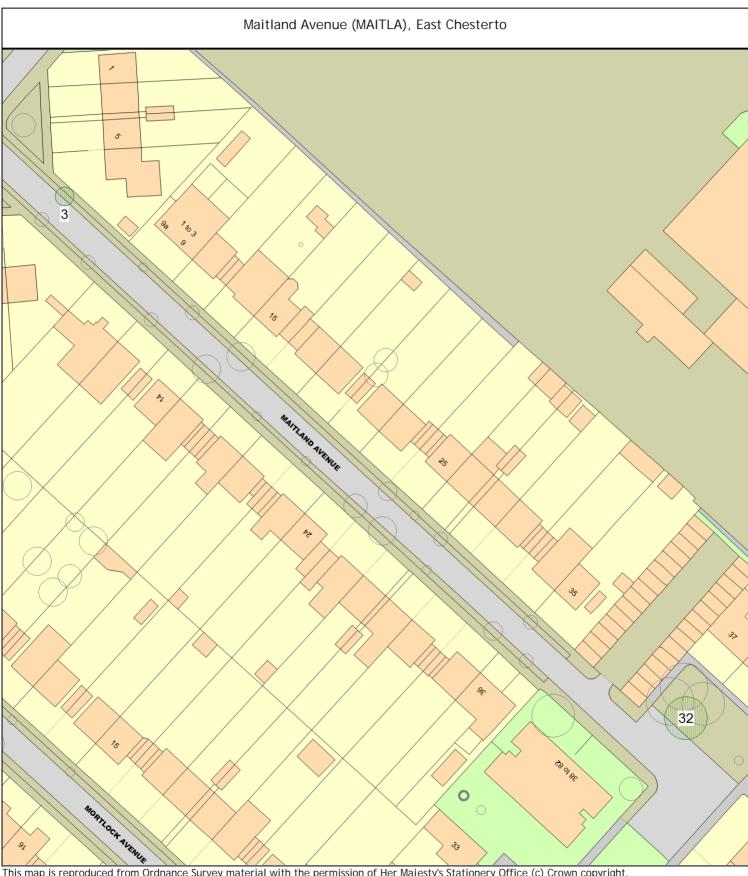


This map is reproduced from Ordnance Survey material with the permission of Her Majesty's Stationery Office (c) Crown copyright. Unauthorised reproduction infringes Crown copyright and may lead to prosecution or civil proceedings." Cambridge City Council (Licence No. 100019730) 2006.





This map is reproduced from Ordnance Survey material with the permission of Her Majesty's Stationery Office (c) Crown copyright. Unauthorised reproduction infringes Crown copyright and may lead to prosecution or civil proceedings." Cambridge City Council (Licence No. 100019730) 2006.



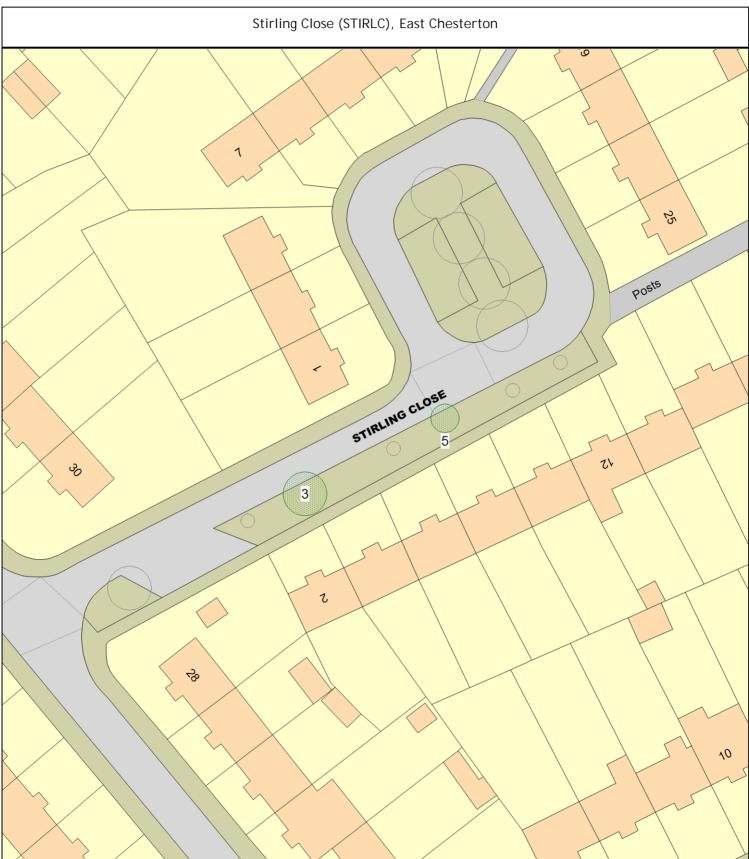
This map is reproduced from Ordnance Survey material with the permission of Her Majesty's Stationery Office (c) Crown copyright. Unauthorised reproduction infringes Crown copyright and may lead to prosecution or civil proceedings." Cambridge City Council (Licence No. 100019730) 2006.





This map is reproduced from Ordnance Survey material with the permission of Her Majesty's Stationery Office (c) Crown copyright. Unauthorised reproduction infringes Crown copyright and may lead to prosecution or civil proceedings." Cambridge City Council (Licence No. 100019730) 2006.





This map is reproduced from Ordnance Survey material with the permission of Her Majesty's Stationery Office (c) Crown copyright. Unauthorised reproduction infringes Crown copyright and may lead to prosecution or civil proceedings." Cambridge City Council (Licence No. 100019730) 2006.





This map is reproduced from Ordnance Survey material with the permission of Her Majesty's Stationery Office (c) Crown copyright. Unauthorised reproduction infringes Crown copyright and may lead to prosecution or civil proceedings." Cambridge City Council (Licence No. 100019730) 2006.