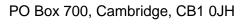


#### PLANNED TREE MAINTENANCE

Tree Works Notif	ication		Created	l By:		
Public Scrutiny			Date:			
Tree Works refer	ence nur	nber and sched	ule title			
Wards included v	within nla	anned works:				
	Within pie					
Abbey		East Chestertor	า		en Ediths	
Arbury		Kings Hedges		Rom		
Castle		Market			pington	
Cherry Hinton		Newnham		West	Chesterton	
Coleridge		Petersfield				
Within following Highways	Council	service areas: Housing		Parks	S	
Size of schedule	- based		ees incl			
Small		Medium		Large		
( < 10 trees)		(11 - 50 trees)			Otrees)	
Brief description	of the w	orks				



www.cambridge.gov.uk • Switchboard: 01223 457000



#### **Tree Works Notification**

For tree works submitted under a 'Tree Works Notification' I refer you to Policy GM3 of the Cambridge City Council Citywide Tree Strategy 2016-2026 Part 2:

"All planned tree works will be published on the Council website and through site notices for the community to access at least 20 working days before implementation. The council sees this as an important tool for communicating to the local community about tree work planned for their area and the reasons why the works are necessary." https://www.cambridge.gov.uk/tree-strategy

The notification period will run for 20 days from the date of publication of the schedule.

The majority of the works contained within these schedules consists of minor pruning to address health and safety issues, or more significant works to remove trees that are obviously dead, dying or diseased, or replacement planting for trees that have been removed.

A brief outline of the planned works can be found in the table shown above however; full details of the planned works can be found within the attached schedules and maps.

Please note: where trees are due to be felled, these are marked on site with green tape.

#### **Public Scrutiny**

For tree works submitted for 'Public Scrutiny' A brief outline of the planned works which we wish to be publicly scrutinised can be found within the attached schedules and maps which will be available for ten working days following the date of publication.

The planned works could involve either removing healthy trees over 75mm in diameter as measured at 1.5m above ground level and/or any tree work or batch of works that will have a significant impact on the landscape character of an area as assessed by an arboricultural officer. This will include crown reductions of over 30% in branch length on trees that have not previously been reduced.

The table above provides details of the works which are open for public scrutiny, please note that some tree works schedules may contain other works in other service areas than those open to this level of scrutiny. The following details only relate to the significant works considered for scrutiny. Please note: where trees are

due to be felled, these are clearly marked on site with green tape.

I refer you to Policy GM5 of the Cambridge City Council <u>Citywide Tree Strategy</u> 2016-2026 Part 2:

"When considering tree works on City Council land, the Council will invite resident and stakeholder comment regarding the following kinds of work:

- a) Any tree work which will have a significant impact on the character of an area.
- b) Felling healthy trees of over 75mm diameter"

If you wish to make a comment about any of the works proposed, please submit them via this link: <u>Comment on a tree work schedule</u>. All unresolved objections to tree work subject to public scrutiny will be determined by the relevant Executive Councillor.



#### Cambridge CC

#### ARBORICULTURAL WORKS ORDER

Sheet: 1 of 31

02371

Cost

Works Order

Item Ref:

Quantity

Location:

TMP Arbury 2025

Order no/ref: Contract/Client Ref:

Item created: 03 April 2025

Rate

Priority of works: Start on/after: Complete by:

Site type:

Tree/Item code

Akeman Street (AKEMAS), Arbury

Sgl/28 (080304) Birch (Silver) (Betula pendula) o/s 97-75 (///nerve.total.agents)

RFR Rem - tree for replant 1 tree 0.00

Alex Wood Road (ALEXWO), Arbury

SgI/20 (080676) Sorbus (Swedish Whitebeam) (Sorbus x intermedia) o/s 56

(///author.ideal.quest)

Species/Work required

BRANC Reduce specified branch by -Reduce large limb infected with 1 tree

innonotus, facing lamp post by 2-3m.

Blackhall Road (BLACKR), Arbury

Sgl/19 (081672) Apple (Pillar Crab) (Malus tschonoskii) s/o 2 Brierley Walk

(///winner.third.toys)

CRR C/R - roadside by - Reduce the two stems growing over roadside 1 tree 0.00

by 2 -3m. Bring in side branches in by 1 - 3m.

Carisbrooke Road (CARISR), Arbury

Sgl/32 (120796) Willow (Crack) (Salix fragilis) (///stress.wipes.logic)

RGL Rem - tree to ground level 1 tree 0.00

Sql/50 (120612) Maple (Field Cv.) (Acer campestre 'Elsrijk') verge opp 38 (///gums.safe.bright)

CLH C/L - over highway to 3.5-4.5m - prune back from highway, 1 tree 0.00

particularly remove vehicle damaged branches

Sgl/80 (120636) Sorbus (Wild Service Tree) (Sorbus torminalis) verge o/s 18-20

(///putty.cook.bench)

CLT C/L - to - remove lowest limb on road side and on pavement side 1 tree 0.00



and building.

#### Cambridge CC

#### ARBORICULTURAL WORKS ORDER

Sheet: 2 of 31 Works Order

Tree/Item code Species/Work required	Rate	Quantity	Cost
Carlton Way (CARLTW), West Chesterton			
SgI/34 (083068) Alder (Italian) (Alnus cordata) o/s 11 (///proof.having.fortuna CL2.5 Crown lift to 2.5m	ate)	1 tree	
Cockerell Road (COCKER), Arbury			
SgI/3 (083632) Alder (Italian) (Alnus cordata) o/s 11 (///mobile.inch.slides) BRANC Reduce specified branch by - reduce limb growing over no 9 by 4-5m		1 tree	
Darwin Drive (DARWID), Arbury			
SgI/23 (083900) Prunus (Unspecified) (Prunus species) o/s 105 (///wakes.show CLT C/L - to - approx 7m over driveway.	/s.panel	s) 1 tree	0.00
- prune away from wires going towards house.			
Ferrars Way (FERRAW), Arbury			
SgI/9 (084824) False Acacia (Common) (Robinia pseudoacacia) o/s 34 (///fame	ed.atom	ns.live)	
RFR Rem - tree for replant		1 tree	0.00
Fortescue Road (FORTER), Arbury			
SgI/29 (085268) Sorbus (Rowan Cv.) (Sorbus aucuparia Cv.) o/s 54-56 (///game RFR Rem - tree for replant	es.cigar	.impact) 1 tree	0.00
SgI/36 (085288) Pear (Ornamental Cv.) (Pyrus communis 'Beech Hill') o/s 70-72			
(///daisy.select.vows)  RFR Rem - tree for replant		1 tree	0.00
RST Rem - stump		1 tree	0.00
Gilbert Close (GILBEC), Arbury			
SgI/19 (085876) Maple (Norway) (Acer platanoides) s/o 36 (///along.give.musi	c)		
CRB C/R - to clear building by - achieve 4-5m clearance between tree		1 tree	0.00



#### Cambridge CC

#### ARBORICULTURAL WORKS ORDER

Sheet: 3 of 31 Works Order

Tree/Item co	ode Species/Work required Rate C	Quantity	Cost
SgI/40 (08588 RFR	34) Amelanchier (Serviceberry) (Amelanchier laevis) o/s 40 (///pirate.storm Rem - tree for replant	ns.void) 1 tree	0.00
Gilbert Road (	GILBER), Arbury		
	Sorbus (Whitebeam) (Sorbus aria) o/s 207/209 (///rapid.lined.firm) Reduce specified branch by - prune around wires to give clearance and prevent excess rubbing.	1 tree	
SgI/49 (08630 RFR	Oo) Sorbus (Whitebeam) (Sorbus aria) o/s 206/208 (///bared.petty.rises) Rem - tree for replant	1 tree	0.00
Hazelwood Clo	se (HAZELC), Arbury		
Grp/1 (08770 RBR	5) *Shrub* (*Shrub*) on corner (///wiser.unity.decreased) Rem - tree by root (x 1 tree) - remove self set walnut and acer.	1 tree	0.00
SgI/62 (08759			
CRT	(///will.dices.toxic) C/R - by - approx 7m	1 tree	0.00
	Maple (Silver) (Acer saccharinum) s/o 9 (///spots.shaped.kinks)  Crown lift to 5m - lift to approx gutter height over buildings and walkways. include removal of large epi on main branches.	1 tree	
	C/R - by - Reduce branches over buildings by 4-5m.	1 tree	0.00
	Maple (Unspecified) (Acer species) in green area (///flips.given.relax) Rem - stump - remove stump and log. leave ground ready for replanting.	1 tree	0.00
Humphreys Ro	ad (HUMPHR), Arbury		
SgI/17 (08825			
	(///perky.monks.gosh) Crown lift to 3m C/R - to clear building by - prune back from building side by 3-4m.	1 tree 1 tree	0.00



#### Cambridge CC

#### ARBORICULTURAL WORKS ORDER

Sheet: 4 of 31 Works Order

Tree/Item code	Species/Work required R	ate	Quantity	Cost
Kingsway (KINGSW),	Arbury			
SgI/11 (095376) RDW Rem -	Birch (Silver) (Betula pendula) see plan (///skill.flips.landed) deadwood		1 tree	0.00
SgI/77 (095212) RDW Rem -	Birch (Silver) (Betula pendula) see plan (///vanish.play.caller) deadwood		1 tree	0.00
Lingholme Close (LIN	IGHC), Arbury			
SgI/1 (123000) RFR Rem -	Sorbus (Rowan) (Sorbus aucuparia) Open space o/s 2 (///unfair.dtree for replant	lishes.	pages) 1 tree	0.00
Mere Way (MEREWA)	, Arbury			
SgI/9 (089676) RFR Rem -	Apple (Flowering Crab) (Malus x purpurea) opp 19 (///likes.rods.tree for replant	tooth)	1 tree	0.00
SgI/10 (089672)  RFR Rem - RST Rem -	Apple (Flowering Crab) (Malus x purpurea) o/s 1 Brackley Close (///wiping.posed.quest) tree for replant stump		1 tree 1 tree	0.00 0.00
SgI/17 (089700) RFR Rem -	Thorn (Hybrid Cockspur) (Crataegus x lavallei) os 18 18a (///fact.shovels.mount) tree for replant		1 tree	0.00
Molewood Close (MO	LEWC), Arbury			
SgI/44 (090300) CRB C/R - 1	Lime (Large Leaf) (Tilia platyphyllos) s/o 53 (///client.nobody.yto clear building by 4 - 5m.	yours)	1 tree	0.00
lift on	building side to 6m.			
SgI/61 (090172) CRT C/R - I	Maple (Norway) (Acer platanoides) see plan (///bucket.submit.spy 5 - 7 metres.	statue	t) 1 tree	0.00
SgI/76 (090448) RST Rem -	*Shrub* (*Shrub*) 94 (///sheep.bolt.shade) stump		1 tree	0.00



SqI/30 (091352)

#### Cambridge CC

#### ARBORICULTURAL WORKS ORDER

Sheet: 5 of 31 Works Order

Item Ref: 02371

1 tree

Species/Work required Tree/Item code Rate Quantity Cost SqI/101 (090088) Maple (Norway) (Acer platanoides) o/s 133-135 (///leans.occupy.jobs) \$WR Recommended Works - see Comments - remove the 2 branches 1 tree over parking spaces that have missing bark on the underside, into mainstem. Montgomery Road (MONTGR), Arbury Apple (Pillar Crab) (Malus tschonoskii) o/s 17-19 (///moral.dash.shell) Sal/4 (090612) RFR Rem - tree for replant 0.00 1 tree RST Rem - stump - backfill with necessary topsoil to leave ground flat. 1 tree 0.00 Perse Way (PERSEW), Arbury SqI/48 (090972) False Acacia (Common) (Robinia pseudoacacia) o/s 107 (///woke.nearly.salads) RFR Rem - tree for replant 1 tree 0.00 SqI/51 (090984) False Acacia (Common) (Robinia pseudoacacia) o/s 104-105 (///horn.honey.smile) CLY Crown lift by - leave only the central most leader. 1 tree Newly planted 2019/2020 False Acacia (Common) (Robinia pseudoacacia) o/s 123 (///after.cigar.shuts) SgI/56 (091000) CLY Crown lift by - leave only the two central vertical leaders. 1 tree Rackham Close (RACKHC), Arbury SgI/25 (091204) False Acacia (Common) (Robinia pseudoacacia) Footpath r/o 17/21 (///drop.passes.worker) \$WR Recommended Works - see Comments - prune limb growing 1 tree towards corner of house into mainstem.m - sever the ivy

False Acacia (Common) (Robinia pseudoacacia) o/s 2 Rackham Close

(///lodge.input.dated)

CLEAR PRUNE TO CLEAR - prune away from front of building's by 3 - 5m



#### Cambridge CC

#### ARBORICULTURAL WORKS ORDER

Sheet: 6 of 31 Works Order

Item Ref: 02371

Tree/Item code Species/Work required Rate Quantity Cost

Redfern Close (REDFED), Arbury

SgI/18 (091652) Aesculus (Red Horse Chestnut) (Aesculus x carnea) island

(///stands.juror.drape)

BRANC Reduce specified branch by - reduce lowest main branch by 2-3m.

1 tree

Roseford Road (ROSEFR), Arbury

Sgl/35 (092324) Alder (Spaeth) (Alnus spaethii) o/s 82 (///angel.loss.stone)

CL2.5 Crown lift to 2.5m

1 tree

Newly planted 2019/2020

Topham Way (TOPHAW), Arbury

Sgl/3 (083604) Prunus (Fastigiate Cherry) (Prunus x hillieri 'Spire') opp 29 (///silver.fame.toys)

CRB C/R - to clear building by - prune back two closest branches into

1 tree

0.00

main stem.

Verulam Way (VERULW), Arbury

Sgl/10 (094004) Maple (Field Cv.) (Acer campestre 'Elsrijk') o/s 14-16

(///foil.honest.influencing)

CLY Crown lift by - prune in vehicle damaged branches

1 tree

Sgl/11 (094008) Maple (Field Cv.) (Acer campestre 'Elsrijk') o/s 18-20 (///upon.hits.kept)

CLY Crown lift by - prune in vehicle damaged branches

1 tree

Sgl/29 (094040) Thorn (Hybrid Cockspur) (Crataegus x lavallei) s/o flats (///drums.mime.pump)

RHG Remove - lodging branch - prune in vehicle damaged branches.

1 tree

0.00

Sgl/30 (094044) Maple (Field Cv.) (Acer campestre 'Elsrijk') o/s 53 (///museum.royal.fleet)

CLY Crown lift by - prune in vehicle damaged branches into mainstem or side branch.

1 tree

- lift low branches growing towards house, prune into side branches.

.........

SqI/31 (094052)

Maple (Field Cv.) (Acer campestre 'Elsrijk') o/s 57-59 (///else.spice.stays)

CLY Crown lift by - prune in vehicle damaged branches into mainstem or side branch.

1 tree

- lift low branches growing towards house, prune into side

branches.



#### Cambridge CC

#### ARBORICULTURAL WORKS ORDER

Sheet: 7 of 31 Works Order

Item Ref: 02371

Tree/Item code Species/Work required	Rate	Quantity	Cost
SgI/41 (094084) Prunus (Wild Cherry) (Prunus avium) s/o Aylesborough Close (///elder.member.onion)			
CRC C/R - to clear - prune back from property by 3-4m		1 tree	0.00
Sgl/62 (094144) Prunus (Unspecified) (Prunus species) o/s 78 (///moods.drips. RFR Rem - tree for replant	filed)	1 tree	0.00
SgI/63 (094152) Prunus (Wild Cherry) (Prunus avium) o/s 82-84 (///hike.diary. CL3 Crown lift to 3m	basket)	1 tree	
Sgl/72 (094176) Maple (Field Cv.) (Acer campestre 'Elsrijk') o/s 2-4 (///guards. CLT C/L - to - lift over pavement to 4m, pruning smaller branches into main side branches.	burn.ir	ntervals) 1 tree	0.00

<sup>-</sup> prune off broken ends and other vehicle damaged branches.

Expenditure code an	alysis :-
---------------------	-----------

Expenditure code not specified

#### Schedule item analysis :-

CLH	C/L - over highway to 3.5-4.5m	1 tree @ 0.00
CLT	C/L - to	3 trees @ 0.00
CRB	C/R - to clear building by	4 trees @ 0.00
CRC	C/R - to clear	1 tree @ 0.00
CRR	C/R - roadside by	1 tree @ 0.00
CRT	C/R - by	3 trees @ 0.00
RBR	Rem - tree by root	1 tree @ 0.00
RDW	Rem - deadwood	2 trees @ 0.00
RFR	Rem - tree for replant	13 trees @ 0.00
RGL	Rem - tree to ground level	1 tree @ 0.00
RHG	Remove - lodging branch	1 tree @ 0.00
RST	Rem - stump	5 trees @ 0.00

Contractor:	Total cost:	0.00

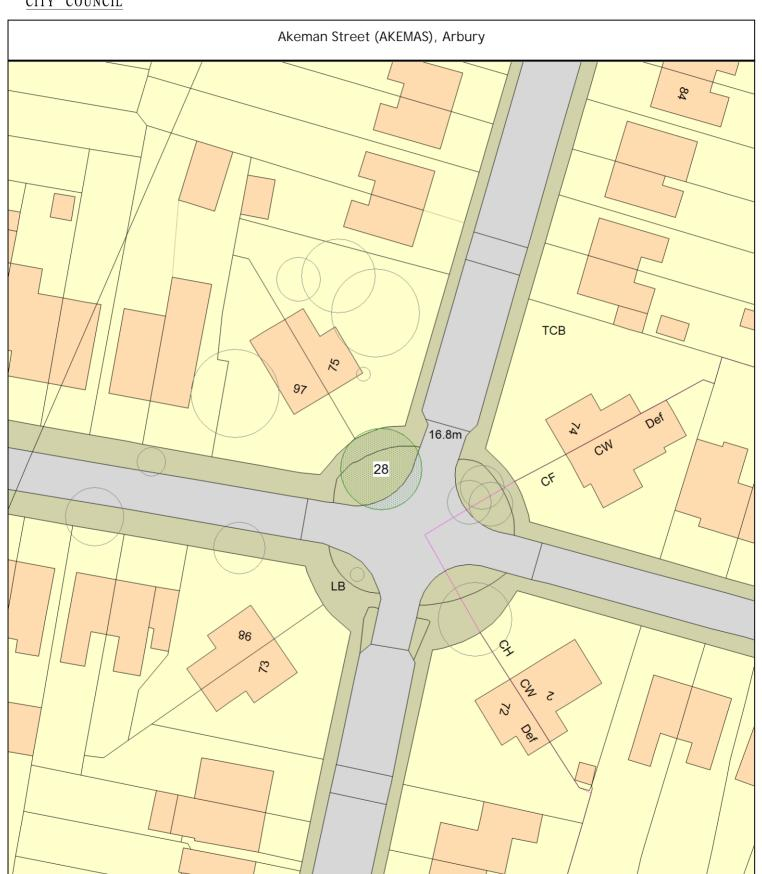
Issued by:

Jake Camilleri



Sheet: 8 of 31

Item Ref: 02371



This map is reproduced from Ordnance Survey material with the permission of Her Majesty's Stationery Office (c) Crown copyright.
Unauthorised reproduction infringes Crown copyright and may lead to prosecution or civil proceedings." Cambridge City Council (Licence No. 100019730) 2006.



Sheet: 9 of 31

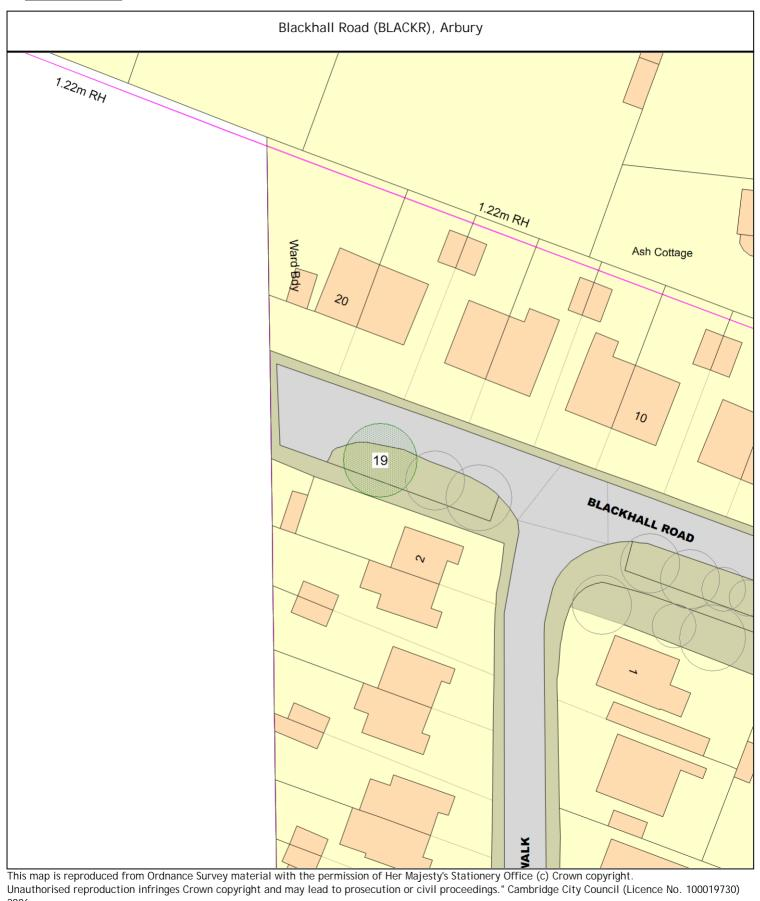


This map is reproduced from Ordnance Survey material with the permission of Her Majesty's Stationery Office (c) Crown copyright.
Unauthorised reproduction infringes Crown copyright and may lead to prosecution or civil proceedings." Cambridge City Council (Licence No. 100019730) 2006.



Sheet: 10 of 31

Item Ref: 02371



2006.



Sheet: 11 of 31

Item Ref: 02371

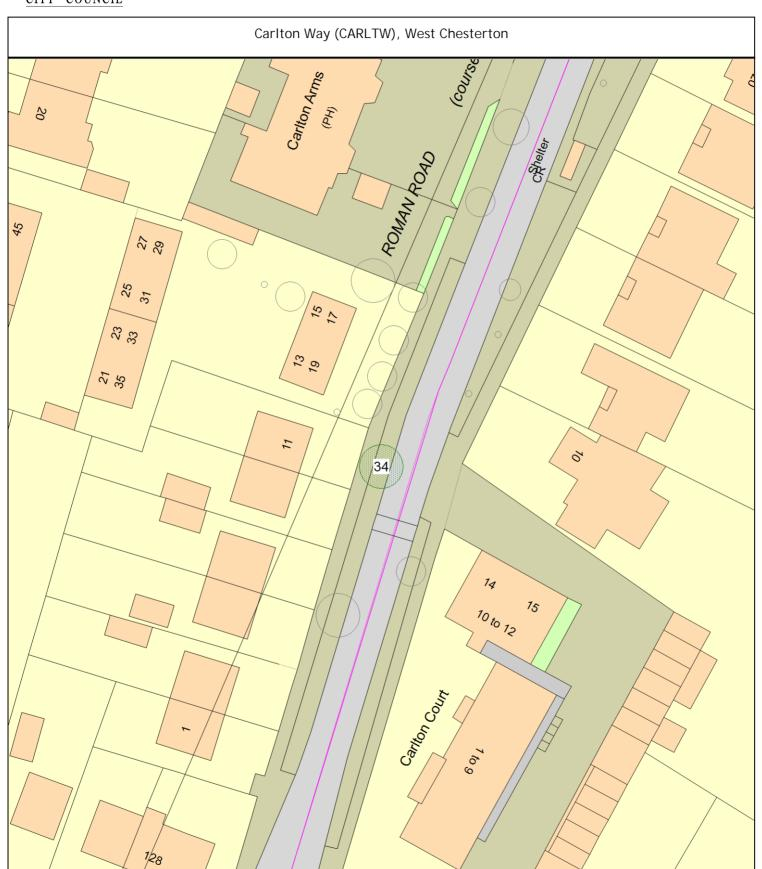


This map is reproduced from Ordnance Survey material with the permission of Her Majesty's Stationery Office (c) Crown copyright.

Unauthorised reproduction infringes Crown copyright and may lead to prosecution or civil proceedings." Cambridge City Council (Licence No. 100019730) 2006.



Sheet: 12 of 31



This map is reproduced from Ordnance Survey material with the permission of Her Majesty's Stationery Office (c) Crown copyright.
Unauthorised reproduction infringes Crown copyright and may lead to prosecution or civil proceedings." Cambridge City Council (Licence No. 100019730) 2006.



Sheet: 13 of 31



This map is reproduced from Ordnance Survey material with the permission of Her Majesty's Stationery Office (c) Crown copyright.
Unauthorised reproduction infringes Crown copyright and may lead to prosecution or civil proceedings." Cambridge City Council (Licence No. 100019730) 2006.



Sheet: 14 of 31

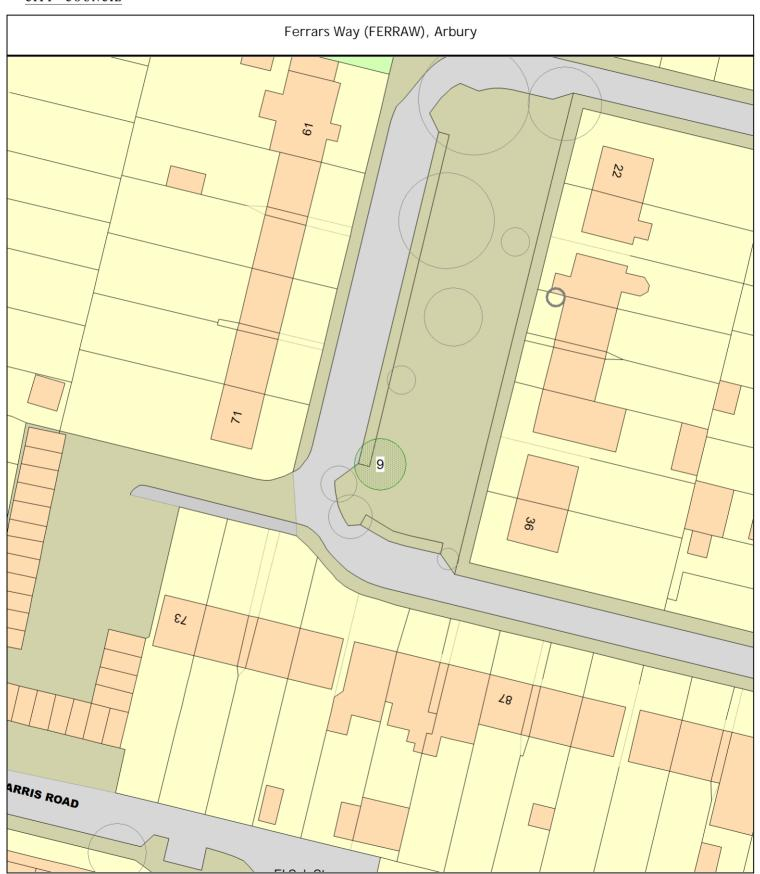
Item Ref: 02371



This map is reproduced from Ordnance Survey material with the permission of Her Majesty's Stationery Office (c) Crown copyright.
Unauthorised reproduction infringes Crown copyright and may lead to prosecution or civil proceedings." Cambridge City Council (Licence No. 100019730) 2006.



Sheet: 15 of 31

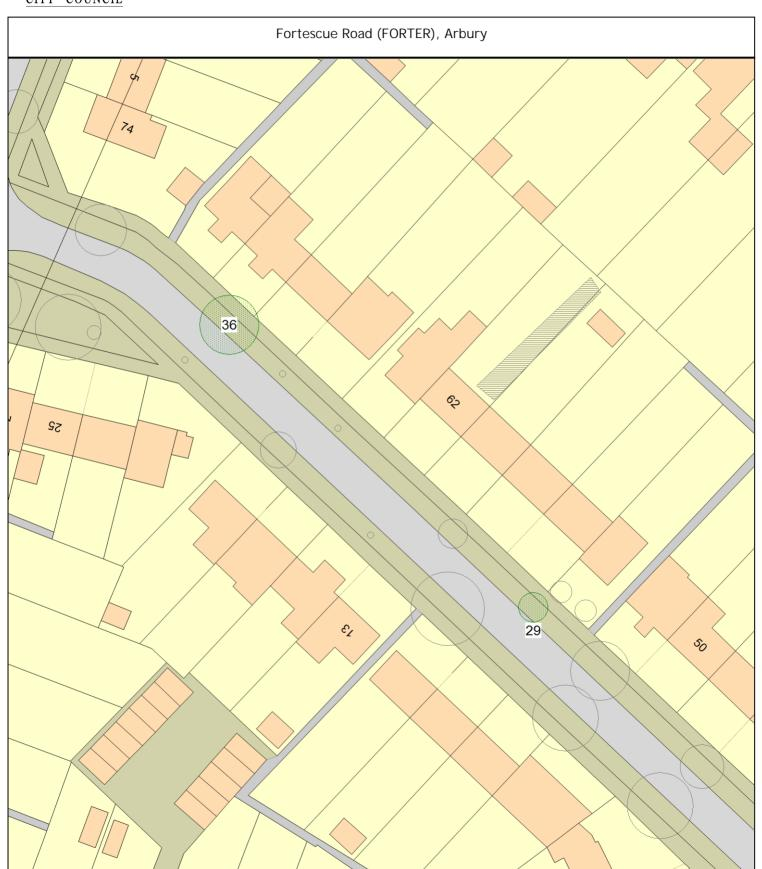


This map is reproduced from Ordnance Survey material with the permission of Her Majesty's Stationery Office (c) Crown copyright.

Unauthorised reproduction infringes Crown copyright and may lead to prosecution or civil proceedings." Cambridge City Council (Licence No. 100019730) 2006.



Sheet: 16 of 31



This map is reproduced from Ordnance Survey material with the permission of Her Majesty's Stationery Office (c) Crown copyright.
Unauthorised reproduction infringes Crown copyright and may lead to prosecution or civil proceedings." Cambridge City Council (Licence No. 100019730) 2006.



Sheet: 17 of 31

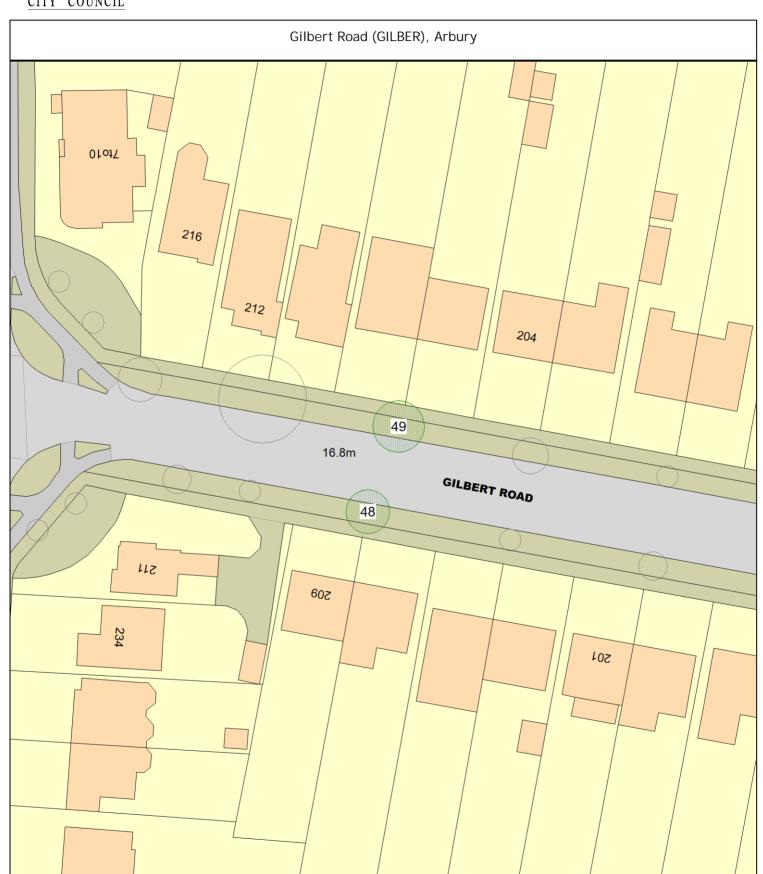
Item Ref: 02371



This map is reproduced from Ordnance Survey material with the permission of Her Majesty's Stationery Office (c) Crown copyright.
Unauthorised reproduction infringes Crown copyright and may lead to prosecution or civil proceedings." Cambridge City Council (Licence No. 100019730) 2006.



Sheet: 18 of 31



This map is reproduced from Ordnance Survey material with the permission of Her Majesty's Stationery Office (c) Crown copyright.
Unauthorised reproduction infringes Crown copyright and may lead to prosecution or civil proceedings." Cambridge City Council (Licence No. 100019730) 2006.



Sheet: 19 of 31

Item Ref: 02371

# Hazelwood Close (HAZELC), Arbury 62

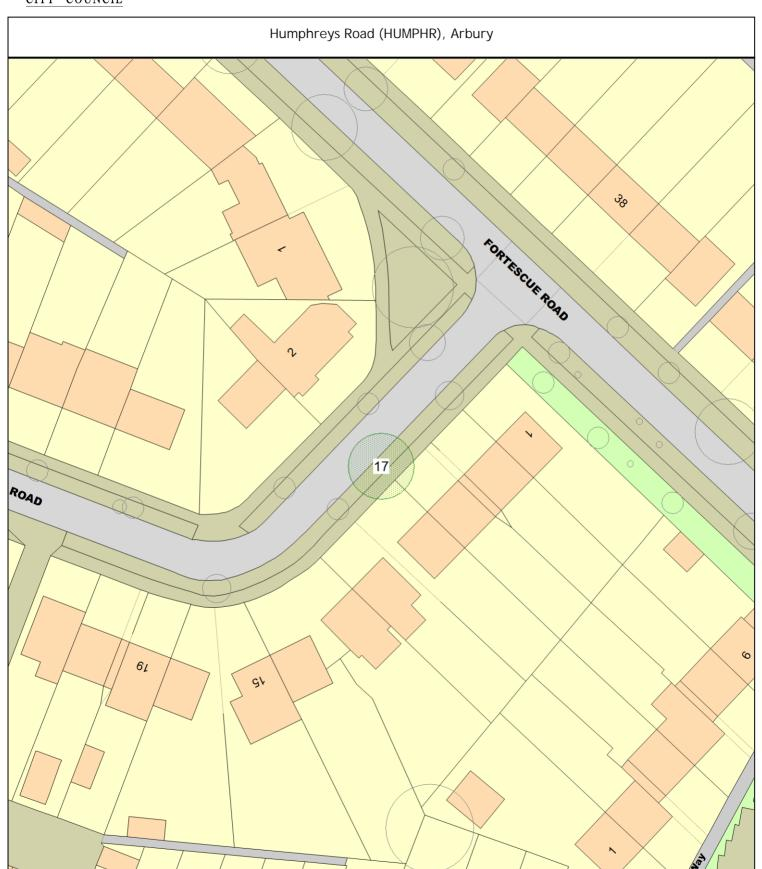
This map is reproduced from Ordnance Survey material with the permission of Her Majesty's Stationery Office (c) Crown copyright.

Unauthorised reproduction infringes Crown copyright and may lead to prosecution or civil proceedings." Cambridge City Council (Licence No. 100019730) 2006.



Sheet: 20 of 31

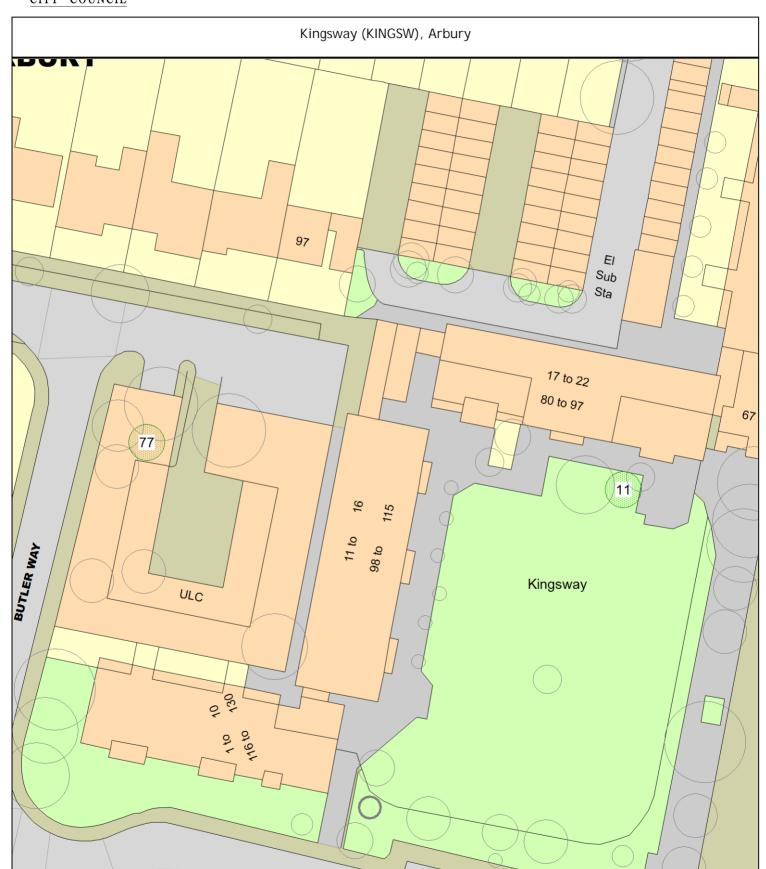
Item Ref: 02371



This map is reproduced from Ordnance Survey material with the permission of Her Majesty's Stationery Office (c) Crown copyright.
Unauthorised reproduction infringes Crown copyright and may lead to prosecution or civil proceedings." Cambridge City Council (Licence No. 100019730) 2006.



Sheet: 21 of 31



This map is reproduced from Ordnance Survey material with the permission of Her Majesty's Stationery Office (c) Crown copyright.
Unauthorised reproduction infringes Crown copyright and may lead to prosecution or civil proceedings." Cambridge City Council (Licence No. 100019730) 2006.



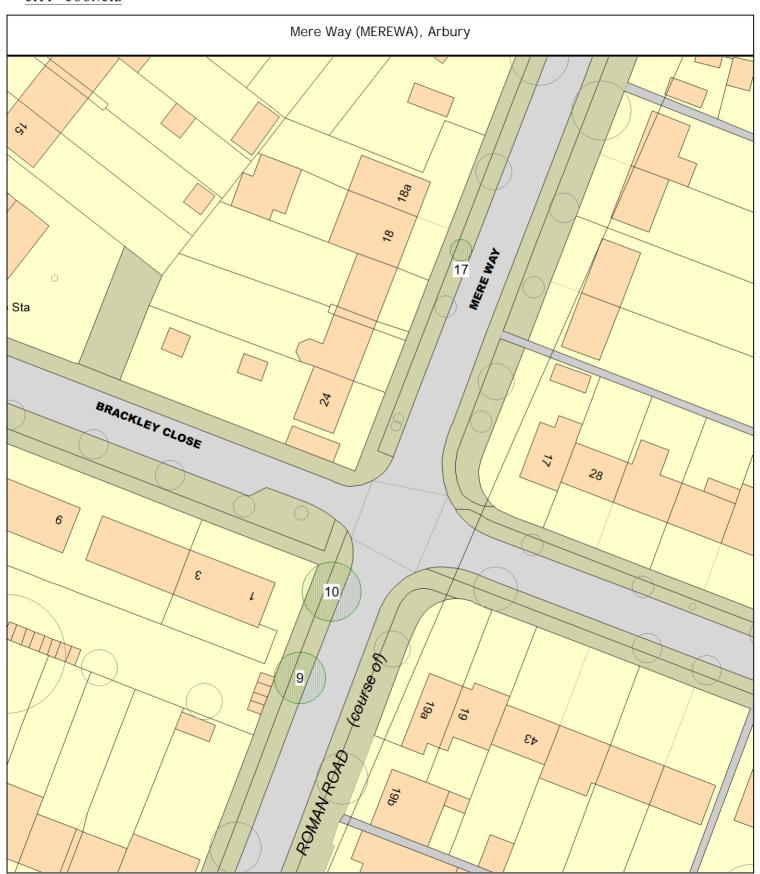
Sheet: 22 of 31



This map is reproduced from Ordnance Survey material with the permission of Her Majesty's Stationery Office (c) Crown copyright.
Unauthorised reproduction infringes Crown copyright and may lead to prosecution or civil proceedings." Cambridge City Council (Licence No. 100019730) 2006.



Sheet: 23 of 31



This map is reproduced from Ordnance Survey material with the permission of Her Majesty's Stationery Office (c) Crown copyright.
Unauthorised reproduction infringes Crown copyright and may lead to prosecution or civil proceedings." Cambridge City Council (Licence No. 100019730) 2006.



Sheet: 24 of 31



This map is reproduced from Ordnance Survey material with the permission of Her Majesty's Stationery Office (c) Crown copyright.

Unauthorised reproduction infringes Crown copyright and may lead to prosecution or civil proceedings." Cambridge City Council (Licence No. 100019730) 2006.



Sheet: 25 of 31

Item Ref: 02371

# Montgomery Road (MONTGR), Arbury 9601 401 60L *\$*6 **<**6 19 4/ **₽** MONTGOMERY ROAD

This map is reproduced from Ordnance Survey material with the permission of Her Majesty's Stationery Office (c) Crown copyright.

Unauthorised reproduction infringes Crown copyright and may lead to prosecution or civil proceedings." Cambridge City Council (Licence No. 100019730) 2006.



Sheet: 26 of 31

Item Ref: 02371

### Perse Way (PERSEW), Arbury COCKERELL ROAD е9 01 15 91 48 115 117 51 001 PERSE WAY 56 ΕI 211 Sub Sta 155 80

This map is reproduced from Ordnance Survey material with the permission of Her Majesty's Stationery Office (c) Crown copyright.
Unauthorised reproduction infringes Crown copyright and may lead to prosecution or civil proceedings." Cambridge City Council (Licence No. 100019730) 2006.



Sheet: 27 of 31

Item Ref: 02371

## Rackham Close (RACKHC), Arbury 162 30 6 1 to 40 RACKHAM Richard CLOSE Newcombe Court DI 25 ς'n

This map is reproduced from Ordnance Survey material with the permission of Her Majesty's Stationery Office (c) Crown copyright.
Unauthorised reproduction infringes Crown copyright and may lead to prosecution or civil proceedings." Cambridge City Council (Licence No. 100019730) 2006.



Sheet: 28 of 31



This map is reproduced from Ordnance Survey material with the permission of Her Majesty's Stationery Office (c) Crown copyright.
Unauthorised reproduction infringes Crown copyright and may lead to prosecution or civil proceedings." Cambridge City Council (Licence No. 100019730) 2006.



Sheet: 29 of 31



This map is reproduced from Ordnance Survey material with the permission of Her Majesty's Stationery Office (c) Crown copyright.
Unauthorised reproduction infringes Crown copyright and may lead to prosecution or civil proceedings." Cambridge City Council (Licence No. 100019730) 2006.



Sheet: 30 of 31



This map is reproduced from Ordnance Survey material with the permission of Her Majesty's Stationery Office (c) Crown copyright.
Unauthorised reproduction infringes Crown copyright and may lead to prosecution or civil proceedings." Cambridge City Council (Licence No. 100019730) 2006.



Sheet: 31 of 31

Item Ref: 02371

# Verulam Way (VERULW), Arbury 62 31 30 <u>1</u> 29 11 10

This map is reproduced from Ordnance Survey material with the permission of Her Majesty's Stationery Office (c) Crown copyright.

Unauthorised reproduction infringes Crown copyright and may lead to prosecution or civil proceedings." Cambridge City Council (Licence No. 100019730) 2006.