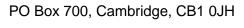


## PLANNED TREE MAINTENANCE

Tree Works Notification			Created	d By:			
Public Scrutiny			Date:				
Tree Works reference number and schedule title							
Wards included v	within nla	anned works:					
	Within pie						
Abbey		East Chestertor	า		en Ediths		
Arbury		Kings Hedges		Rom			
Castle		Market			pington		
Cherry Hinton		Newnham		West	Chesterton		
Coleridge		Petersfield					
Within following Highways	Council	service areas: Housing		Parks	S		
Size of schedule	- based		ees incl				
Small		Medium		Large			
( < 10 trees)		(11 - 50 trees)			Otrees)		
Brief description of the works							



www.cambridge.gov.uk • Switchboard: 01223 457000



#### **Tree Works Notification**

For tree works submitted under a 'Tree Works Notification' I refer you to Policy GM3 of the Cambridge City Council Citywide Tree Strategy 2016-2026 Part 2:

"All planned tree works will be published on the Council website and through site notices for the community to access at least 20 working days before implementation. The council sees this as an important tool for communicating to the local community about tree work planned for their area and the reasons why the works are necessary." https://www.cambridge.gov.uk/tree-strategy

The notification period will run for 20 days from the date of publication of the schedule.

The majority of the works contained within these schedules consists of minor pruning to address health and safety issues, or more significant works to remove trees that are obviously dead, dying or diseased, or replacement planting for trees that have been removed.

A brief outline of the planned works can be found in the table shown above however; full details of the planned works can be found within the attached schedules and maps.

Please note: where trees are due to be felled, these are marked on site with green tape.

### **Public Scrutiny**

For tree works submitted for 'Public Scrutiny' A brief outline of the planned works which we wish to be publicly scrutinised can be found within the attached schedules and maps which will be available for ten working days following the date of publication.

The planned works could involve either removing healthy trees over 75mm in diameter as measured at 1.5m above ground level and/or any tree work or batch of works that will have a significant impact on the landscape character of an area as assessed by an arboricultural officer. This will include crown reductions of over 30% in branch length on trees that have not previously been reduced.

The table above provides details of the works which are open for public scrutiny, please note that some tree works schedules may contain other works in other service areas than those open to this level of scrutiny. The following details only relate to the significant works considered for scrutiny. Please note: where trees are

due to be felled, these are clearly marked on site with green tape.

I refer you to Policy GM5 of the Cambridge City Council <u>Citywide Tree Strategy</u> 2016-2026 Part 2:

"When considering tree works on City Council land, the Council will invite resident and stakeholder comment regarding the following kinds of work:

- a) Any tree work which will have a significant impact on the character of an area.
- b) Felling healthy trees of over 75mm diameter"

If you wish to make a comment about any of the works proposed, please submit them via this link: <u>Comment on a tree work schedule</u>. All unresolved objections to tree work subject to public scrutiny will be determined by the relevant Executive Councillor.



## ARBORICULTURAL WORKS ORDER

Sheet: 1 of 24

Works Order

Item Ref: 02118

Location:

LWO September 23

Order no/ref:

Contract/Client Ref:

Item created: 10 October 2023

Priority of works: Start on/after: Complete by:

Site type:

Tree/Item code Species/Work required	Rate	Quantity	Cost
Akeman Street (AKEMAS), Arbury			
Sgl/8 (080216) Prunus (Bird Cherry) (Prunus padus) o/s 37			
CLY Crown lift by - lift over entrance to 37 and 35 by approx. 2m		1 tree	0.00
CRT C/R - by - Reduce canopy over driveway by approx. 2-3m.		1 tree	0.00
Sgl/9 (080220) Prunus (Bird Cherry) (Prunus padus) o/s 38			
RFR Rem - tree for replant		1 tree	0.00
Christs Pieces (CHRISQ), Market			
Sgl/66 (508512) Lime (Common) (Tilia x europaea)			
RDV Conservation deadwood		1 tree	0.00
SgI/67 (508516) Lime (Common) (Tilia x europaea) RDV Conservation deadwood		1 tree	0.00
Eastfield (EASTFI), East Chesterton			
Sgl/9 (042036) Birch (Silver) (Betula pendula) o/s 90 RFR Rem - tree for replant		1 tree	0.00
Fordwich Close (FORDWC), Arbury			
SgI/1 (085000) Maple (Box Elder) (Acer negundo) o/s 11			
CL4 Crown lift to 4m		1 tree	0.00
CRG C/R - gardenside by reduce garden side by 2-3m		1 tree	0.00



#### ARBORICULTURAL WORKS ORDER

Sheet: 2 of 24 Works Order

Item Ref: 02118

1 tree

Tree/Item code	Species/Work required	Rate	Quantity	Cost
Green End Road Rec	reation Ground (GREENF), East Chesterton			
SgI/38 (516708) RFR Rem -	Aesculus (Horse Chestnut) (Aesculus hippocastanum) tree for replant		1 tree	0.00
Jesus Green (JESUS)	), Market			
SgI/38 (519512) RDV Conse	Plane (London) (Platanus x hispanica) rvation deadwood		1 tree	0.00
SgI/168 (519804) RDW Rem -	Lime (Unspecified) (Tilia species) deadwood over path		1 tree	0.00
SgI/177 (519848) RDW Rem -	Lime (Common) (Tilia x europaea) deadwood over path		1 tree	0.00
SgI/180 (519852) CRX C/R - moori	Willow (White) (Salix alba) to previous reduction points reduce low primary over river ng		1 tree	0.00
Lammas Land (LAMN	//AN), Newnham			
	Apple (Unspecified) (Malus species) r dismantle the tree. Leave stump at 1m above ground level at 1.5m high		1 tree	

Prunus (Wild Cherry) (Prunus avium) beside footpath to houses

BRANC Reduce specified branch by reduce primary vertical branch on

appointment to talk through the works.

north side of crown by 4-5m. contact Kenny or Jake for

Lilac Court (LILACC), Coleridge

Lichfield Road (LICHFS), Coleridge

SgI/79 (185104)



## ARBORICULTURAL WORKS ORDER

Sheet: 3 of 24 Works Order

Tree/Item code Species/Work required	Rate	Quantity	Cost
Grp/1 (020800) Various species (Various species)  RGL Rem - tree to ground level (x 4 tree) - Remove x3 laburnam on along lilac court.		4 trees	0.00
- Remove x1 dead Elm near corner facing main road.			
All stems orange hi-viz paint.			
Midsummer Common (MIDSUD), Market			
Sgl/81 (523368) Aesculus (Horse Chestnut) (Aesculus hippocastanum) RFR Rem - tree for replant		1 tree	0.00
i			
New Square (NEWSQW), Market			
Sgl/1 (525200) Lime (Common) (Tilia x europaea) RDV Conservation deadwood		1 tree	0.00
SgI/29 (525300) Lime (Common) (Tilia x europaea) RDV Conservation deadwood		1 tree	0.00
Perne Road (PERNER), Coleridge			
Sgl/3 (186244) Ash (Common) (Fraxinus excelsior) island o/s Budgens CRT C/R - by prune subsiding branches over the footpath adjacent roundabout by 2-3m		1 tree	0.00
Selwyn Gardens (SELWYG), Newnham			
Sgl/3 (283808) Lime (Common) (Tilia x europaea) see plan CRT C/R - by 3-4m RTB Remove epicormics to the first true branch		1 tree 1 tree	0.00
Sidgwick Avenue (SIDGWA), Newnham			
Sgl/23 (284088) Plane (London) (Platanus x hispanica) See plan CRT C/R - by - reduce top by 5m in height, leave lower regrowth on Pollard knuckles.		1 tree	0.00



## ARBORICULTURAL WORKS ORDER

Sheet: 4 of 24 Works Order

Tree/Item cod	de Species/Work required	Rate	Quantity	Cost
Taunton Close (	TAUNTC), Coleridge			
SgI/1 (188400)	Pine (Bhutan) (Pinus wallichiana) rown lift by - lift by 3m.		1 tree	
CRT C			1 tree	0.00
SgI/2 (188404) CLT C	Pine (Bhutan) (Pinus wallichiana) car park between 5 & 9 /L - to - lift over allotments by 3m.		1 tree	0.00
	/R - by - prune back from house to give clearance of at least 2m		1 tree	0.00
Toyorsham Drift	t (TEVERE), Cherry Hinton			
reversitatii Di ii	(TEVERE), CHEITY HIIITOH			
	Maple (Norway) (Acer platanoides) grass o/s 169/R - by - Reduce crown on garden side by 2-3m. Do not lower in eight.		1 tree	0.00
	Remove lowest branches over garden into main trunk or main de branch if necessary.			
	Maple (Norway) (Acer platanoides) grass o/s 169/R - by - Reduce crown on garden side by 2-3m. Do not lower in eight.		1 tree	0.00
-	Remove lowest branches over garden into main trunk or main			
	de branch if necessary.		4.1	0.00
RDW R	em - deadwood		1 tree	0.00
SgI/17 (152188	Ash (Common) (Fraxinus excelsior) grass o/s 169			
CRT C	rown lift by - Lift low branch over garden of 169 by 2 - 3m. /R - by - Reduce crown on garden side by 2-3m. Do not lower in eight.		1 tree 1 tree	0.00
·	5			
Walpole Road (\	WALPOR), Cherry Hinton			
SgI/82 (153068				
	rown lift to 4m - Approx 4m. Particularly outside no. 45.		1 tree	0.00
	/L - over road to - Remove and lift lowest branches that are eing struck by passing traffic.		1 tree	0.00



#### ARBORICULTURAL WORKS ORDER

Sheet: 5 of 24 Works Order

Item Ref: 02118

Tree/Item code Species/Work required Rate Quantity Cost

Wycliffe Road (WYCLIR), Romsey

Sgl/51 (366396) Ash (Common) (Fraxinus excelsior)

RKR Rem - tree and kill root removing tree growing up against property 1 tree 0.00

wall

Wynford Way (WYNFOW), Kings Hedges

Sgl/7 (234036) Aesculus (Horse Chestnut Cv.) (Aesculus hippocastanum 'Baumanii') s/o 36

RFR Rem - tree for replant dead tree 0.00

Expenditure code analysis:-

Expenditure code not specified

Schedule item analysis :-

CLR	C/L - over road to	1 tree @ 0.00
CLT	C/L - to	1 tree @ 0.00
CRG	C/R - gardenside by	1 tree @ 0.00
CRT	C/R - by	9 trees @ 0.00
CRX	C/R - to previous reduction points	1 tree @ 0.00
RDV	Conservation deadwood	5 trees @ 0.00
RDW	Rem - deadwood	3 trees @ 0.00
RFR	Rem - tree for replant	5 trees @ 0.00
RGL	Rem - tree to ground level	4 trees @ 0.00
RKR	Rem - tree and kill root	1 tree @ 0.00

Contractor:		Total cost:	0.00
-------------	--	-------------	------

Issued by:

Kenny McGregeor



Sheet: 6 of 24

Item Ref: 02118

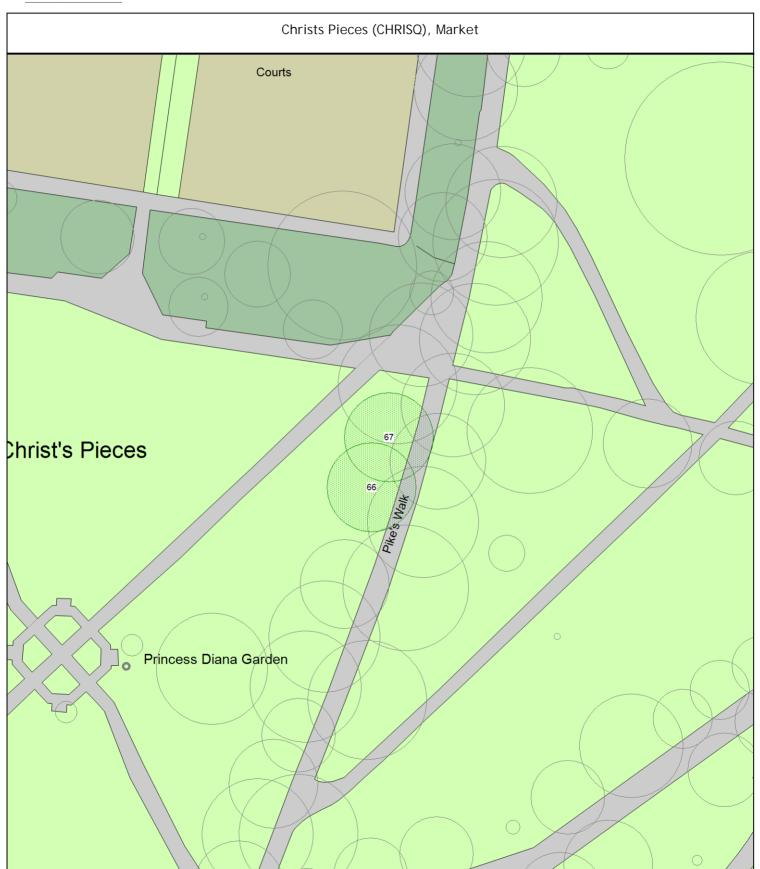


This map is reproduced from Ordnance Survey material with the permission of Her Majesty's Stationery Office (c) Crown copyright.
Unauthorised reproduction infringes Crown copyright and may lead to prosecution or civil proceedings." Cambridge City Council (Licence No. 100019730) 2006.



Sheet: 7 of 24

Item Ref: 02118



This map is reproduced from Ordnance Survey material with the permission of Her Majesty's Stationery Office (c) Crown copyright.
Unauthorised reproduction infringes Crown copyright and may lead to prosecution or civil proceedings." Cambridge City Council (Licence No. 100019730) 2006.



Sheet: 8 of 24



This map is reproduced from Ordnance Survey material with the permission of Her Majesty's Stationery Office (c) Crown copyright.
Unauthorised reproduction infringes Crown copyright and may lead to prosecution or civil proceedings." Cambridge City Council (Licence No. 100019730) 2006.



Sheet: 9 of 24



This map is reproduced from Ordnance Survey material with the permission of Her Majesty's Stationery Office (c) Crown copyright.

Unauthorised reproduction infringes Crown copyright and may lead to prosecution or civil proceedings." Cambridge City Council (Licence No. 100019730) 2006.



Sheet: 10 of 24

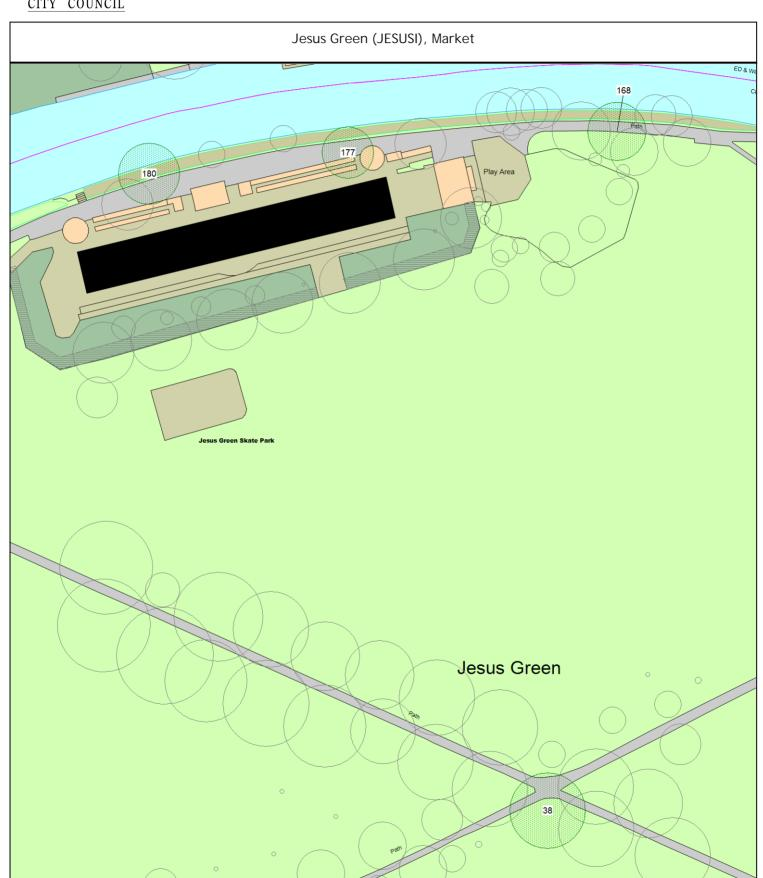
Item Ref: 02118



This map is reproduced from Ordnance Survey material with the permission of Her Majesty's Stationery Office (c) Crown copyright.
Unauthorised reproduction infringes Crown copyright and may lead to prosecution or civil proceedings." Cambridge City Council (Licence No. 100019730) 2006.



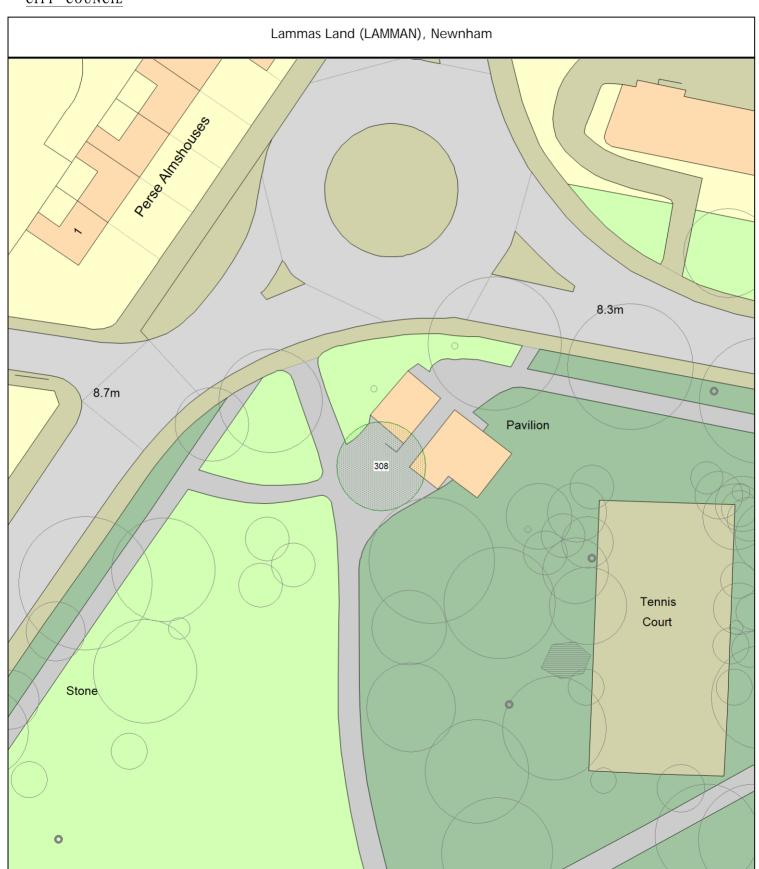
Sheet: 11 of 24



This map is reproduced from Ordnance Survey material with the permission of Her Majesty's Stationery Office (c) Crown copyright.
Unauthorised reproduction infringes Crown copyright and may lead to prosecution or civil proceedings." Cambridge City Council (Licence No. 100019730) 2006.



Sheet: 12 of 24



This map is reproduced from Ordnance Survey material with the permission of Her Majesty's Stationery Office (c) Crown copyright.
Unauthorised reproduction infringes Crown copyright and may lead to prosecution or civil proceedings." Cambridge City Council (Licence No. 100019730) 2006.



Sheet: 13 of 24



This map is reproduced from Ordnance Survey material with the permission of Her Majesty's Stationery Office (c) Crown copyright.

Unauthorised reproduction infringes Crown copyright and may lead to prosecution or civil proceedings." Cambridge City Council (Licence No. 100019730) 2006.



Sheet: 14 of 24



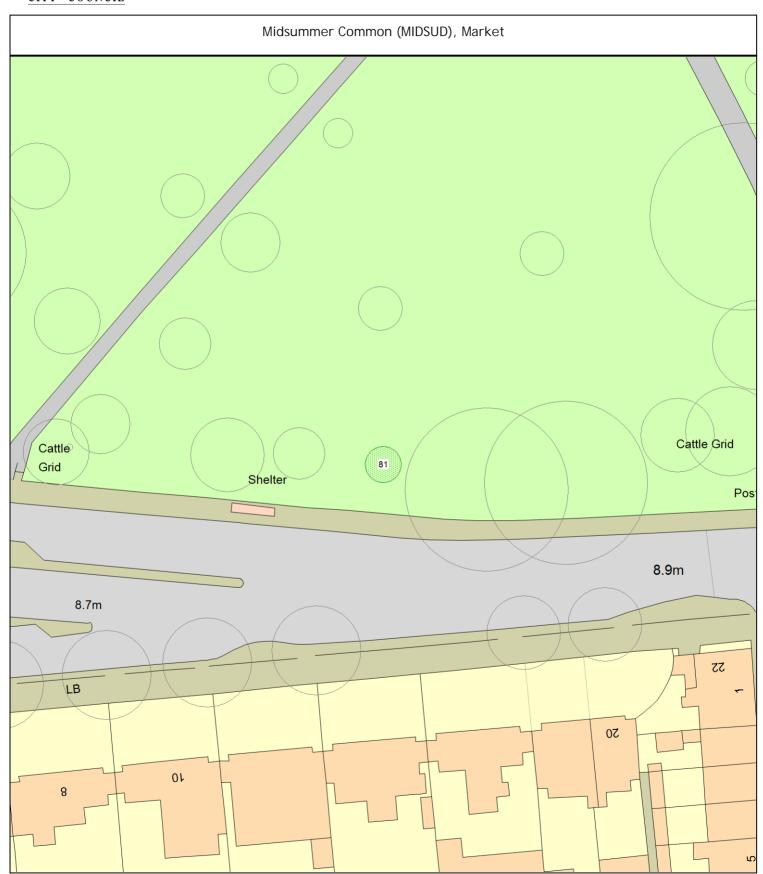
This map is reproduced from Ordnance Survey material with the permission of Her Majesty's Stationery Office (c) Crown copyright.

Unauthorised reproduction infringes Crown copyright and may lead to prosecution or civil proceedings." Cambridge City Council (Licence No. 100019730) 2006.



Sheet: 15 of 24

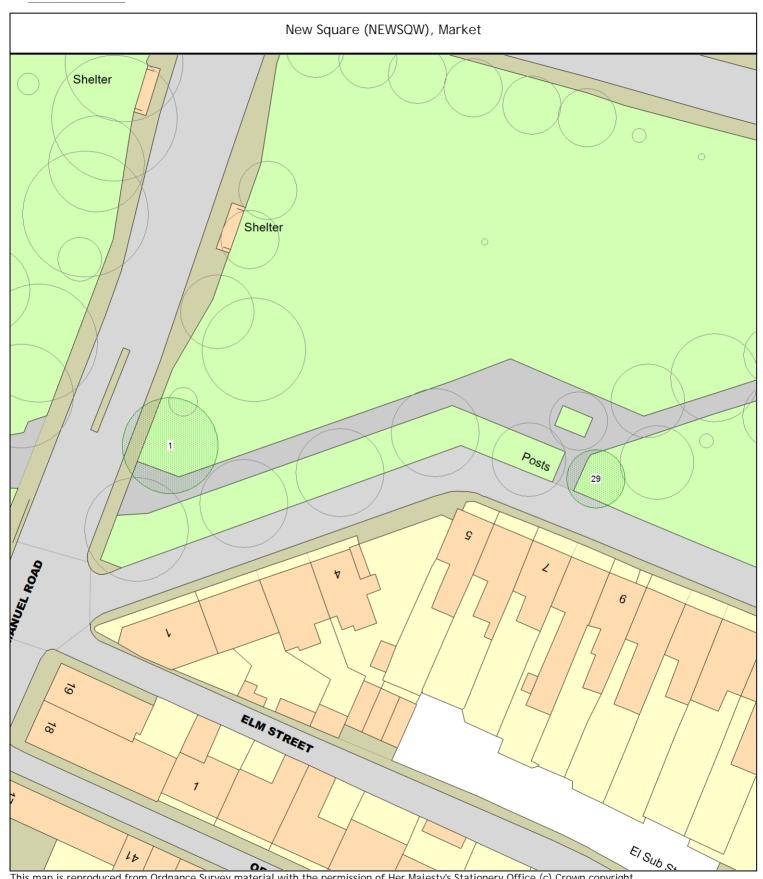
Item Ref: 02118



This map is reproduced from Ordnance Survey material with the permission of Her Majesty's Stationery Office (c) Crown copyright.
Unauthorised reproduction infringes Crown copyright and may lead to prosecution or civil proceedings." Cambridge City Council (Licence No. 100019730) 2006.



Sheet: 16 of 24



This map is reproduced from Ordnance Survey material with the permission of Her Majesty's Stationery Office (c) Crown copyright.

Unauthorised reproduction infringes Crown copyright and may lead to prosecution or civil proceedings." Cambridge City Council (Licence No. 100019730) 2006.



Sheet: 17 of 24



This map is reproduced from Ordnance Survey material with the permission of Her Majesty's Stationery Office (c) Crown copyright.
Unauthorised reproduction infringes Crown copyright and may lead to prosecution or civil proceedings." Cambridge City Council (Licence No. 100019730) 2006.



Sheet: 18 of 24

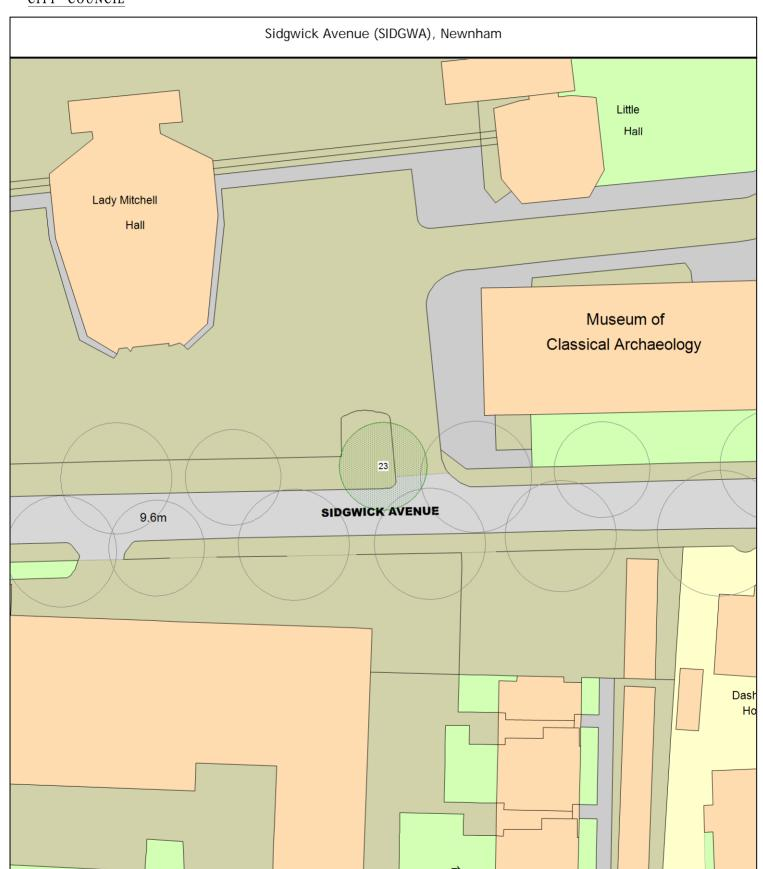


This map is reproduced from Ordnance Survey material with the permission of Her Majesty's Stationery Office (c) Crown copyright.
Unauthorised reproduction infringes Crown copyright and may lead to prosecution or civil proceedings." Cambridge City Council (Licence No. 100019730) 2006.



Sheet: 19 of 24

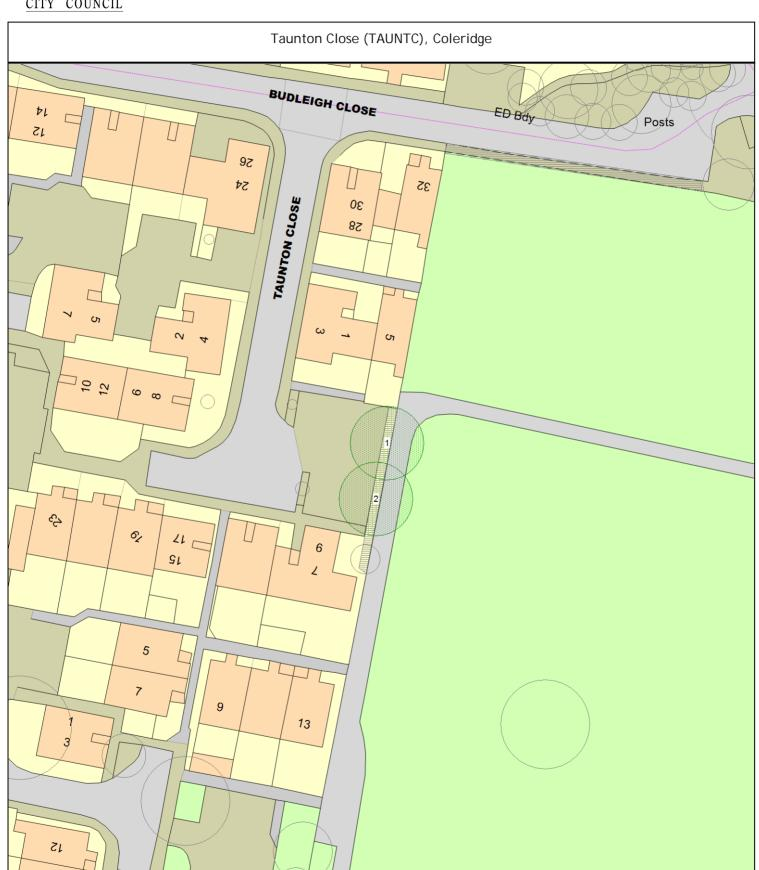
Item Ref: 02118



This map is reproduced from Ordnance Survey material with the permission of Her Majesty's Stationery Office (c) Crown copyright.
Unauthorised reproduction infringes Crown copyright and may lead to prosecution or civil proceedings." Cambridge City Council (Licence No. 100019730) 2006.



Sheet: 20 of 24



This map is reproduced from Ordnance Survey material with the permission of Her Majesty's Stationery Office (c) Crown copyright.
Unauthorised reproduction infringes Crown copyright and may lead to prosecution or civil proceedings." Cambridge City Council (Licence No. 100019730) 2006.



Sheet: 21 of 24



This map is reproduced from Ordnance Survey material with the permission of Her Majesty's Stationery Office (c) Crown copyright.
Unauthorised reproduction infringes Crown copyright and may lead to prosecution or civil proceedings." Cambridge City Council (Licence No. 100019730) 2006.



Sheet: 22 of 24



This map is reproduced from Ordnance Survey material with the permission of Her Majesty's Stationery Office (c) Crown copyright.

Unauthorised reproduction infringes Crown copyright and may lead to prosecution or civil proceedings." Cambridge City Council (Licence No. 100019730) 2006.



Sheet: 23 of 24



This map is reproduced from Ordnance Survey material with the permission of Her Majesty's Stationery Office (c) Crown copyright.
Unauthorised reproduction infringes Crown copyright and may lead to prosecution or civil proceedings." Cambridge City Council (Licence No. 100019730) 2006.



Sheet: 24 of 24



This map is reproduced from Ordnance Survey material with the permission of Her Majesty's Stationery Office (c) Crown copyright.
Unauthorised reproduction infringes Crown copyright and may lead to prosecution or civil proceedings." Cambridge City Council (Licence No. 100019730) 2006.