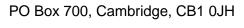


PLANNED TREE MAINTENANCE

Tree Works Notif	ication		Created	l By:		
Public Scrutiny			Date:			
Tree Works reference number and schedule title						
Wards included v	within nla	anned works:				
	within pic					
Abbey		East Chestertor	า 📗		en Ediths	
Arbury		Kings Hedges		Rom		
Castle		Market			pington	
Cherry Hinton		Newnham		West	Chesterton	
Coleridge		Petersfield				
Within following Highways	Council	service areas: Housing	<u> </u>	Parks	S	
Size of schedule	- based		ees inclu			
Small		Medium		Large		
(< 10 trees)		(11 - 50 trees)			O trees)	
Brief description of the works						



www.cambridge.gov.uk • Switchboard: 01223 457000



Tree Works Notification

For tree works submitted under a 'Tree Works Notification' I refer you to Policy GM3 of the Cambridge City Council Citywide Tree Strategy 2016-2026 Part 2:

"All planned tree works will be published on the Council website and through site notices for the community to access at least 20 working days before implementation. The council sees this as an important tool for communicating to the local community about tree work planned for their area and the reasons why the works are necessary." https://www.cambridge.gov.uk/tree-strategy

The notification period will run for 20 days from the date of publication of the schedule.

The majority of the works contained within these schedules consists of minor pruning to address health and safety issues, or more significant works to remove trees that are obviously dead, dying or diseased, or replacement planting for trees that have been removed.

A brief outline of the planned works can be found in the table shown above however; full details of the planned works can be found within the attached schedules and maps.

Please note: where trees are due to be felled, these are marked on site with green tape.

Public Scrutiny

For tree works submitted for 'Public Scrutiny' A brief outline of the planned works which we wish to be publicly scrutinised can be found within the attached schedules and maps which will be available for ten working days following the date of publication.

The planned works could involve either removing healthy trees over 75mm in diameter as measured at 1.5m above ground level and/or any tree work or batch of works that will have a significant impact on the landscape character of an area as assessed by an arboricultural officer. This will include crown reductions of over 30% in branch length on trees that have not previously been reduced.

The table above provides details of the works which are open for public scrutiny, please note that some tree works schedules may contain other works in other service areas than those open to this level of scrutiny. The following details only relate to the significant works considered for scrutiny. Please note: where trees are

due to be felled, these are clearly marked on site with green tape.

I refer you to Policy GM5 of the Cambridge City Council <u>Citywide Tree Strategy</u> 2016-2026 Part 2:

"When considering tree works on City Council land, the Council will invite resident and stakeholder comment regarding the following kinds of work:

- a) Any tree work which will have a significant impact on the character of an area.
- b) Felling healthy trees of over 75mm diameter"

If you wish to make a comment about any of the works proposed, please submit them via this link: <u>Comment on a tree work schedule</u>. All unresolved objections to tree work subject to public scrutiny will be determined by the relevant Executive Councillor.



Sheet: 1 of 173

Site Instruction

Item Ref: 02107

Location:

REF Planting consultation citywide (343 trees)

Order no/ref: Contract/Client Ref:

Item created: 27 September 2023

Priority of works:

Start on/after: 01 October 2023 Complete by: 31 March 2024

Site type:

Tree/Item code Species/Work required

Quantity

Abbey Pool (ABBEYP), Abbey

Sgl/11 (010448) Poplar (White) (Populus alba)
PLOT Planting specification - Other (See comments)

1 tree

1 tree

Adam And Eve Street (ADAMAN), Market

SgI/1 (260000) Maple (Field Cv.) (Acer campestre 'Louisa Red Shine') s/o 16 john st

PLOT Planting specification - Other (See comments)

SPONS Sponsored Tree Planting Specification t4s 1674300991ENWNT 1 tree

t4s 1674300991ENWNT

Alex Wood Road (ALEXWO), Arbury

Sgl/3 (080616) Maple (Field Cv.) (Acer campestre 'Streetwise') o/s 90

PLOT Planting specification - Other (See comments)

1 tree

Anstey Way (ANSTEW), Trumpington

SgI/27 (390484) Lime (Small Leaved Cv.) (Tilia cordata 'Winter Orange') Grass area outside shops

PLOT Planting specification - Other (See comments)

1 tree

Apthorpe Way (APTHOW), Kings Hedges

SgI/42 (234976) Alder (Golden) (Alnus incana 'Aurea') o/s 18

PLB Planting specification B (Double stake)

1 tree

Sgl/45 (234988) Alder (Golden) (Alnus incana 'Aurea') o/s 10

PLB Planting specification B (Double stake)

1 tree



Sheet: 2 of 173

Site Instruction

Tree/Item code Species/Work required C	 Quantity
Sal/40 (225072) Lima (Small Laguad Cy.) (Tilia gardata "Winter Orange")	-
SgI/49 (235072) Lime (Small Leaved Cv.) (Tilia cordata 'Winter Orange') PLC Planting specification C (Triple stake)	1 tree
SgI/51 (235076) Lime (Small Leaved Cv.) (Tilia cordata 'Winter Orange') PLC Planting specification C (Triple stake)	1 tree
Arbury Town Park (ARBURU), Arbury	
Sgl/86 (502416) Prunus (Flowering Cherry) (Prunus 'Shirotae') PLOT Planting specification - Other (See comments)	1 tree
Ashbury Close (ASHBUD), Coleridge	
Sgl/37 (189828) Apple (Cut-leaf Crab) (Malus toringoides) opp 14 PLOT Planting specification - Other (See comments)	1 tree
SgI/38 (190280) Apple (Cut-leaf Crab) (Malus toringoides) opp 10-12 PLOT Planting specification - Other (See comments)	1 tree
Babraham Road (BABRAR), Queen Ediths	
SgI/55 (320576) Lime (Small Leaved) (Tilia cordata) opp 87 PLOT Planting specification - Other (See comments)	1 tree
Bancroft Close (BANCRC), Coleridge	
Sgl/8 (180252) Prunus (Japanese Cherry Cv.) (Prunus serrulata 'Sunset Boulevard') o/s4/5 PLOT Planting specification - Other (See comments)	1 tree
SgI/17 (180216) Pride of India (Common) (Koelreuteria paniculata) o/s 9-10 PLOT Planting specification - Other (See comments)	1 tree
Barrow Road (BARROR), Trumpington	
SgI/7 (380212) Prunus (Flowering Cherry) (Prunus 'Tai Haku') o/s 40 PLOT Planting specification - Other (See comments)	1 tree



Sheet: 3 of 173

Site Instruction

Tree/Item code Species/Work required	Quantity
Barton Road (BARTOR), Newnham	
SgI/95 (280260) Prunus (Hybrid Cherry) (Prunus x schmittii) see plan PLOT Planting specification - Other (See comments)	1 tree
Beaumont Road (BEAUMR), Queen Ediths	
SgI/12 (321008) Lime (Mongolian) (Tilia mongolica) o/s 87 PLOT Planting specification - Other (See comments)	1 tree
Brackley Close (BRACKC), Arbury	
SgI/23 (085051) Maple (Amur) (Acer ginnala) PLA Planting specification A (Single stake)	1 tree
SgI/24 (085055) Maple (Amur) (Acer ginnala) PLA Planting specification A (Single stake)	1 tree
Bramblefields Nature Reserve (BRAMBN), East Chesterton	
SgI/28 (047572) Lime (Small Leaved) (Tilia cordata) PLA Planting specification A (Single stake)	1 tree
SgI/29 (047552) Lime (Small Leaved) (Tilia cordata) PLA Planting specification A (Single stake)	1 tree
SgI/30 (047560) Lime (Small Leaved) (Tilia cordata) PLA Planting specification A (Single stake)	1 tree
SgI/31 (047520) Lime (Small Leaved) (Tilia cordata) dead tree PLA Planting specification A (Single stake)	1 tree
SgI/32 (047564) Lime (Small Leaved) (Tilia cordata) PLA Planting specification A (Single stake)	1 tree
Sgl/35 (047556) Lime (Small Leaved) (Tilia cordata) PLA Planting specification A (Single stake)	1 tree
Sgl/36 (047508) Lime (Small Leaved) (Tilia cordata) dead tree	



Sheet: 4 of 173

Site Instruction

Tree/Item code Species/Work required	Quantity
Sgl/37 (047548) Lime (Small Leaved) (Tilia cordata) PLA Planting specification A (Single stake)	1 tree
Sgl/39 (047540) Lime (Small Leaved) (Tilia cordata) PLA Planting specification A (Single stake)	1 tree
Sgl/40 (047504) Lime (Small Leaved) (Tilia cordata) dead tree PLA Planting specification A (Single stake)	1 tree
Sgl/41 (047544) Lime (Small Leaved) (Tilia cordata) PLA Planting specification A (Single stake)	1 tree
Sgl/42 (047496) Lime (Small Leaved) (Tilia cordata) dead tree PLA Planting specification A (Single stake)	1 tree
Sgl/44 (047532) Lime (Small Leaved) (Tilia cordata) PLA Planting specification A (Single stake)	1 tree
Sgl/47 (047528) Lime (Small Leaved) (Tilia cordata) PLA Planting specification A (Single stake)	1 tree
Sgl/48 (047484) Lime (Small Leaved) (Tilia cordata) dead tree PLA Planting specification A (Single stake)	1 tree
SgI/49 (047536) Lime (Small Leaved) (Tilia cordata) PLA Planting specification A (Single stake)	1 tree
SgI/50 (047568) Lime (Small Leaved) (Tilia cordata) PLA Planting specification A (Single stake)	1 tree
SgI/51 (047524) Lime (Small Leaved) (Tilia cordata) PLA Planting specification A (Single stake)	1 tree
Sgl/54 (047492) Prunus (Wild Cherry) (Prunus avium) dead tree PLA Planting specification A (Single stake)	1 tree
SgI/55 (047576) Lime (Small Leaved) (Tilia cordata) PLA Planting specification A (Single stake)	1 tree



Sheet: 5 of 173

Site Instruction

Tree/Item code Species/Work required	Quantity
Oridougall Dood (DDIDED) Charry History	
Bridewell Road (BRIDER), Cherry Hinton	
SgI/19 (140404) Prunus (Sargent's Cherry) (Prunus sargentii) grass o/s 21	
PLB Planting specification B (Double stake)	1 tree
PLOT Planting specification - Other (See comments)	1 tree
Brimley Road (BRIMLR), Arbury	
Sgl/19 (082448) Maple (Field Cv.) (Acer campestre 'Streetwise') o/s 26-28	
PLOT Planting specification - Other (See comments)	1 tree
Budleigh Close (BUDLEC), Romsey	
Sgl/1 (181200) Pine (Bhutan) (Pinus wallichiana) parking bay between 7-9, s/o 7-	
PLOT Planting specification - Other (See comments)	1 tree
Sgl/11 (226832) Maple (Norway Cv.) (Acer platanoides 'Columnare') PLB Planting specification B (Double stake)	1 tree
Sgl/14 (226828) Maple (Moosewood) (Acer pensylvanicum)	
PLB Planting specification B (Double stake)	1 tree
SgI/15 (226824) Maple (Moosewood) (Acer pensylvanicum)	
PLB Planting specification B (Double stake)	1 tree
Campkin Road (CAMPKR), Kings Hedges	
Sgl/22 (228048) Sweet Gum Cv. (Cultivar) (Liquidambar sty. 'Slender Silhouette') PLA Planting specification A (Single stake)	1 tree
Sgl/161 (222824) Pear (Callery Cv.) (Pyrus calleryana 'Chanticleer') adj Atkins Close PLA Planting specification A (Single stake)	1 tree
Sgl/167 (228004) Lime (Silver Cv.) (Tilia tomentosa 'Brabant') o/s 40 PLA Planting specification A (Single stake)	1 tree
Sgl/205 (222720) Prunus (Wild Cherry) (Prunus avium) s/o 57 K.H. Rd	
PLOT Planting specification - Other (See comments)	1 tree



Sheet: 6 of 173

Site Instruction

Tree/Item code Species/Work required	Quantity
Cherry Hinton Recreation Ground (CHERRO), Cherry Hinton	
SgI/52 (506452) Hop Hornbeam (European) (Ostrya carpinifolia) PLOT Planting specification - Other (See comments)	1 tree
Cherry Hinton Road (CHERRI), Cherry Hinton	
SgI/89 (141324) Prunus (Flowering Cherry) (Prunus 'Umineko') PLOT Planting specification - Other (See comments)	1 tree
Chesterfield Road (CHESTR), East Chesterton	
SgI/18 (041024) Maple (Amur) (Acer ginnala) o/s 28/30 RFR Rem - tree for replant dead sorbus commixta and replace with acer ginnala PLOT Planting specification - Other (See comments)	1 tree
SPONS Sponsored Tree Planting Specification t4s1688645032I3TBA t4s1688645032I3TBA	1 tree
Sgl/24 (041040) Maple (Pere David's) (Acer davidii) o/s 49 PLOT Planting specification - Other (See comments)	1 tree
Sgl/25 (041044) Maple (Pere David's) (Acer davidii) o/s 42 PLOT Planting specification - Other (See comments)	1 tree
Chesterton Road (CHESTS), East Chesterton	
SgI/14 (421412) Lime (Small Leaved) (Tilia cordata) o/s 166 PLOT Planting specification - Other (See comments)	1 tree
SgI/20 (421444) Pine (Black) (Pinus nigra) island PLOT Planting specification - Other (See comments)	1 tree
Christ Church (CHRISD), Market	
Sgl/19 (507850) Persian Ironwood (Cv.) (Parrotia persica 'Vanessa') PLB Planting specification B (Double stake)	1 tree



Sheet: 7 of 173

Site Instruction

Tree/Item code Species/Work required	Quantity
Christs Pieces (CHRISQ), Market	
SgI/218 (508652) Hop Hornbeam (European) (Ostrya carpinifolia) PLOT Planting specification - Other (See comments)	1 tree
Coleridge Recreation Ground (COLERT), Coleridge	
Sgl/153 (511652) Apple (Cut-leaf Crab) (Malus toringoides) PLOT Planting specification - Other (See comments)	1 tree
Sgl/180 (511764) Lime (Silver) (Tilia tomentosa) PLOT Planting specification - Other (See comments)	1 tree
SgI/197 (580412) Lime (Small Leaved Cv.) (Tilia cordata 'Winter Orange') PLOT Planting specification - Other (See comments) SPONS Sponsored Tree Planting Specification t4s1683562634IKCBF t4s1683562634IKCBF	1 tree 1 tree
SgI/198 (580408) Lime (Small Leaved Cv.) (Tilia cordata 'Winter Orange') PLOT Planting specification - Other (See comments) SPONS Sponsored Tree Planting Specification t4s16835621038F83Q t4s16835621038F83Q	1 tree 1 tree
Sgl/256 (511704) Birch (River) (Betula nigra) PLOT Planting specification - Other (See comments)	1 tree
Colville Road (COLVIR), Cherry Hinton	
Sgl/86 (142220) Maple (Field Cv.) (Acer campestre 'Louisa Red Shine') o/s 8/10 PLOT Planting specification - Other (See comments)	1 tree
Conduit Head Road (CONDUH), Castle	
Sgl/5 (121416) Maple (Freeman Cv.) (Acer x freemanii 'Autumn Blaze') o/s 16 PLOT Planting specification - Other (See comments)	1 tree



Sheet: 8 of 173

Site Instruction

Tree/Item code	Species/Work required	Quantity
Cranleigh Close (CR	ANLC), Trumpington	
	Magnolia (Northern Japanese) (Magnolia kobus) See plan ing specification - Other (See comments)	1 tree
Crossfield Court (CI	ROSSC), Kings Hedges	
	Persian Ironwood (Cv.) (Parrotia persica 'Vanessa') ing specification C (Triple stake)	1 tree
_	Persian Ironwood (Cv.) (Parrotia persica 'Vanessa') ing specification C (Triple stake)	1 tree
	Persian Ironwood (Cv.) (Parrotia persica 'Vanessa') ing specification C (Triple stake)	1 tree
	Maple (Paperbark) (Acer griseum) ing specification C (Triple stake)	1 tree
	Celtis (Nettle Tree) (Celtis australis) o/s 5 ing specification C (Triple stake)	1 tree
•	Maple (Moosewood) (Acer pensylvanicum) ing specification C (Triple stake)	1 tree
SgI/38 (237552) PLC Plant	Maple (Paperbark) (Acer griseum) ing specification C (Triple stake)	1 tree
SgI/41 (237556) PLC Plant	Maple (Moosewood) (Acer pensylvanicum) ing specification C (Triple stake)	1 tree
Darwin Drive (DARV	VID), Arbury	
SgI/5 (083820) PLC Plant	Celtis (Nettle Tree) (Celtis australis) s/o 15 ing specification C (Triple stake)	1 tree
	Celtis (Nettle Tree) (Celtis australis) s/o 15 ing specification C (Triple stake)	1 tree



Sheet: 9 of 173

Site Instruction

Tree/Item code	Species/Work required	Quantity
Davy Road (DAVYRO) Coloridge	
- Davy Road (DAVTRO), coleriuge	
SgI/16 (182776) PLOT Planti	Prunus (Flowering Cherry) (Prunus 'Umineko') island ng specification - Other (See comments)	1 tree
SgI/18 (182784) PLOT Planti	Prunus (Flowering Cherry) (Prunus 'Umineko') island ng specification - Other (See comments)	1 tree
SgI/31 (182748) PLOT Planti	Lime (Small Leaved) (Tilia cordata) island ng specification - Other (See comments)	1 tree
SgI/33 (182744) PLOT Planti	Pride of India (Common) (Koelreuteria paniculata) island ng specification - Other (See comments)	1 tree
Dennis Road (DENNI:	S), Abbey	
Sgl/55 (024932) PLB Planti	Lime (Mongolian Hybrid Cv.) (Tilia cordata x mongolica 'Harves' ng specification B (Double stake)	t Gold') o/s 7 1 tree
SgI/74 (024220) PLB Planti	Magnolia (Northern Japanese) (Magnolia kobus) shubbery r/o 6 ng specification B (Double stake)	04/65 Dennis Rd 1 tree
Ditton Fields (DITTC	F), Abbey	
SgI/1 (011600) PLB Planti	Dawn Redwood (Common) (Metasequoia glyptostroboides) o/s 1 ng specification B (Double stake)	1 tree
SgI/6 (011616) PLB Planti	Dawn Redwood (Common) (Metasequoia glyptostroboides) o/s 1 ng specification B (Double stake)	5 1 tree
SgI/17 (011656) PLB Planti	Gleditsia (Honey Locust Cv.) (Gleditsia triacanthos 'Street Keep ng specification B (Double stake)	per') o/s 41 1 tree
SgI/33 (542668) PLB Planti	Dawn Redwood (Common) (Metasequoia glyptostroboides) ng specification B (Double stake)	1 tree
SgI/41 (542664) PLB Planti	Dawn Redwood (Common) (Metasequoia glyptostroboides) ng specification B (Double stake)	1 tree
SgI/62 (542660) PLB Planti	Apple (Crab Cv.) (Malus toringo 'Brouwers Beauty') o/s 50- 52 ng specification B (Double stake)	1 tree



Sheet: 10 of 173

Site Instruction

Tree/Item code Species/Work required	Quantity
Sgl/64 (542672) Maple (Freeman Cv.) (Acer x freemanii 'Autumn Blaze') PLB Planting specification B (Double stake)	1 tree
Sgl/80 (011828) Dawn Redwood (Common) (Metasequoia glyptostroboides) shub PLB Planting specification B (Double stake)	obery o/s 289 1 tree
Sgl/88 (011824) Dawn Redwood (Common) (Metasequoia glyptostroboides) o/s 7 PLB Planting specification B (Double stake)	100 1 tree
Sgl/94 (011880) Dawn Redwood (Common) (Metasequoia glyptostroboides) o/s PLB Planting specification B (Double stake)	118 1 tree
Sgl/132 (542640) Maple (Paperbark) (Acer griseum) PLB Planting specification B (Double stake)	1 tree
Ditton Fields Play Area (DITFPA), Abbey	
Sgl/5 (011968) Holly (Chestnut Leaved) (Ilex castaneifolia) play area PLB Planting specification B (Double stake)	1 tree
SgI/17 (200000) Holly (Chestnut Leaved) (Ilex castaneifolia) PLB Planting specification B (Double stake)	1 tree
SgI/18 (200004) Maple (Freeman Cv.) (Acer x freemanii 'Autumn Blaze') PLB Planting specification B (Double stake)	1 tree
Eastfield (EASTFI), East Chesterton	
Sgl/4 (042012) Sea Buckthorn (Willow Leaved) (Hippophae salicifolia 'Streetwise' PLOT Planting specification - Other (See comments)	') o/s 94/95 1 tree
Edgecombe (EDGECO), Kings Hedges	
Sgl/15 (224532) Prunus (Flowering Cherry) (Prunus 'Tai Haku') PLC Planting specification C (Triple stake)	1 tree
Sgl/18 (224528) Birch (Chinese Red Barked) (Betula albosinensis 'Fascination') PLC Planting specification C (Triple stake)	1 tree
Sgl/59 (224524) Birch (Chinese Red Barked) (Betula albosinensis 'Fascination') PLC Planting specification C (Triple stake)	1 tree



Sheet: 11 of 173

Site Instruction

Tree/Item code Species/Work required	Quantity
SgI/61 (224552) Prunus (Flowering Cherry) (Prunus 'Shimidsu Sakura') PLA Planting specification A (Single stake)	1 tree
SgI/63 (224548) Sweet Gum (Common) (Liquidambar styraciflua) PLA Planting specification A (Single stake)	1 tree
Exeter Close (EXETEC), Trumpington	
SgI/6 (383024) Persian Ironwood (Cv.) (Parrotia persica 'Vanessa') PLOT Planting specification - Other (See comments)	1 tree
Fallowfield (FALLOW), East Chesterton	
Sgl/58 (043916) Apple (Siberian Crab Cv.) (Malus baccata 'Street Parade') o/s 114 stump PLOT Planting specification - Other (See comments) latf r3 trees 2023	1 tree
SgI/64 (043844) Maple (Field Cv.) (Acer campestre 'Louisa Red Shine') PLOT Planting specification - Other (See comments) SPONS Sponsored Tree Planting Specification t4s1677677686DIFRL t4s1677677686DIFRL	1 tree 1 tree
Fanshawe Road (FANSHR), Coleridge	
SgI/7 (183216) Hazel (Turkish) (Corylus colurna) o/s 7-9 PLOT Planting specification - Other (See comments)	1 tree
Sgl/8 (183220) Hazel (Turkish) (Corylus colurna) o/s 10 PLOT Planting specification - Other (See comments)	1 tree
Sgl/57 (183296) Hazel (Turkish) (Corylus colurna) o/s 44 PLOT Planting specification - Other (See comments)	1 tree
Sgl/59 (183300) Hazel (Turkish) (Corylus colurna) o/s 46 PLOT Planting specification - Other (See comments)	1 tree



Cambridge CC

ARBORICULTURAL WORKS ORDER

Sheet: 12 of 173

Site Instruction

Tree/Item code Species/Work required	Quantity
Fen Road (FENROA), East Chesterton	
SgI/2 (046044) Maple (Field Cv.) (Acer campestre 'Louisa Red Shine') PLOT Planting specification - Other (See comments) SPONS Sponsored Tree Planting Specification t4s 1677677359WRF3I t4s 1677677359WRF3I	1 tree 1 tree
SgI/3 (046048) Maple (Field Cv.) (Acer campestre 'Louisa Red Shine') PLOT Planting specification - Other (See comments) SPONS Sponsored Tree Planting Specification t4s 1677678047IQB7O t4s 1677678047IQB7O	1 tree 1 tree
Fendon Road (FENDOR), Queen Ediths	
SgI/5 (323012) Birch (Paper) (Betula papyrifera) o/s 40 RFR Rem - tree for replant Tree to be dug up and replanted. Incorrect species has been planted in this location.	1 tree
Move to Cherry Hinton Hall and dig into sand pit, if new location has not been agreed.	
Leave site flat and tidy, if new tree is not going into pit right away.	
Ferrars Way (FERRAW), Arbury	
SgI/8 (085400) Sweet Gum (Common) (Liquidambar styraciflua) PLB Planting specification B (Double stake)	1 tree
Foster Road (FOSTER), Trumpington	
SgI/4.1 (383414) Maple (Field Cv.) (Acer campestre 'Louisa Red Shine') o/s171 PLOT Planting specification - Other (See comments) pabolo's tree	1 tree
SgI/4.2 (383415) Maple (Field Cv.) (Acer campestre 'Louisa Red Shine') o/s171 PLOT Planting specification - Other (See comments) pabolo's tree	1 tree
Sgl/21 (383484) Maple (Field Cv.) (Acer campestre 'Louisa Red Shine') o/s 133/135 PLB Planting specification B (Double stake) PLOT Planting specification - Other (See comments)	1 tree 1 tree



Sheet: 13 of 173

Site Instruction

Tree/Item code	Species/Work required	Quantity
Fraser Road (FRASE	R), East Chesterton	
SgI/3 (044640) PLOT Planti	Maple (Pere David's) (Acer davidii) s/o 326 Milton Rd ing specification - Other (See comments)	1 tree
Fulbourn Road (FUL	BOR), Cherry Hinton	
Sgl/43 (144700) PLOT Planti	Persian Ironwood (Common) (Parrotia persica) opp 76 ing specification - Other (See comments)	1 tree
Gilbert Close (GILBE	EC), Arbury	
Sgl/39 (085816) PLOT Planti	Prunus (Japanese Cherry Cv.) (Prunus serrulata 'Sunset Boulevard') see ing specification - Other (See comments)	plan 1 tree
Gilbert Road (GILBE	R), Arbury	
SgI/12 (086368) PLOT Planti	Sorbus (Whitebeam Cv.) (Sorbus aria 'Lutescens') s/o 8 Colwyn Close ing specification - Other (See comments)	1 tree
Gisborne Road (GISE	BOR), Coleridge	
SgI/7 (183816) PLOT Planti	Sorbus (Bastard Service Tree) (Sorbus x thuringiaca 'Fastigiata') o/s 24-25ing specification - Other (See comments)	5 1 tree
Golding Road (GOLD	DIR), Coleridge	
SgI/64 (190164) PLOT Planti	Lime (Small Leaved Cv.) (Tilia cordata 'Winter Orange') opp 16 ing specification - Other (See comments)	1 tree
SgI/73 (190184) PLOT Planti	Southern Beech (Rauli) (Nothofagus procera) s/o 26 Radegund Roading specification - Other (See comments)	1 tree



Sheet: 14 of 173

Site Instruction

Tree/Item code	Species/Work required	Quantity
ough Way (GOUGF	HW), Newnham	
SgI/25 (281880)	Prunus (Japanese Cherry Cv.) (Prunus serrulata 'Sunset Bouleva	·
	ring specification B (Double stake)	1 tree
PLOT Plant	ing specification - Other (See comments)	1 tree
SgI/45 (281968)	Prunus (Japanese Cherry Cv.) (Prunus serrulata 'Sunset Bouleva	rd') o/s 50
PLB Plant	ing specification B (Double stake)	1 tree
PLOT Plant	ing specification - Other (See comments)	1 tree
Sgl/51 (281984)	Prunus (Japanese Cherry Cv.) (Prunus serrulata 'Sunset Bouleva	rd') o/s 44
•	ing specification B (Double stake)	1 tree
	ring specification - Other (See comments)	1 tree
SgI/63 (282048)	Prunus (Japanese Cherry Cv.) (Prunus serrulata 'Sunset Bouleva Larchfield	rd') island by
PLB Plant	ing specification B (Double stake)	1 tree
	ing specification - Other (See comments)	1 tree
SgI/162 (544860) PLC Plant	Maple (Trident) (Acer buergerianum) ing specification C (Triple stake)	1 tree
SgI/163 (544864)		
PLC Plant	ing specification C (Triple stake)	1 tree
reenlands (GREEN	II) Oueen Ediths	
SgI/1 (324400) PLOT Plant	Prunus (Flowering Cherry) (Prunus 'Pandora') s/o 10 ing specification - Other (See comments)	1 tree
SgI/6 (324420)	Prunus (Flowering Cherry) (Prunus 'Pandora') s/o 11-17	
PLOT Plant	ing specification - Other (See comments)	1 tree
Irnov Way (CUDN	EW) West Chasterton	
	EW), West Chesterton	
SgI/8 (423696)	Pear (Callery Cv.) (Pyrus calleryana 'Chanticleer') o/s 18 ing specification - Other (See comments)	1 tree
	THE SECOND FROM THE CONTRACTOR OF THE CONTRACTOR	1 11 55



Sheet: 15 of 173

Site Instruction

	Species/Work required	Quantity
Gwydir Street (GW)	(DIS) Patarsfield	
SgI/3 (030202) PLOT Plant	Thorn (Fastigiate Hawthorn) (Crataegus monogyna 'Stricta') ing specification - Other (See comments)	1 tree
	sored Tree Planting Specification t4s1687969960WUKJI	1 tree
t4s1687969960	WUKJI	
Hadleigh Court (HA	DLEC), Abbey	
SgI/8 (024248)	Pride of India (Common) (Koelreuteria paniculata)	
•	ing specification B (Double stake)	1 tree
SgI/10 (034408)	Pride of India (Common) (Koelreuteria paniculata)	
•	ing specification B (Double stake)	1 tree
SgI/14 (024164)	Maple (Paperbark) (Acer griseum) shubbery r/o 4 Brentwood Cl	
PLB Plant	ing specification B (Double stake)	1 tree
SgI/19 (034400)	Magnolia (Northern Japanese) (Magnolia kobus)	
PLB Plant	ing specification B (Double stake)	1 tree
Harris Road (HARRI	R), Arbury	
SgI/2 (087204)		
0 ,	Prunus (Flowering Cherry) (Prunus 'Amanogawa') see plan	
0 ,	Prunus (Flowering Cherry) (Prunus 'Amanogawa') see plan ing specification A (Single stake)	1 tree
PLA Plant Sgl/4 (087288)	Prunus (Flowering Cherry) (Prunus 'Tai Haku') s/o flats	1 tree
PLA Plant Sgl/4 (087288)	ing specification A (Single stake)	1 tree
PLA Plant Sgl/4 (087288) PLC Plant Sgl/5 (087212)	Prunus (Flowering Cherry) (Prunus 'Tai Haku') s/o flats ing specification C (Triple stake) Walnut (Black) (Juglans nigra) see plan	
PLA Plant Sgl/4 (087288) PLC Plant Sgl/5 (087212)	ing specification A (Single stake) Prunus (Flowering Cherry) (Prunus 'Tai Haku') s/o flats ing specification C (Triple stake)	
PLA Plant Sgl/4 (087288) PLC Plant Sgl/5 (087212) PLC Plant Sgl/6 (087228)	Prunus (Flowering Cherry) (Prunus 'Tai Haku') s/o flats ing specification C (Triple stake) Walnut (Black) (Juglans nigra) see plan ing specification C (Triple stake) Magnolia (Galaxy) (Magnolia 'Galaxy') see plan	1 tree
PLA Plant Sgl/4 (087288) PLC Plant Sgl/5 (087212) PLC Plant Sgl/6 (087228)	Prunus (Flowering Cherry) (Prunus 'Tai Haku') s/o flats ing specification C (Triple stake) Walnut (Black) (Juglans nigra) see plan ing specification C (Triple stake)	1 tree
PLA Plant Sgl/4 (087288) PLC Plant Sgl/5 (087212) PLC Plant Sgl/6 (087228)	Prunus (Flowering Cherry) (Prunus 'Tai Haku') s/o flats ing specification C (Triple stake) Walnut (Black) (Juglans nigra) see plan ing specification C (Triple stake) Magnolia (Galaxy) (Magnolia 'Galaxy') see plan	1 tree
PLA Plant Sgl/4 (087288)	Prunus (Flowering Cherry) (Prunus 'Tai Haku') s/o flats ing specification C (Triple stake) Walnut (Black) (Juglans nigra) see plan ing specification C (Triple stake) Magnolia (Galaxy) (Magnolia 'Galaxy') see plan	1 tree
PLA Plant Sgl/4 (087288)	Prunus (Flowering Cherry) (Prunus 'Tai Haku') s/o flats ing specification C (Triple stake) Walnut (Black) (Juglans nigra) see plan ing specification C (Triple stake) Magnolia (Galaxy) (Magnolia 'Galaxy') see plan ing specification C (Triple stake)	1 tree



Sheet: 16 of 173

Site Instruction

Tree/Item code Species/Work required (Quantity
SgI/15 (384624) Hornbeam (Common) (Carpinus betulus) see plan PLOT Planting specification - Other (See comments)	1 tree
Hawkins Road (HAWKIR), Kings Hedges	
SgI/8 (226416) Prunus (Flowering Cherry) (Prunus 'Snow Goose') PLA Planting specification A (Single stake)	1 tree
SgI/9 (226412) Prunus (Flowering Cherry) (Prunus 'Snow Goose') PLA Planting specification A (Single stake)	1 tree
SgI/69 (225452) Lime (Small Leaved Cv.) (Tilia cordata 'Rancho') s/o 1 Haviland Way PLOT Planting specification - Other (See comments)	1 tree
Helen Close (HELENC), Abbey	
SgI/11 (023828) Magnolia (Galaxy) (Magnolia 'Galaxy') s/o 9 Helen Cl PLB Planting specification B (Double stake)	1 tree
Hercules Close (HERCUC), Kings Hedges	
SgI/1 (225800) Pride of India (Common) (Koelreuteria paniculata) o/s 13 Minerva Way PLB Planting specification B (Double stake)	1 tree
Hills Road (HILLSR), Queen Ediths	
SgI/55 (326068) Apple (Unspecified) (Malus species) roundabout PLOT Planting specification - Other (See comments)	1 tree
Hinton Avenue (HINTOA), Queen Ediths	
SgI/31 (326496) Birch (Chinese Red Barked) (Betula albosinensis 'Fascination') o/s 69/71 PLOT Planting specification - Other (See comments)	1 tree



Sheet: 17 of 173

Site Instruction

Item Ref: 02107

Species/Work required Tree/Item code Quantity Histon Road (HISTOR), Castle SqI/24 (087924) Pride of India (Common) (Koelreuteria paniculata) r/o 26 Badminton Close PLB Planting specification B (Double stake) 1 tree PLOT Planting specification - Other (See comments) 1 tree Howard Road (HOWARR), Abbey SgI/81 (015160) Maple (Field Cv.) (Acer campestre 'Louisa Red Shine') o/s 104/106 PLOT Planting specification - Other (See comments) 1 tree Hurrell Road (HURRER), Arbury SqI/5 (088416) Lime (Small Leaved Cv.) (Tilia cordata 'Winter Orange') o/s 35 PLA Planting specification A (Single stake) 1 tree Hurst Park Avenue (HURSTP), West Chesterton Sal/4 (425404) Birch (Chinese Red Barked) (Betula albosinensis 'Fascination') o/s Dalegarth PLOT Planting specification - Other (See comments) 1 tree SqI/22 (425548) Pride of India (Common) (Koelreuteria paniculata) o/s 34 PLOT Planting specification - Other (See comments) 1 tree Birch (Chinese Red Barked) (Betula albosinensis 'Fascination') o/s 54/56 SgI/33 (425528) PLOT Planting specification - Other (See comments) 1 tree Pride of India (Common) (Koelreuteria paniculata) o/s 63/65 SgI/37 (425476) PLOT Planting specification - Other (See comments) 1 tree SqI/47 (425500) Birch (Chinese Red Barked) (Betula albosinensis 'Fascination') o/s 87/89 PLOT Planting specification - Other (See comments) 1 tree Izaak Walton Way (IZAAKW), East Chesterton SqI/10 (046032) Walnut (Common) (Juglans regia) adj 22 PLOT Planting specification - Other (See comments) 1 tree



Sheet: 18 of 173

Site Instruction

Tree/Item code Species/Work required	Quantity
ack Warren Green (JACKWA), Abbey	
SgI/13 (015928) Hop Hornbeam (European) (Ostrya carpinifolia) PLC Planting specification C (Triple stake)	1 tree
ermyn Close (JERMYC), Arbury	
SgI/7 (088624) Magnolia (Northern Japanese) (Magnolia kobus) PLA Planting specification A (Single stake)	1 tree
Sgl/8 (088628) Magnolia (Northern Japanese) (Magnolia kobus) PLA Planting specification A (Single stake)	1 tree
SgI/9 (088632) Magnolia (Northern Japanese) (Magnolia kobus) PLA Planting specification A (Single stake)	1 tree
Sgl/88 (520012) Prunus (Flowering Cherry) (Prunus 'Tai Haku') all the old tree tree.	-
PLOT Planting specification - Other (See comments)	1 tree
Ceates Road (KEATER), Cherry Hinton	
SgI/29 (146916) Alder (Golden) (Alnus incana 'Aurea') o/s 49 PLOT Planting specification - Other (See comments)	1 tree
Kendal Way (KENDAW), East Chesterton	
SgI/12 (046476) Apple (Siberian Crab Cv.) (Malus baccata 'Street Parade') o/s PLOT Planting specification - Other (See comments)	1 tree
(ings Hedges Recreation Ground (KINGSJ), Kings Hedges	
SgI/18 (520876) Hop Hornbeam (European) (Ostrya carpinifolia) PLOT Planting specification - Other (See comments)	1 tree
SgI/24 (520924) Hop Hornbeam (European) (Ostrya carpinifolia) PLOT Planting specification - Other (See comments)	1 tree



Sheet: 19 of 173 Site Instruction

Tree/Item code Species/Work required	Quantity
Sgl/25 (536112) Pine (Bhutan) (Pinus wallichiana) PLB Planting specification B (Double stake)	1 tree
SgI/40 (536108) Sweet Gum (Common) (Liquidambar styraciflua) PLB Planting specification B (Double stake)	1 tree
Sgl/41 (536104) Hazel (Turkish) (Corylus colurna) PLB Planting specification B (Double stake)	1 tree
Sgl/95 (521164) Walnut (Black) (Juglans nigra) PLOT Planting specification - Other (See comments)	1 tree
SgI/98 (521100) ZeIkova (Caucasian Elm) (ZeIkova carpinifolia) RKR Rem - tree and kill root PLB Planting specification B (Double stake)	1 tree 1 tree
SgI/110 (521436) Oak (Hungarian) (Quercus frainetto) PLB Planting specification B (Double stake)	1 tree
SgI/190 (536092) Birch (Chinese Red Barked) (Betula albosinensis 'Fascination') PLB Planting specification B (Double stake)	1 tree
Sgl/191 (536044) Birch (Chinese Red Barked) (Betula albosinensis 'Fascination') PLB Planting specification B (Double stake)	1 tree
Sgl/192 (536096) Birch (Chinese Red Barked) (Betula albosinensis 'Fascination') PLB Planting specification B (Double stake)	1 tree
Sgl/193 (536100) Birch (Chinese Red Barked) (Betula albosinensis 'Fascination') PLB Planting specification B (Double stake)	1 tree
ingsway (KINGSW), Arbury	
SgI/23 (095308) Pine (Bhutan) (Pinus wallichiana) see plan PLB Planting specification B (Double stake)	1 tree
ammas Land (LAMMAN), Newnham	
SgI/107 (542824) Spruce (Serbian) (Picea omorika) PLOT Planting specification - Other (See comments) SPONS Sponsored Tree Planting Specification t4s1686293384F9GUM	1 tree 1 tree



Sheet: 20 of 173

Site Instruction

Tree/Item code Species/Work required	Quantity
Langdale Close (LANGDC), Cherry Hinton	
SgI/20 (147652) Zelkova (Caucasian Elm) (Zelkova carpinifolia) see plan PLOT Planting specification - Other (See comments)	1 tree
Lawrence Way (LAWREW), Kings Hedges	
SgI/26 (228600) Pine (Weymouth) (Pinus strobus) PLB Planting specification B (Double stake)	1 tree
SgI/27 (228604) Pine (Weymouth) (Pinus strobus) PLB Planting specification B (Double stake)	1 tree
Leete Road (LEETER), Cherry Hinton	
Sgl/20 (147848) Alder (Golden) (Alnus incana 'Aurea') o/s 43 PLOT Planting specification - Other (See comments)	1 tree
Leonard Close (LEONAC), Abbey	
Sgl/6 (024952) Pride of India (Common) (Koelreuteria paniculata) o/s 6/7 PLB Planting specification B (Double stake)	1 tree
Leyburn Close (LEYBUC), Cherry Hinton	
Sgl/7 (147284) Apple (Crab Cv.) (Malus x zumi 'Golden Hornet') s/o 14 Leyburn Cl PLB Planting specification B (Double stake) PLOT Planting specification - Other (See comments)	1 tree 1 tree
Leys Avenue (LEYSAV), West Chesterton	
Sgl/5 (426004) Apple (Siberian Crab Cv.) (Malus baccata 'Street Parade') o/s 48/40 PLOT Planting specification - Other (See comments)	1 tree



Sheet: 21 of 173

Site Instruction

Item Ref: 02107

Species/Work required Tree/Item code Quantity Lichfield Road (LICHFS), Coleridge SqI/3 (184604) Prunus (Japanese Cherry Cv.) (Prunus serrulata 'Sunset Boulevard') o/s 7-9 PLOT Planting specification - Other (See comments) 1 tree Prunus (Japanese Cherry Cv.) (Prunus serrulata 'Sunset Boulevard') o/s 26-28 SgI/11 (185428) PLOT Planting specification - Other (See comments) SqI/132 (184952) Prunus (Japanese Cherry Cv.) (Prunus serrulata 'Sunset Boulevard') grass o/s 173/183 PLOT Planting specification - Other (See comments) 1 tree Little St Mary's Church (LITTLT), Market SgI/14 (522924) Davidia (Handkerchief Tree) (Davidia involucrata) PLB Planting specification B (Double stake) 1 tree Sql/23 (522904) Magnolia (Heaven Scent) (Magnolia 'Heaven Scent') PLB Planting specification B (Double stake) 1 tree Luard Close (LUARDC), Queen Ediths Walnut (Common) (Juglans regia) See plan SgI/1 (391600) PLOT Planting specification - Other (See comments) 1 tree Maitland Avenue (MAITLA), East Chesterton Prunus (Flowering Cherry) (Prunus 'Tai Haku') s/o 38-82 SqI/23 (047320) PLB Planting specification B (Double stake) 1 tree SgI/28 (047340) Euodia (Bee Tree) (Euodia hupehensis) r/o 38-82 PLB Planting specification B (Double stake) 1 tree Tulip Tree (Common) (Liriodendron tulipifera) SqI/47 (049828) PLB Planting specification B (Double stake) 1 tree Magnolia (Heaven Scent) (Magnolia 'Heaven Scent') SqI/48 (049832) PLB Planting specification B (Double stake) 1 tree Maple (Paperbark) (Acer griseum) SqI/49 (049836) PLB Planting specification B (Double stake) 1 tree



Sheet: 22 of 173

Site Instruction

Item Ref: 02107

Species/Work required Tree/Item code Quantity SqI/50 (049840) Maple (Paperbark) (Acer griseum) PLB Planting specification B (Double stake) 1 tree Maltsters Way (MALTSX), East Chesterton SgI/6 (047612) Prunus (Flowering Cherry) (Prunus 'Umineko') opp 82/84 PLOT Planting specification - Other (See comments) 1 tree Maple Close (MAPLEC), East Chesterton SqI/3 (047808) Maple (Montpelier) (Acer monspessulanum) o/s 4 PLOT Planting specification - Other (See comments) 1 tree Mere Way (MEREWA), Arbury SqI/20 (089648) Lime (Small Leaved Cv.) (Tilia cordata 'Streetwise') o/s 9 PLOT Planting specification - Other (See comments) 1 tree Midsummer Common (MIDSUD), Market SgI/39 (545428) Poplar (Black) (Populus nigra) PLB Planting specification B (Double stake) install tree guard prior to 1 tree planting SPONS Sponsored Tree Planting Specification t4s1687968650ACSBT 1 tree TGD Tree / Cattle guard required 1 tree t4s1687968650ACSBT i Mill Road Cemetery (MILLRP), Petersfield SgI/179 (524760) Thuja (Western Red Cedar) (Thuja plicata) PLOT Planting specification - Other (See comments) 1 tree SPONS Sponsored Tree Planting Specification t4s1681217240Z78PP 1 tree 1681217240Z78PP



Sheet: 23 of 173

Site Instruction

Tree/Item code Species/Work required	Quantity
Minerva Way (MINERW), Kings Hedges	
willer va way (willverw), Kiriys rieuges	
Sgl/10 (230436) Pride of India (Common) (Koelreuteria paniculata) Open space at start PLB Planting specification B (Double stake)	1 tree
SgI/18 (230612) Maple (Paperbark) (Acer griseum) PLB Planting specification B (Double stake)	1 tree
SgI/19 (230608) Cornus (Flowering Dogwood) (Cornus kousa) PLB Planting specification B (Double stake)	1 tree
Sgl/28 (230616) Hazel (Turkish) (Corylus colurna)	
PLC Planting specification C (Triple stake)	1 tree
NEWP New planting location - yet to be confirmed	1 tree
Sgl/47 (230568) Pride of India (Common) (Koelreuteria paniculata) o/s 153 PLC Planting specification C (Triple stake)	1 tree
Sgl/83 (090308) Prunus (Flowering Cherry) (Prunus 'Pink Shell') o/s 43 PLOT Planting specification - Other (See comments)	1 tree
Montreal Road To Hobart Road (MONTRS), Coleridge	
Sgl/11 (009832) Prunus (Wild Cherry) (Prunus avium) PLOT Planting specification - Other (See comments) latf r3 2023	1 tree
Montreal Square (MONTRT), Romsey	
Sgl/5 (362824) Sweet Gum (Common) (Liquidambar styraciflua) o/s 18 PLOT Planting specification - Other (See comments)	1 tree
Mortlock Avenue (MORTLA), East Chesterton	
Sgl/4 (048012) Prunus (Japanese Cherry Cv.) (Prunus serrulata 'Sunset Boulevard') o/s 2	
PLB Planting specification B (Double stake)	1 tree



Site Instruction

Sheet: 24 of 173

Item Ref:

02107

Tree/Item code Species/Work required	Quantity
SgI/9 (048180) Prunus (Japanese Cherry Cv.) (Prunus serrulata 'Sunset Bo PLA Planting specification A (Single stake)	oulevard') o/s 13/15 1 tree
SgI/14 (048048) Prunus (Japanese Cherry Cv.) (Prunus serrulata 'Sunset PLA Planting specification A (Single stake)	Boulevard') o/s 26 1 tree
SgI/24 (048196) Prunus (Japanese Cherry Cv.) (Prunus serrulata 'Sunset PLB Planting specification B (Double stake)	Boulevard') opp 72 1 tree
SgI/25 (048112) Prunus (Flowering Cherry) (Prunus 'Pink Shell') o/s 72 PLB Planting specification B (Double stake)	1 tree
SgI/41 (048076) Prunus (Flowering Cherry) (Prunus 'Tai Haku') o/s 33 PLB Planting specification B (Double stake)	1 tree
SgI/43 (048140) Euonymus (Spindle Cv.) (Euonymus europaeus 'Red Casc PLC Planting specification C (Triple stake)	ade') adj car park 1 tree
SgI/57 (050600) Prunus (Japanese Cherry Cv.) (Prunus serrulata 'Sunset PLA Planting specification A (Single stake)	Boulevard') o/s 8 1 tree
	T tree
orthfield Avenue (NORTHA), Kings Hedges	Tucc
orthfield Avenue (NORTHA), Kings Hedges Sgl/2 (238676) Sweet Gum Cv. (Cultivar) (Liquidambar sty. 'Slender Silho	puette')
orthfield Avenue (NORTHA), Kings Hedges Sgl/2 (238676) Sweet Gum Cv. (Cultivar) (Liquidambar sty. 'Slender Silho PLA Planting specification A (Single stake) Sgl/16 (230860) Cornus (Cornelian Cherry) (Cornus mas) r/o 27 PLA Planting specification A (Single stake)	ouette') 1 tree 1 tree
orthfield Avenue (NORTHA), Kings Hedges Sgl/2 (238676) Sweet Gum Cv. (Cultivar) (Liquidambar sty. 'Slender Silho PLA Planting specification A (Single stake) Sgl/16 (230860) Cornus (Cornelian Cherry) (Cornus mas) r/o 27 PLA Planting specification A (Single stake) Sgl/30 (231052) Sweet Gum Cv. (Cultivar) (Liquidambar sty. 'Slender Sillon')	ouette') 1 tree 1 tree houette') o/s 51
Sgl/2 (238676) Sweet Gum Cv. (Cultivar) (Liquidambar sty. 'Slender Silho PLA Planting specification A (Single stake) Sgl/16 (230860) Cornus (Cornelian Cherry) (Cornus mas) r/o 27 PLA Planting specification A (Single stake) Sgl/30 (231052) Sweet Gum Cv. (Cultivar) (Liquidambar sty. 'Slender Sill PLA Planting specification A (Single stake) Sgl/51 (238668) Prunus (Flowering Cherry) (Prunus 'Pink Shell')	ouette') 1 tree 1 tree houette') o/s 51 1 tree
orthfield Avenue (NORTHA), Kings Hedges Sgl/2 (238676) Sweet Gum Cv. (Cultivar) (Liquidambar sty. 'Slender Silho PLA Planting specification A (Single stake) Sgl/16 (230860) Cornus (Cornelian Cherry) (Cornus mas) r/o 27 PLA Planting specification A (Single stake) Sgl/30 (231052) Sweet Gum Cv. (Cultivar) (Liquidambar sty. 'Slender Sill PLA Planting specification A (Single stake) Sgl/51 (238668) Prunus (Flowering Cherry) (Prunus 'Pink Shell') PLA Planting specification A (Single stake)	ouette') 1 tree 1 tree houette') o/s 51 1 tree 1 tree



Sheet: 25 of 173

Site Instruction

Item Ref: 02107

Species/Work required Tree/Item code Quantity Nuffield Road (NUFFIR), East Chesterton SqI/24 (546004) Maple (Caucasian) (Acer cappadocicum) opp 1 Pippin Drive PLA Planting specification A (Single stake) 1 tree Orchard Avenue (ORCHAA), West Chesterton SqI/8 (427504) Birch (Chinese Red Barked) (Betula albosinensis 'Fascination') o/s 6 PLOT Planting specification - Other (See comments) 1 tree Oxford Road (OXFORR), Castle Elm (Hybrid Cv.) (Ulmus 'New Horizon') SgI/1 (941000) PLA Planting specification A (Single stake) 1 tree SPONS Sponsored Tree Planting Specification t4s1679653977AVFX8 1 tree the residents of oxford road would like to plant trees in these planters t4s1679653977AVFX8 Elm (Hybrid Cv.) (Ulmus 'New Horizon') SqI/2 (941004) PLA Planting specification A (Single stake) 1 tree SPONS Sponsored Tree Planting Specification t4s1679655244I1FAN 1 tree the residents of oxford road would like to plant trees in these planters t4s1679655244I1FAN Paget Road (PAGETR), Trumpington Sorbus (Swedish Whitebeam Cv.) (Sorbus x intermedia 'Brouwers') o/s 103 SqI/27 (386904) PLOT Planting specification - Other (See comments) 1 tree Pavilion Court (PAVILC), Kings Hedges SgI/9 (239028) Cornus (Flowering Dogwood) (Cornus kousa) o/s 2-5 PLB Planting specification B (Double stake) 1 tree



Sheet: 26 of 173

Site Instruction

Item Ref: 02107

Tree/Item code Species/Work required Quantity Pearce Close (PEARCC), Newnham Persian Ironwood (Cv.) (Parrotia persica 'Vanessa') s/o 4 Gough Way SgI/3 (282804) PLB Planting specification B (Double stake) 1 tree PLOT Planting specification - Other (See comments) 1 tree Perne Road (PERNER), Coleridge Lime (Small Leaved Cv.) (Tilia cordata 'Roelvo') o/s 184 SgI/71 (186136) PLOT Planting specification - Other (See comments) 1 tree Perse Way (PERSEW), Arbury SgI/11 (091088) Prunus (Japanese Cherry Cv.) (Prunus serrulata 'Kanzan') perse way near outside no. 30-44 PLOT Planting specification - Other (See comments) 1 tree Magnolia (Galaxy) (Magnolia 'Galaxy') s/o 64 Roseford Road SgI/31 (090800) PLB Planting specification B (Double stake) 1 tree Porson Road (PORSOR), Trumpington Persian Ironwood (Cv.) (Parrotia persica 'Vanessa') o/s 36 SqI/5 (387412) na specification B (Double stake) 1 +roo DLD DIA

PLB Planting specification B (Double stake) PLOT Planting specification - Other (See comments)	1 tree 1 tree
SgI/35 (387528) Persian Ironwood (Cv.) (Parrotia persica 'Vanessa') o/s Denis Wilson Crt PLB Planting specification B (Double stake) PLOT Planting specification - Other (See comments)	1 tree 1 tree
Sgl/38 (387540) Persian Ironwood (Cv.) (Parrotia persica 'Vanessa') o/s 7 PLB Planting specification B (Double stake) PLOT Planting specification - Other (See comments)	1 tree 1 tree
SgI/46 (387572) Lime (Large Leaf) (Tilia platyphyllos) Northern corner of Porson Rd at PLOT Planting specification - Other (See comments)	1 tree



Cambridge CC

ARBORICULTURAL WORKS ORDER

Sheet: 27 of 173

Site Instruction

Tree/Item code	Species/Work required	Quantity
outing Mally (DODT)		
ortico Walk (PORTI	iv), kings Heages	
Sgl/10 (239216) PLB Planti	Magnolia (Northern Japanese) (Magnolia kobus) o/s 23 Roman Courts ing specification B (Double stake)	1 tree
SgI/11 (239220) PLB Planti	Magnolia (Galaxy) (Magnolia 'Galaxy') o/s 2-5 Pavilion Courting specification B (Double stake)	1 tree
riory Road (PRIORF	R), Abbey	
SgI/9 (019064)	Sweet Gum Cv. (Cultivar) (Liquidambar styraciflua 'Worplesdon') BARNW PRIORY	/ELL
	ng specification - Other (See comments)	1 tree
SPONS Spons	ored Tree Planting Specification t4s1681672085MTOVU	1 tree
t4s1681672085I	MTOVU	
ueen Ediths Way (Sgl/63 (328356) PLB Planti	QUEENE), Queen Ediths Persian Ironwood (Cv.) (Parrotia persica 'Vanessa') o/s 130 ing specification B (Double stake) ing specification - Other (See comments)	1 tree 1 tree
ueen Ediths Way (Sgl/63 (328356) PLB Planti PLOT Planti Sgl/68 (328372)	QUEENE), Queen Ediths Persian Ironwood (Cv.) (Parrotia persica 'Vanessa') o/s 130 ing specification B (Double stake) ing specification - Other (See comments) Birch (Chinese Red Barked) (Betula albosinensis 'Fascination') o/s 124	1 tree
ueen Ediths Way (Sgl/63 (328356) PLB Planti PLOT Planti Sgl/68 (328372) PLB Planti	QUEENE), Queen Ediths Persian Ironwood (Cv.) (Parrotia persica 'Vanessa') o/s 130 ing specification B (Double stake) ing specification - Other (See comments) Birch (Chinese Red Barked) (Betula albosinensis 'Fascination') o/s 124 ing specification B (Double stake)	1 tree
ueen Ediths Way (Sgl/63 (328356) PLB Planti PLOT Planti Sgl/68 (328372) PLB Planti	QUEENE), Queen Ediths Persian Ironwood (Cv.) (Parrotia persica 'Vanessa') o/s 130 ing specification B (Double stake) ing specification - Other (See comments) Birch (Chinese Red Barked) (Betula albosinensis 'Fascination') o/s 124	1 tree
ueen Ediths Way (Sgl/63 (328356) PLB Planti PLOT Planti Sgl/68 (328372) PLB Planti PLOT Planti	QUEENE), Queen Ediths Persian Ironwood (Cv.) (Parrotia persica 'Vanessa') o/s 130 ing specification B (Double stake) ing specification - Other (See comments) Birch (Chinese Red Barked) (Betula albosinensis 'Fascination') o/s 124 ing specification B (Double stake) ing specification - Other (See comments) Thorn (Midland Hawthorn) (Crataegus laevigata) o/s 64	1 tree
ueen Ediths Way (Sgl/63 (328356) PLB Planti PLOT Planti Sgl/68 (328372) PLB Planti PLOT Planti Sgl/83 (328444) PLB Planti	OUEENE), Queen Ediths Persian Ironwood (Cv.) (Parrotia persica 'Vanessa') o/s 130 ing specification B (Double stake) ing specification - Other (See comments) Birch (Chinese Red Barked) (Betula albosinensis 'Fascination') o/s 124 ing specification B (Double stake) ing specification - Other (See comments) Thorn (Midland Hawthorn) (Crataegus laevigata) o/s 64 ing specification B (Double stake)	1 tree 1 tree 1 tree
ueen Ediths Way (Sgl/63 (328356) PLB Planti PLOT Planti Sgl/68 (328372) PLB Planti PLOT Planti Sgl/83 (328444) PLB Planti	QUEENE), Queen Ediths Persian Ironwood (Cv.) (Parrotia persica 'Vanessa') o/s 130 ing specification B (Double stake) ing specification - Other (See comments) Birch (Chinese Red Barked) (Betula albosinensis 'Fascination') o/s 124 ing specification B (Double stake) ing specification - Other (See comments) Thorn (Midland Hawthorn) (Crataegus laevigata) o/s 64	1 tree 1 tree 1 tree
ueen Ediths Way (Sgl/63 (328356) PLB Planti PLOT Planti Sgl/68 (328372) PLB Planti PLOT Planti Sgl/83 (328444) PLB Planti	OUEENE), Queen Ediths Persian Ironwood (Cv.) (Parrotia persica 'Vanessa') o/s 130 ing specification B (Double stake) ing specification - Other (See comments) Birch (Chinese Red Barked) (Betula albosinensis 'Fascination') o/s 124 ing specification B (Double stake) ing specification - Other (See comments) Thorn (Midland Hawthorn) (Crataegus laevigata) o/s 64 ing specification B (Double stake) ing specification - Other (See comments)	1 tree 1 tree 1 tree



Sheet: 28 of 173

Item Ref: 02107

Site Instruction

Tree/Item code Species/Work required	Quantity
Radegund Road (RADEGR), Coleridge	
Sgl/39 (186736) Birch (Chinese Red Barked) (Betula albosinensis 'Fascination') o/s 5 PLOT Planting specification - Other (See comments)	1 tree
Redfern Close (REDFED), Arbury	
Sgl/33 (091692) Sorbus (Bastard Service Tree) (Sorbus x thuringiaca 'Fastigiata') o/s 6 PLOT Planting specification - Other (See comments) SPONS Sponsored Tree Planting Specification t4s1691695803FZD68 t4s1691695803FZD68	1 tree 1 tree
Robert May Close (ROBERM), Coleridge	
Sgl/4 (189644) Prunus (Japanese Cherry Cv.) (Prunus serrulata 'Sunset Boulevard') o/s 18 PLOT Planting specification - Other (See comments)	1 tree
Roseford Road (ROSEFR), Arbury	
SgI/24 (092280) Celtis (Nettle Tree) (Celtis australis) o/s 65 PLB Planting specification B (Double stake)	1 tree
SgI/32 (092312) Celtis (Nettle Tree) (Celtis australis) o/s 73-75 PLB Planting specification B (Double stake)	1 tree
Rustat Road (RUSTAR), Coleridge	
Sgl/6 (187020) Sorbus (Swedish Whitebeam) (Sorbus x intermedia) o/s 42 PLOT Planting specification - Other (See comments)	1 tree
Sgl/35 (187144) Ginkgo (Maidenhair Tree) (Ginkgo biloba) s/o no.2 william smith cls PLOT Planting specification - Other (See comments)	1 tree



Sheet: 29 of 173

Site Instruction

Tree/Item code	Species/Work required	Quantity
Seymour Street (SE)	YMOS), Romsey	
SgI/58 (364384)	Birch (Chinese Red Barked) (Betula albosinensis 'Fascination') o/s 73 ng specification - Other (See comments)	1 tree
Sidney Farm Road (SIDNEF), Cherry Hinton	
SgI/3 (151408) PLOT Planti	Maple (Field) (Acer campestre) s/o 101 Mill End Rd ng specification - Other (See comments)	1 tree
Silverwood Close (S	ILVEC), Abbey	
SgI/36 (020700) PLOT Planti	Apple (Siberian Crab Cv.) (Malus baccata 'Street Parade') OS 64 ng specification - Other (See comments)	1 tree
St Albans Road (STA	LBA), Arbury	
SgI/56 (093016) PLA Planti	Maple (Trident) (Acer buergerianum) opp Verulam Way ng specification A (Single stake)	1 tree
St Thomas's Square	(STTHON), Coleridge	
SgI/2 (187804) PLOT Planti	Prunus (Japanese Cherry Cv.) (Prunus serrulata 'Sunset Boulevard') o/s ng specification - Other (See comments)	1-3 1 tree
Sgl/3 (187808) PLOT Planti	Prunus (Japanese Cherry Cv.) (Prunus serrulata 'Sunset Boulevard') o/s ng specification - Other (See comments)	5-7 1 tree
SgI/4 (187812) PLOT Planti	Prunus (Japanese Cherry Cv.) (Prunus serrulata 'Sunset Boulevard') o/s ng specification - Other (See comments)	9-11 1 tree
SgI/36 (187920) PLOT Planti	Prunus (Japanese Cherry Cv.) (Prunus serrulata 'Sunset Boulevard') o/ng specification - Other (See comments)	s 117 -119 1 tree
SgI/38 (187928) PLOT Planti	Prunus (Japanese Cherry Cv.) (Prunus serrulata 'Sunset Boulevard') o/ng specification - Other (See comments)	s 125-127 1 tree
Sgl/46 (187948) PLOT Planti	Birch (Chinese Red Barked) (Betula albosinensis 'Fascination') s/o Brading specification - Other (See comments)	condale 1 tree



Sheet: 30 of 173

Item Ref: 02107

Site Instruction

Tree/Item code Species/Work required	Quantity
Stourbridge Grove (STOURG), Romsey	
Sgl/21 (364856) Pear (Callery Cv.) (Pyrus calleryana 'Chanticleer') o/s 39 PLOT Planting specification - Other (See comments)	1 tree
Sgl/31 (364880) Pear (Callery Cv.) (Pyrus calleryana 'Chanticleer') o/s 51 PLOT Planting specification - Other (See comments)	1 tree
Thorpe Way (THORPX), Abbey	
Sgl/18 (034200) Sweet Gum Cv. (Cultivar) (Liquidambar sty. 'Slender Silhouette') PLB Planting specification B (Double stake)	1 tree
Thorpe Way Play Area (THORPY), Abbey	
Sgl/30 (840008) Zelkova (Caucasian Elm) (Zelkova carpinifolia) PLB Planting specification B (Double stake)	1 tree
Sgl/33 (840012) Zelkova (Caucasian Elm) (Zelkova carpinifolia) PLB Planting specification B (Double stake)	1 tree
Sgl/38 (840016) Zelkova (Caucasian Elm) (Zelkova carpinifolia) PLB Planting specification B (Double stake)	1 tree
SgI/43 (535256) Pine (Black) (Pinus nigra) PLC Planting specification C (Triple stake)	1 tree
Tredegar Close (TREDEC), Kings Hedges	
Sgl/9 (233104) Persian Ironwood (Cv.) (Parrotia persica 'Vanessa') PLC Planting specification C (Triple stake)	1 tree
SgI/18 (233100) Persian Ironwood (Cv.) (Parrotia persica 'Vanessa') PLC Planting specification C (Triple stake)	1 tree



Sheet: 31 of 173

Site Instruction

Tree/Item code Species/Work required	Quantity
Trevone Place (TREVOP), Coleridge	
Sgl/17 (189036) Prunus (Wild Cherry) (Prunus avium) green space o/s 17-18 PLOT Planting specification - Other (See comments)	1 tree
Trumpington Recreation Ground (TRUMPV), Trumpington	
Sgl/113 (760000) Sorbus (Wild Service Tree) (Sorbus torminalis) Dead SPONS Sponsored Tree Planting Specification t4s1676809778R4PP7 t4s1676809778R4PP7	1 tree
Turpyn Court (TURPYC), Kings Hedges	
SgI/4 (240076) Persian Ironwood (Cv.) (Parrotia persica 'Vanessa') PLC Planting specification C (Triple stake)	1 tree
SgI/13 (240080) Persian Ironwood (Cv.) (Parrotia persica 'Vanessa') PLC Planting specification C (Triple stake)	1 tree
SgI/20 (240028) Sweet Gum (Common) (Liquidambar styraciflua) see plan PLC Planting specification C (Triple stake) plant slightly east of the stump	1 tree
SgI/24 (240084) Maple (Paperbark) (Acer griseum) PLC Planting specification C (Triple stake)	1 tree
SgI/25 (240088) Pride of India (Common) (Koelreuteria paniculata) PLC Planting specification C (Triple stake)	1 tree
Vinery Road (VINERR), Romsey	
SgI/4 (365620) Lime (Small Leaved Cv.) (Tilia cordata 'Winter Orange') o/s 162-164 PLOT Planting specification - Other (See comments)	1 tree
Wadloes Road (WADLOR), Abbey	
SgI/5 (022220) Prunus (Japanese Cherry Cv.) (Prunus serrulata 'Sunset Boulevard') o/s 21 PLOT Planting specification - Other (See comments)	1 tree



Sheet: 32 of 173

Site Instruction

Tree/Item code Species/Work required	Quantity
Wagstaff Close (WAGSTC), Kings Hedges	
SgI/1 (228804) Hop Hornbeam (European) (Ostrya carpinifolia) green r/o 7 PLOT Planting specification - Other (See comments)	1 tree
Walpole Road (WALPOR), Cherry Hinton	
SgI/171 (153360) Amelanchier (Serviceberry) (Amelanchier laevis) r/o 138-140 PLOT Planting specification - Other (See comments)	1 tree
Warren Road (WARRER), East Chesterton	
SgI/2 (050448) Maple (Amur) (Acer ginnala) o/s 3 PLOT Planting specification - Other (See comments) SPONS Sponsored Tree Planting Specification t4s1683882236UCEKR 1683882236UCEKR	1 tree 1 tree
Winchmore Drive (WINCHD), Trumpington	
SgI/3 (389808) Maple (Field) (Acer campestre) See plan PLOT Planting specification - Other (See comments)	1 tree
Windsor Road (WINDSR), Castle	
SgI/32 (125516) Sorbus (Whitebeam Cv.) (Sorbus aria 'Lutescens') o/s 52 PLB Planting specification B (Double stake) PLOT Planting specification - Other (See comments)	1 tree 1 tree
Wingate Close (WINGAC), Trumpington	
SgI/4 (392208) Hop Hornbeam (European) (Ostrya carpinifolia) See plan PLOT Planting specification - Other (See comments)	1 tree



Sheet: 33 of 173

Site Instruction

Tree/Item code Species/Work required	Quantity
Wingate Way (WINGAW), Trumpington	
SgI/15 (390040) Maple (Montpelier) (Acer monspessulanum) o/s 24	
PLB Planting specification B (Double stake) PLOT Planting specification - Other (See comments)	1 tree 1 tree
Sgl/22 (390064) Maple (Montpelier) (Acer monspessulanum) o/s 22 PLB Planting specification B (Double stake)	1 tree
PLOT Planting specification - Other (See comments)	1 tree
Sgl/29 (390076) Magnolia (Galaxy) (Magnolia 'Galaxy') o/s 16	
PLB Planting specification B (Double stake) replant in centre of green space	1 tree
PLOT Planting specification - Other (See comments)	1 tree
Sgl/41 (390116) Magnolia (Galaxy) (Magnolia 'Galaxy') o/s 2	
PLB Planting specification B (Double stake)	1 tree
PLOT Planting specification - Other (See comments)	1 tree
Woodhouse Way (WOODHX), Kings Hedges	
SgI/6 (241072) ZeIkova (Keyaki Cv.) (ZeIkova serrata 'Green Vase') see plan PLC Planting specification C (Triple stake)	1 tree
SgI/7 (241028) ZeIkova (Keyaki Cv.) (ZeIkova serrata 'Green Vase') see plan PLC Planting specification C (Triple stake)	1 tree
Sgl/12 (241080) Zelkova (Keyaki Cv.) (Zelkova serrata 'Green Vase') see plan PLC Planting specification C (Triple stake)	1 tree
SgI/14 (241076) Zelkova (Keyaki Cv.) (Zelkova serrata 'Green Vase') see plan PLC Planting specification C (Triple stake)	1 tree
Wulfstan Way (WULFSW), Queen Ediths	
SgI/49 (330624) Thorn (Cockspur) (Crataegus crus-galli) s/o 76	
PLC Planting specification C (Triple stake) PLOT Planting specification - Other (See comments)	1 tree 1 tree
- 12	
Sgl/102 (330264) Thorn (Broad Leaved Cockspur) (Crataegus x prunifolia) o/s 16	1 trop
PLOT Planting specification - Other (See comments)	1 tree



Cambridge CC ARBORICULTURAL WORKS ORDER

Sheet: 34 of 173

Item Ref: 02107

Site Instruction

Tree/Item code Species/Work required Quantity Wynford Way (WYNFOW), Kings Hedges SqI/8 (234052) Sweet Gum (Common) (Liquidambar styraciflua) o/s 2 PLA Planting specification A (Single stake) 1 tree Magnolia (Northern Japanese) (Magnolia kobus) o/s 2 SgI/12 (234048) PLA Planting specification A (Single stake) 1 tree SgI/14 (234056) Prunus (Japanese Cherry Cv.) (Prunus serrulata 'Sunset Boulevard') wynford way front of 1 PLA Planting specification A (Single stake) 1 tree SgI/15 (234028) Persian Ironwood (Cv.) (Parrotia persica 'Vanessa') o/s 2 PLOT Planting specification - Other (See comments) 1 tree Schedule item analysis :-**RFR** Rem - tree for replant 2 trees **RKR** Rem - tree and kill root 1 tree

Contractor:

This schedule is a combination of the following individual planting schedules: 2099; 2098; 2089; 2083; 2079; 2076; 2068; 2038

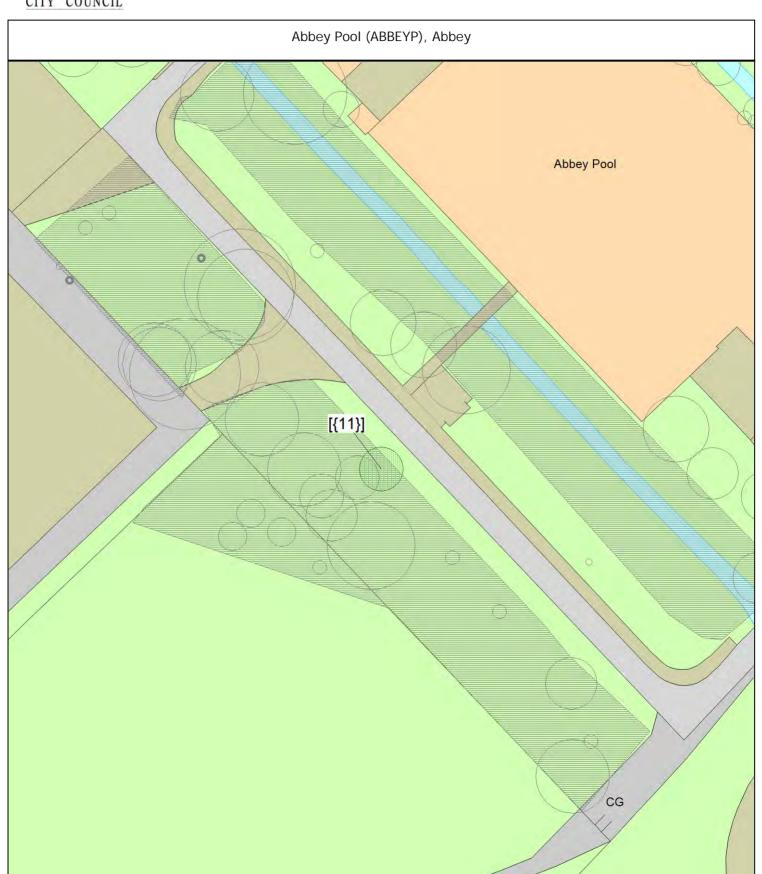
Issued by:

Matthew Magrath



Sheet: 35 of 173

Item Ref: 02107





Sheet: 36 of 173



This map is reproduced from Ordnance Survey material with the permission of Her Majesty's Stationery Office (c) Crown copyright.
Unauthorised reproduction infringes Crown copyright and may lead to prosecution or civil proceedings." Cambridge City Council (Licence No. 100019730) 2006.



Sheet: 37 of 173



This map is reproduced from Ordnance Survey material with the permission of Her Majesty's Stationery Office (c) Crown copyright.

Unauthorised reproduction infringes Crown copyright and may lead to prosecution or civil proceedings." Cambridge City Council (Licence No. 100019730) 2006.



Sheet: 38 of 173



This map is reproduced from Ordnance Survey material with the permission of Her Majesty's Stationery Office (c) Crown copyright.
Unauthorised reproduction infringes Crown copyright and may lead to prosecution or civil proceedings." Cambridge City Council (Licence No. 100019730) 2006.



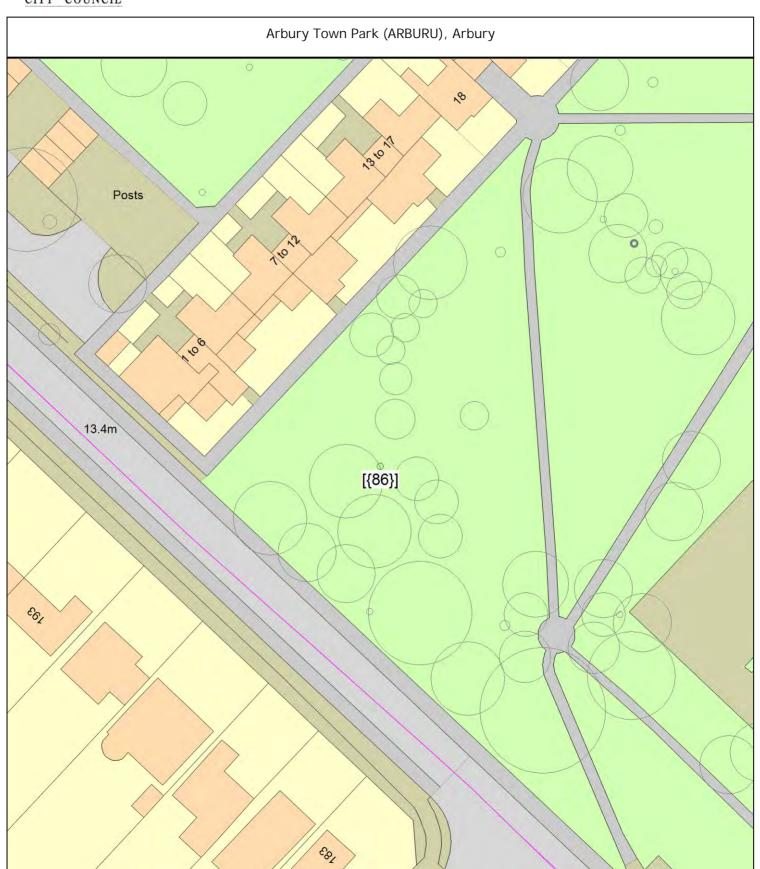
Sheet: 39 of 173

Item Ref: 02107





Sheet: 40 of 173



This map is reproduced from Ordnance Survey material with the permission of Her Majesty's Stationery Office (c) Crown copyright.
Unauthorised reproduction infringes Crown copyright and may lead to prosecution or civil proceedings." Cambridge City Council (Licence No. 100019730) 2006.



Sheet: 41 of 173

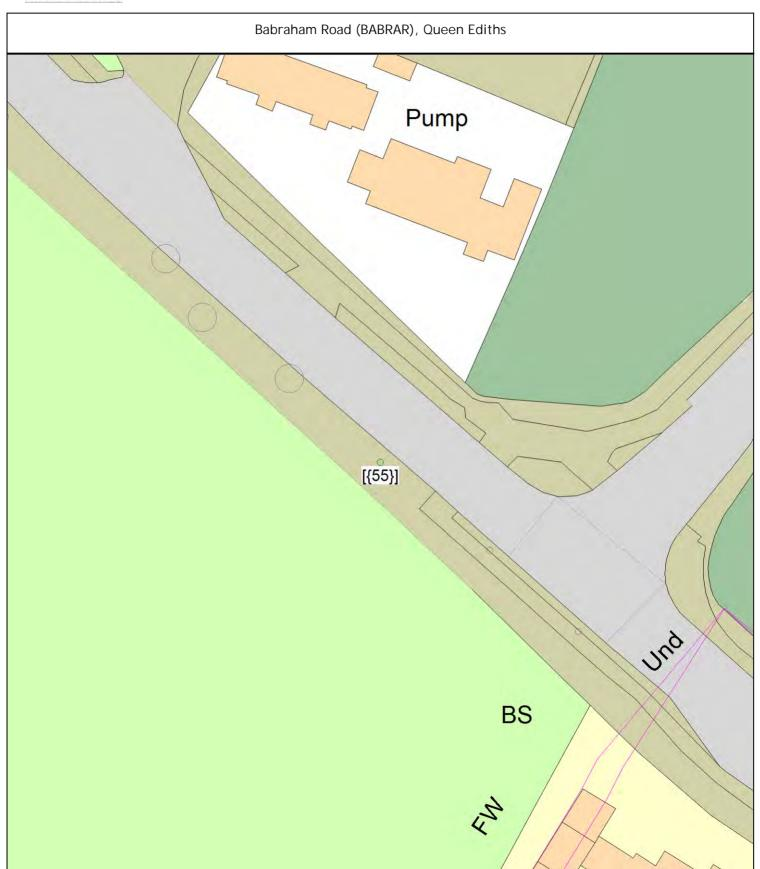


This map is reproduced from Ordnance Survey material with the permission of Her Majesty's Stationery Office (c) Crown copyright.
Unauthorised reproduction infringes Crown copyright and may lead to prosecution or civil proceedings." Cambridge City Council (Licence No. 100019730) 2006.



Sheet: 42 of 173

Item Ref: 02107





Sheet: 43 of 173



This map is reproduced from Ordnance Survey material with the permission of Her Majesty's Stationery Office (c) Crown copyright.
Unauthorised reproduction infringes Crown copyright and may lead to prosecution or civil proceedings." Cambridge City Council (Licence No. 100019730) 2006.



Sheet: 44 of 173



This map is reproduced from Ordnance Survey material with the permission of Her Majesty's Stationery Office (c) Crown copyright.
Unauthorised reproduction infringes Crown copyright and may lead to prosecution or civil proceedings." Cambridge City Council (Licence No. 100019730) 2006.



Sheet: 45 of 173



This map is reproduced from Ordnance Survey material with the permission of Her Majesty's Stationery Office (c) Crown copyright.
Unauthorised reproduction infringes Crown copyright and may lead to prosecution or civil proceedings." Cambridge City Council (Licence No. 100019730) 2006.



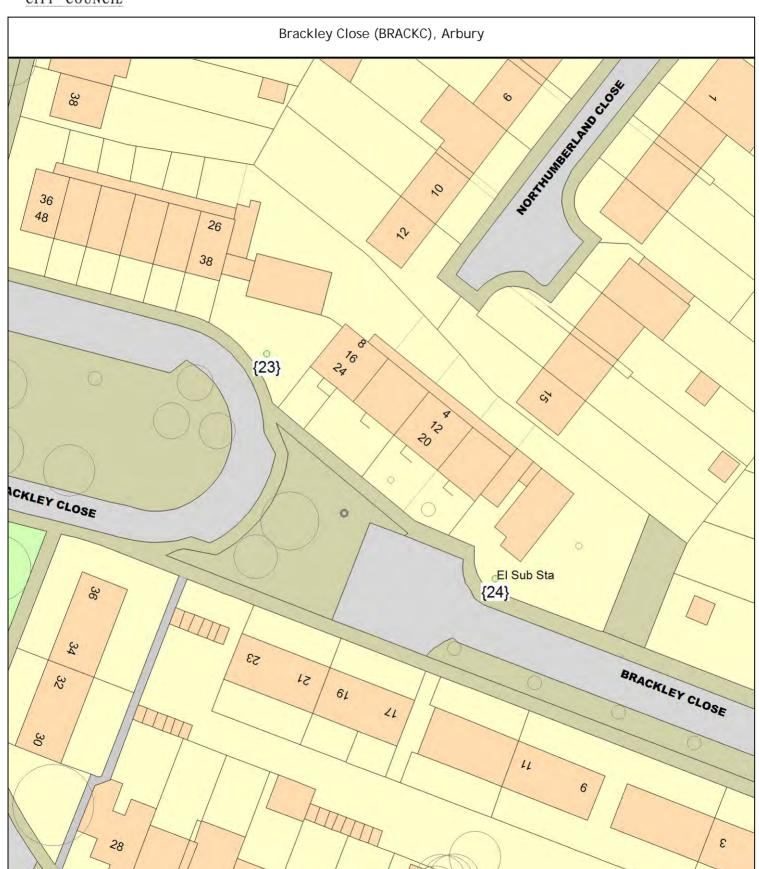
Sheet: 46 of 173

Item Ref: 02107





Sheet: 47 of 173



This map is reproduced from Ordnance Survey material with the permission of Her Majesty's Stationery Office (c) Crown copyright.

Unauthorised reproduction infringes Crown copyright and may lead to prosecution or civil proceedings." Cambridge City Council (Licence No. 100019730) 2006.



Sheet: 48 of 173



This map is reproduced from Ordnance Survey material with the permission of Her Majesty's Stationery Office (c) Crown copyright.
Unauthorised reproduction infringes Crown copyright and may lead to prosecution or civil proceedings." Cambridge City Council (Licence No. 100019730) 2006.



Sheet: 49 of 173



This map is reproduced from Ordnance Survey material with the permission of Her Majesty's Stationery Office (c) Crown copyright.
Unauthorised reproduction infringes Crown copyright and may lead to prosecution or civil proceedings." Cambridge City Council (Licence No. 100019730) 2006.



Sheet: 50 of 173



This map is reproduced from Ordnance Survey material with the permission of Her Majesty's Stationery Office (c) Crown copyright.
Unauthorised reproduction infringes Crown copyright and may lead to prosecution or civil proceedings." Cambridge City Council (Licence No. 100019730) 2006.



Sheet: 51 of 173

Item Ref: 02107

Budleigh Close (BUDLEC), Romsey 98 97a 97 99 3 [{1}] ice 9.8m CR 9 BUDLEIGH CLOSE ED Bdy 15 56 54 35 30 28 TEYNHAM CLOSE



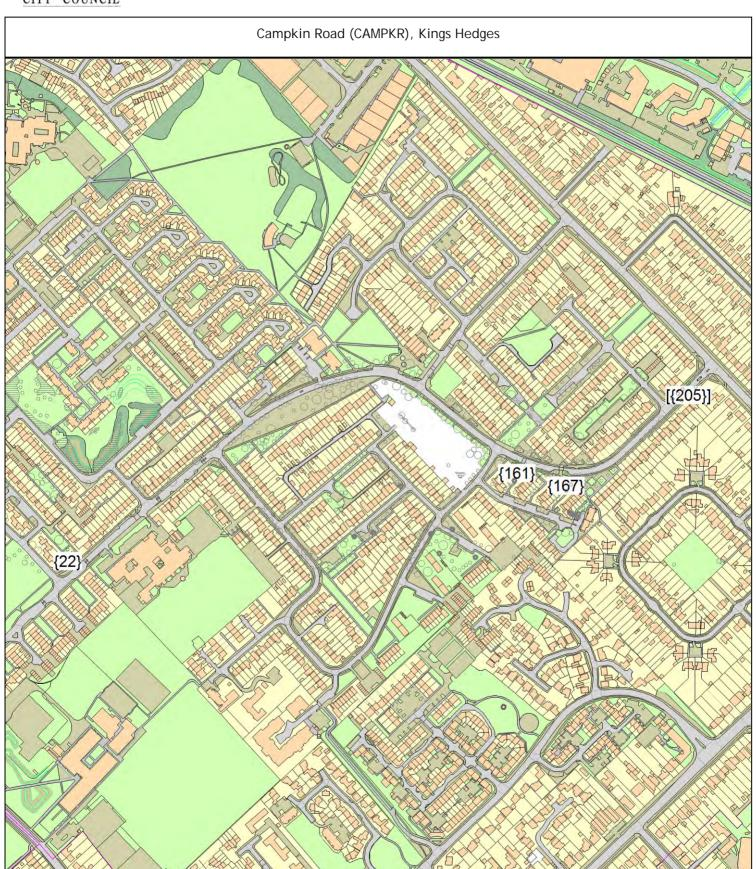
Sheet: 52 of 173

Item Ref: 02107





Sheet: 53 of 173



This map is reproduced from Ordnance Survey material with the permission of Her Majesty's Stationery Office (c) Crown copyright.

Unauthorised reproduction infringes Crown copyright and may lead to prosecution or civil proceedings." Cambridge City Council (Licence No. 100019730) 2006.



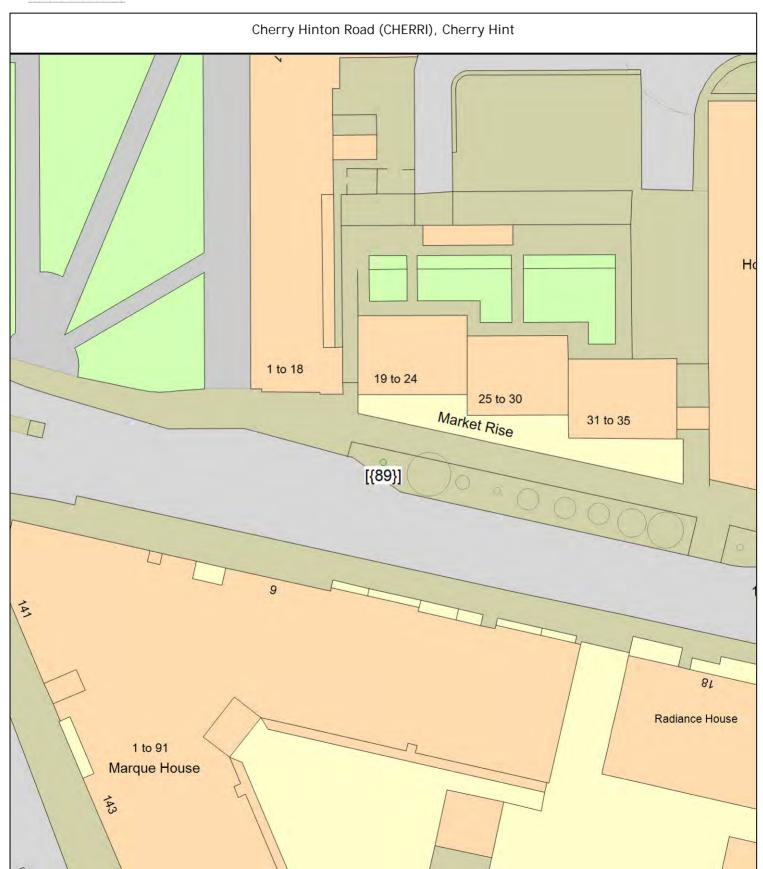
Sheet: 54 of 173



This map is reproduced from Ordnance Survey material with the permission of Her Majesty's Stationery Office (c) Crown copyright.
Unauthorised reproduction infringes Crown copyright and may lead to prosecution or civil proceedings." Cambridge City Council (Licence No. 100019730) 2006.



Sheet: 55 of 173



This map is reproduced from Ordnance Survey material with the permission of Her Majesty's Stationery Office (c) Crown copyright.
Unauthorised reproduction infringes Crown copyright and may lead to prosecution or civil proceedings." Cambridge City Council (Licence No. 100019730) 2006.



Sheet: 56 of 173

Item Ref: 02107





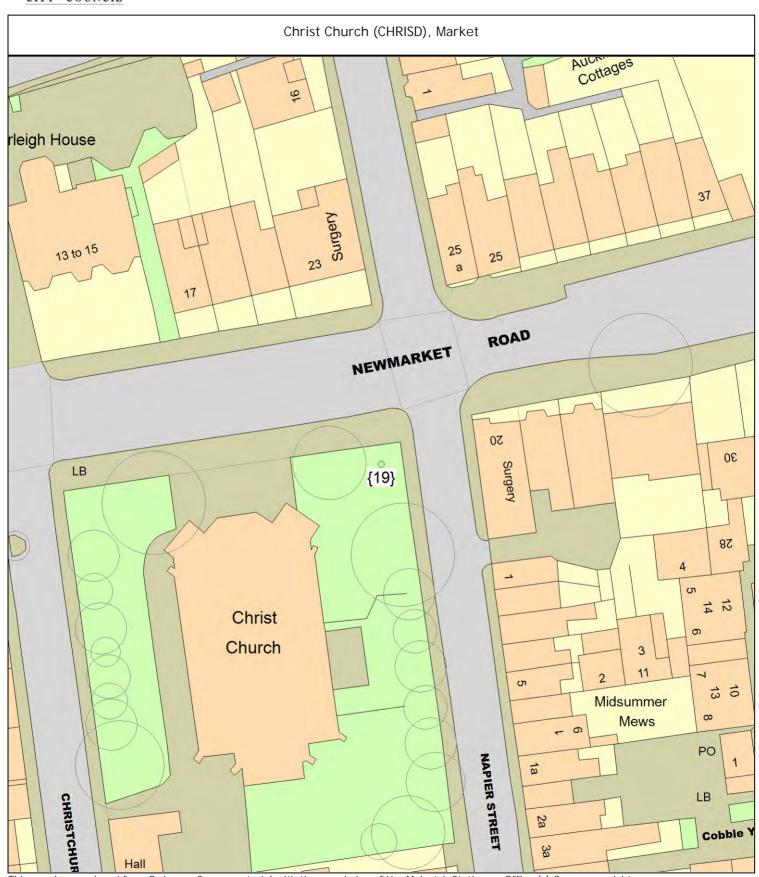
Sheet: 57 of 173



This map is reproduced from Ordnance Survey material with the permission of Her Majesty's Stationery Office (c) Crown copyright.
Unauthorised reproduction infringes Crown copyright and may lead to prosecution or civil proceedings." Cambridge City Council (Licence No. 100019730) 2006.



Sheet: 58 of 173



This map is reproduced from Ordnance Survey material with the permission of Her Majesty's Stationery Office (c) Crown copyright.

Unauthorised reproduction infringes Crown copyright and may lead to prosecution or civil proceedings." Cambridge City Council (Licence No. 100019730) 2006.



Sheet: 59 of 173



This map is reproduced from Ordnance Survey material with the permission of Her Majesty's Stationery Office (c) Crown copyright.
Unauthorised reproduction infringes Crown copyright and may lead to prosecution or civil proceedings." Cambridge City Council (Licence No. 100019730) 2006.



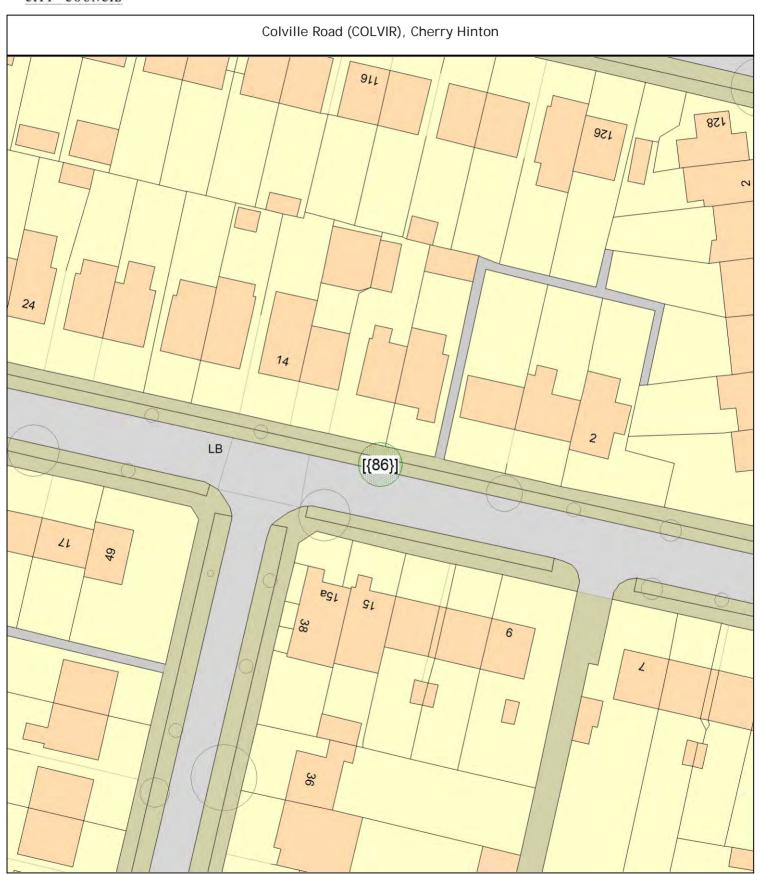
Sheet: 60 of 173

Item Ref: 02107





Sheet: 61 of 173



This map is reproduced from Ordnance Survey material with the permission of Her Majesty's Stationery Office (c) Crown copyright.
Unauthorised reproduction infringes Crown copyright and may lead to prosecution or civil proceedings." Cambridge City Council (Licence No. 100019730) 2006.



Sheet: 62 of 173



This map is reproduced from Ordnance Survey material with the permission of Her Majesty's Stationery Office (c) Crown copyright.

Unauthorised reproduction infringes Crown copyright and may lead to prosecution or civil proceedings." Cambridge City Council (Licence No. 100019730) 2006.



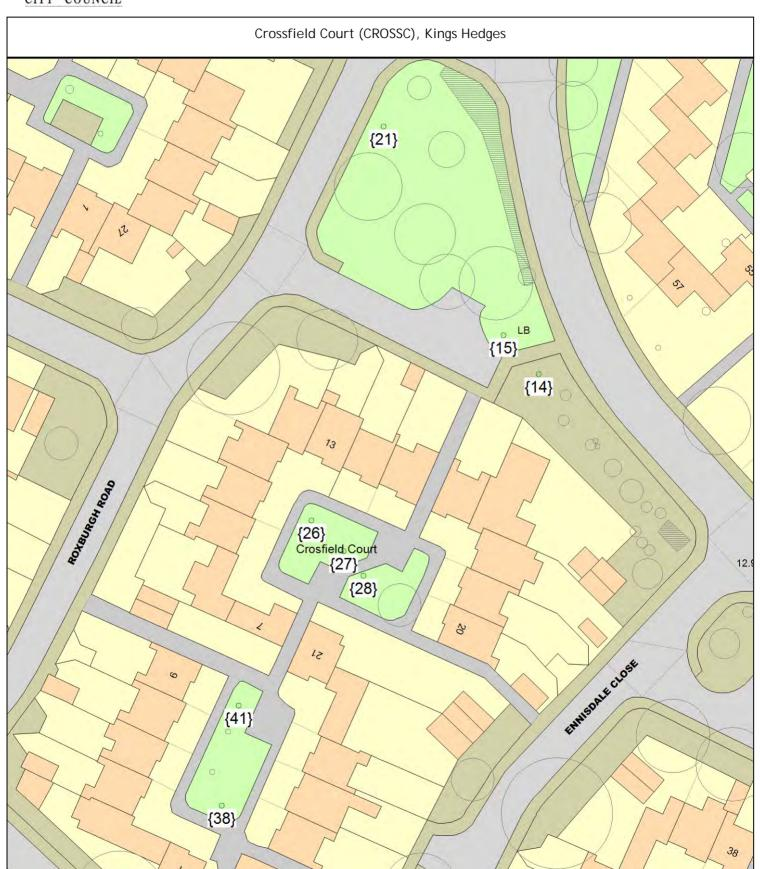
Sheet: 63 of 173



This map is reproduced from Ordnance Survey material with the permission of Her Majesty's Stationery Office (c) Crown copyright.
Unauthorised reproduction infringes Crown copyright and may lead to prosecution or civil proceedings." Cambridge City Council (Licence No. 100019730) 2006.



Sheet: 64 of 173



This map is reproduced from Ordnance Survey material with the permission of Her Majesty's Stationery Office (c) Crown copyright.
Unauthorised reproduction infringes Crown copyright and may lead to prosecution or civil proceedings." Cambridge City Council (Licence No. 100019730) 2006.



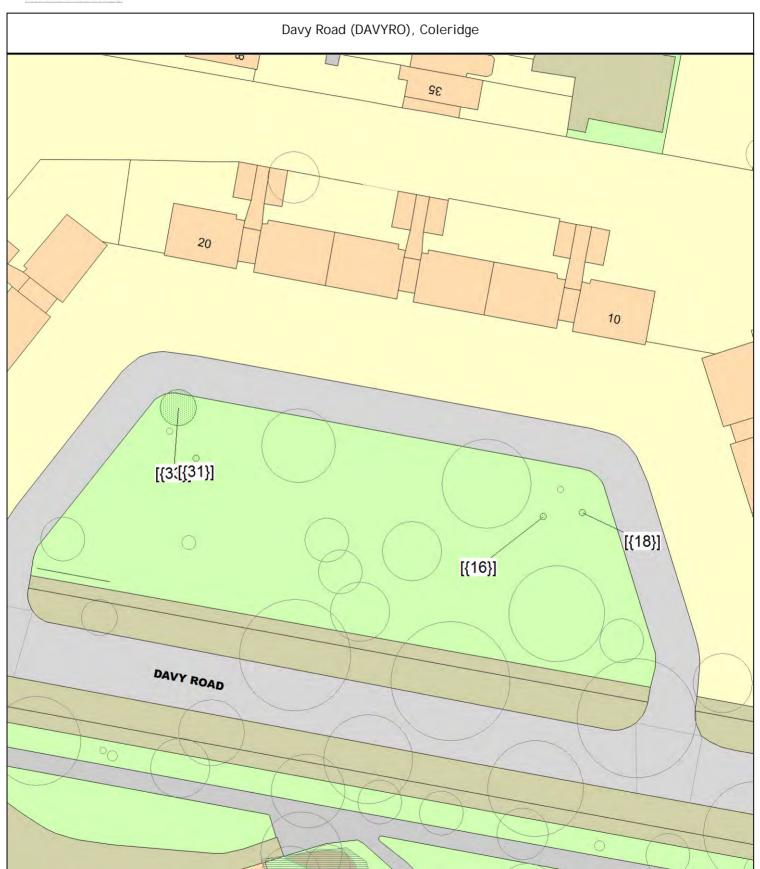
Sheet: 65 of 173



This map is reproduced from Ordnance Survey material with the permission of Her Majesty's Stationery Office (c) Crown copyright.
Unauthorised reproduction infringes Crown copyright and may lead to prosecution or civil proceedings." Cambridge City Council (Licence No. 100019730) 2006.



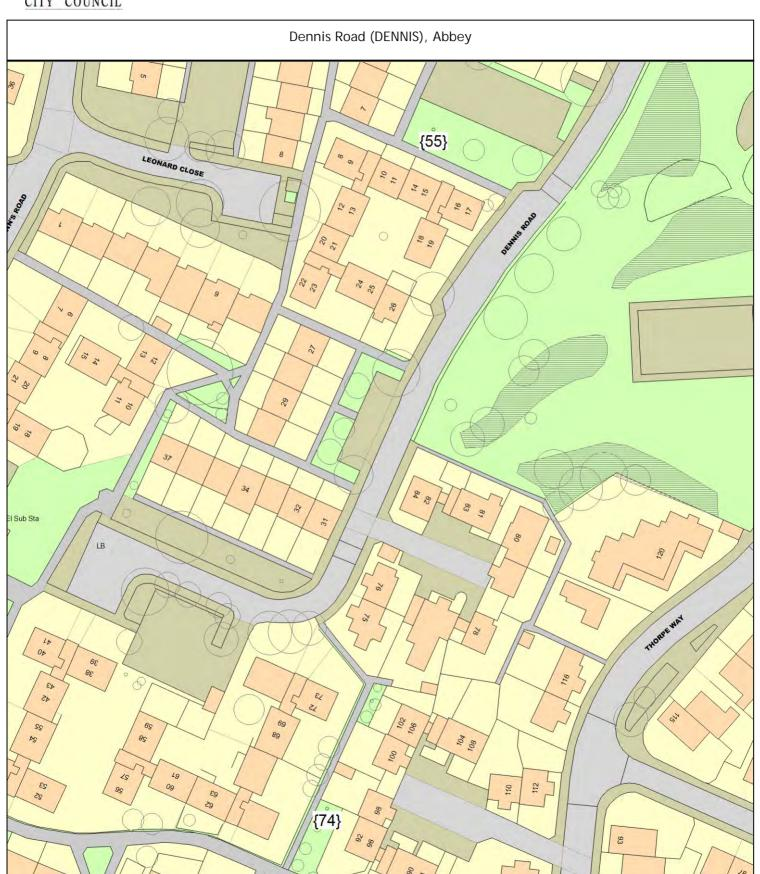
Sheet: 66 of 173



This map is reproduced from Ordnance Survey material with the permission of Her Majesty's Stationery Office (c) Crown copyright.
Unauthorised reproduction infringes Crown copyright and may lead to prosecution or civil proceedings." Cambridge City Council (Licence No. 100019730) 2006.



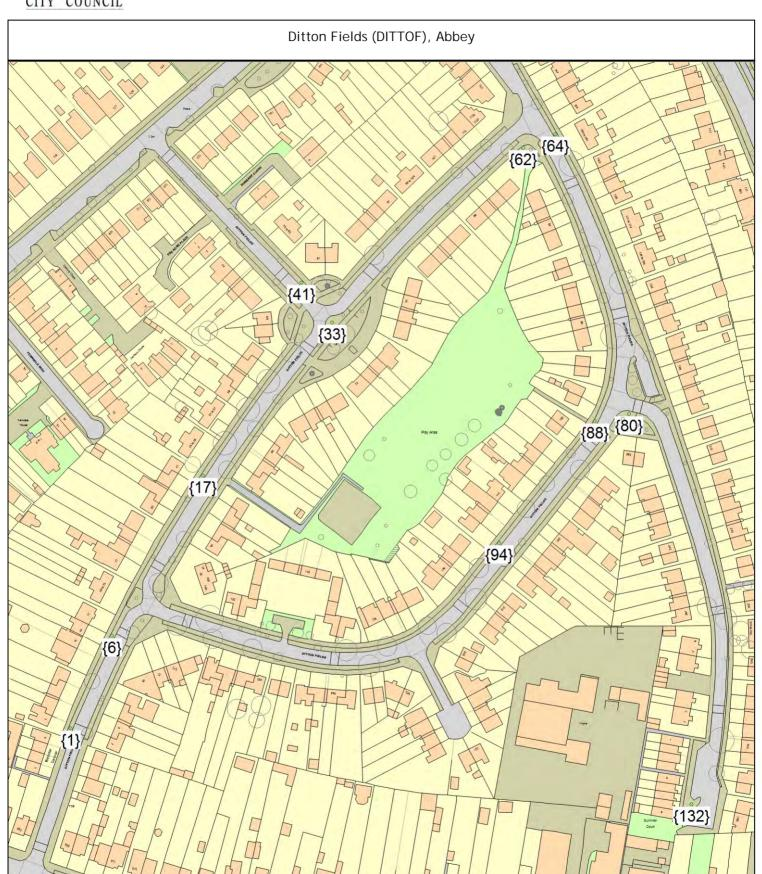
Sheet: 67 of 173



This map is reproduced from Ordnance Survey material with the permission of Her Majesty's Stationery Office (c) Crown copyright.
Unauthorised reproduction infringes Crown copyright and may lead to prosecution or civil proceedings." Cambridge City Council (Licence No. 100019730) 2006.



Sheet: 68 of 173

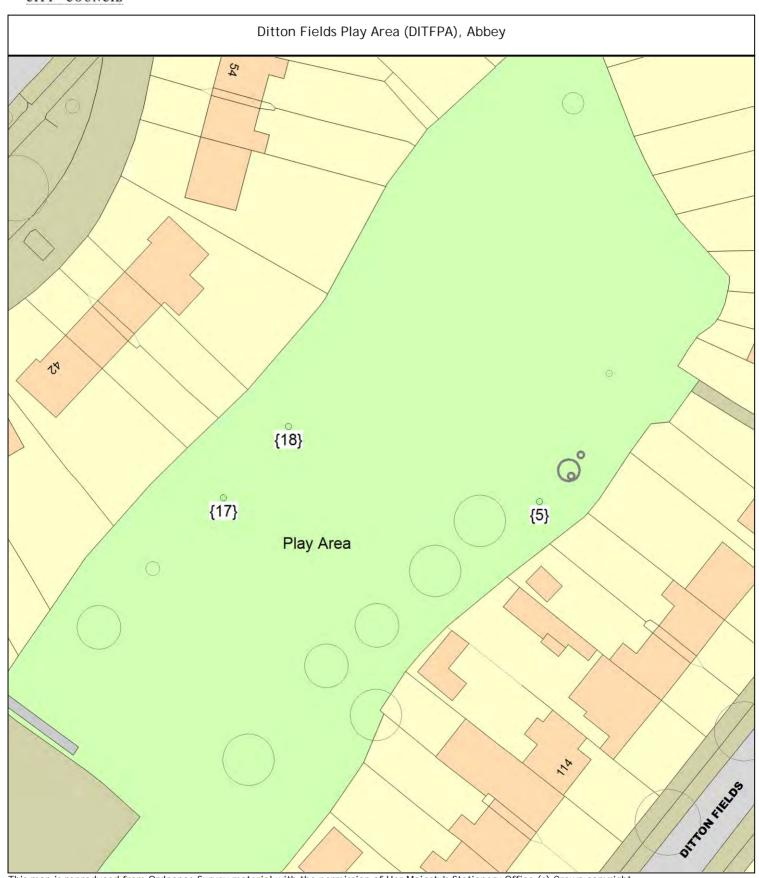


This map is reproduced from Ordnance Survey material with the permission of Her Majesty's Stationery Office (c) Crown copyright.
Unauthorised reproduction infringes Crown copyright and may lead to prosecution or civil proceedings." Cambridge City Council (Licence No. 100019730) 2006.



Sheet: 69 of 173

Item Ref: 02107





Sheet: 70 of 173



This map is reproduced from Ordnance Survey material with the permission of Her Majesty's Stationery Office (c) Crown copyright.
Unauthorised reproduction infringes Crown copyright and may lead to prosecution or civil proceedings." Cambridge City Council (Licence No. 100019730) 2006.



Sheet: 71 of 173



This map is reproduced from Ordnance Survey material with the permission of Her Majesty's Stationery Office (c) Crown copyright.
Unauthorised reproduction infringes Crown copyright and may lead to prosecution or civil proceedings." Cambridge City Council (Licence No. 100019730) 2006.



Sheet: 72 of 173



This map is reproduced from Ordnance Survey material with the permission of Her Majesty's Stationery Office (c) Crown copyright.
Unauthorised reproduction infringes Crown copyright and may lead to prosecution or civil proceedings." Cambridge City Council (Licence No. 100019730) 2006.



Sheet: 73 of 173



This map is reproduced from Ordnance Survey material with the permission of Her Majesty's Stationery Office (c) Crown copyright.

Unauthorised reproduction infringes Crown copyright and may lead to prosecution or civil proceedings." Cambridge City Council (Licence No. 100019730) 2006.



Sheet: 74 of 173

Item Ref: 02107

Fanshawe Road (FANSHR), Coleridge [{59}] [{8}] [{7}]

This map is reproduced from Ordnance Survey material with the permission of Her Majesty's Stationery Office (c) Crown copyright.
Unauthorised reproduction infringes Crown copyright and may lead to prosecution or civil proceedings." Cambridge City Council (Licence No. 100019730) 2006.



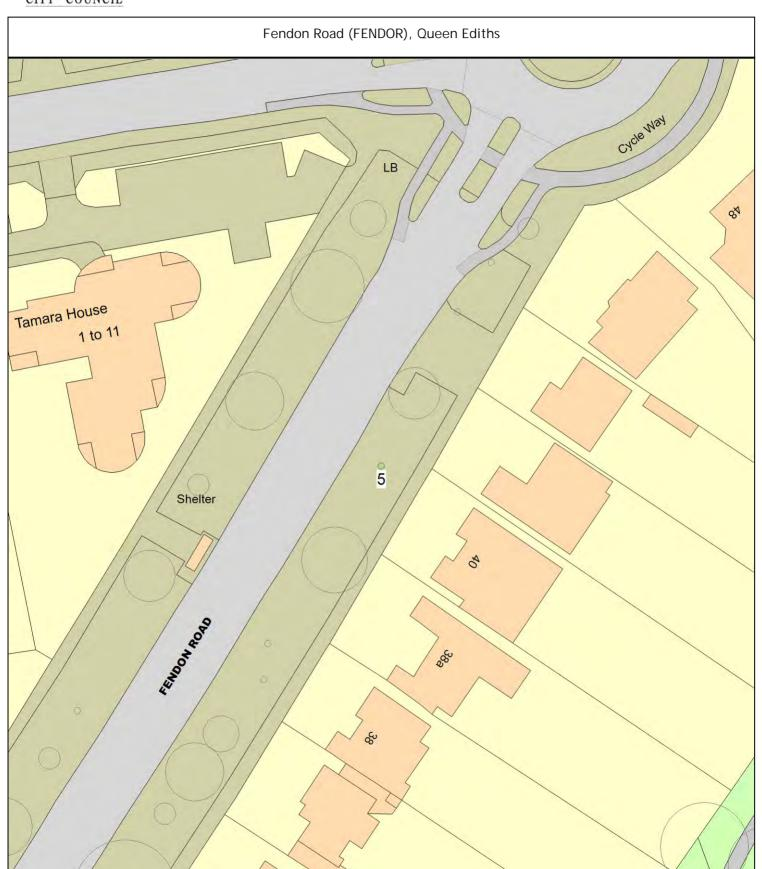
Sheet: 75 of 173



This map is reproduced from Ordnance Survey material with the permission of Her Majesty's Stationery Office (c) Crown copyright.
Unauthorised reproduction infringes Crown copyright and may lead to prosecution or civil proceedings." Cambridge City Council (Licence No. 100019730) 2006.



Sheet: 76 of 173



This map is reproduced from Ordnance Survey material with the permission of Her Majesty's Stationery Office (c) Crown copyright.
Unauthorised reproduction infringes Crown copyright and may lead to prosecution or civil proceedings." Cambridge City Council (Licence No. 100019730) 2006.



Sheet: 77 of 173



This map is reproduced from Ordnance Survey material with the permission of Her Majesty's Stationery Office (c) Crown copyright.

Unauthorised reproduction infringes Crown copyright and may lead to prosecution or civil proceedings." Cambridge City Council (Licence No. 100019730) 2006.



Sheet: 78 of 173



This map is reproduced from Ordnance Survey material with the permission of Her Majesty's Stationery Office (c) Crown copyright.
Unauthorised reproduction infringes Crown copyright and may lead to prosecution or civil proceedings." Cambridge City Council (Licence No. 100019730) 2006.



Sheet: 79 of 173

Item Ref: 02107



This map is reproduced from Ordnance Survey material with the permission of Her Majesty's Stationery Office (c) Crown copyright.
Unauthorised reproduction infringes Crown copyright and may lead to prosecution or civil proceedings." Cambridge City Council (Licence No. 100019730) 2006.



Sheet: 80 of 173



This map is reproduced from Ordnance Survey material with the permission of Her Majesty's Stationery Office (c) Crown copyright.
Unauthorised reproduction infringes Crown copyright and may lead to prosecution or civil proceedings." Cambridge City Council (Licence No. 100019730) 2006.



Sheet: 81 of 173



This map is reproduced from Ordnance Survey material with the permission of Her Majesty's Stationery Office (c) Crown copyright.

Unauthorised reproduction infringes Crown copyright and may lead to prosecution or civil proceedings." Cambridge City Council (Licence No. 100019730) 2006.



Sheet: 82 of 173



This map is reproduced from Ordnance Survey material with the permission of Her Majesty's Stationery Office (c) Crown copyright.
Unauthorised reproduction infringes Crown copyright and may lead to prosecution or civil proceedings." Cambridge City Council (Licence No. 100019730) 2006.



Sheet: 83 of 173



This map is reproduced from Ordnance Survey material with the permission of Her Majesty's Stationery Office (c) Crown copyright.
Unauthorised reproduction infringes Crown copyright and may lead to prosecution or civil proceedings." Cambridge City Council (Licence No. 100019730) 2006.



Sheet: 84 of 173

Item Ref: 02107



This map is reproduced from Ordnance Survey material with the permission of Her Majesty's Stationery Office (c) Crown copyright.

Unauthorised reproduction infringes Crown copyright and may lead to prosecution or civil proceedings." Cambridge City Council (Licence No. 100019730) 2006.



Sheet: 85 of 173

Item Ref: 02107

Gough Way (GOUGHW), Newnham [{25}] [{51}] [{45}] [{63}]

This map is reproduced from Ordnance Survey material with the permission of Her Majesty's Stationery Office (c) Crown copyright.

Unauthorised reproduction infringes Crown copyright and may lead to prosecution or civil proceedings." Cambridge City Council (Licence No. 100019730) 2006.



Sheet: 86 of 173



This map is reproduced from Ordnance Survey material with the permission of Her Majesty's Stationery Office (c) Crown copyright.

Unauthorised reproduction infringes Crown copyright and may lead to prosecution or civil proceedings." Cambridge City Council (Licence No. 100019730) 2006.



Sheet: 87 of 173



This map is reproduced from Ordnance Survey material with the permission of Her Majesty's Stationery Office (c) Crown copyright.
Unauthorised reproduction infringes Crown copyright and may lead to prosecution or civil proceedings." Cambridge City Council (Licence No. 100019730) 2006.



Sheet: 88 of 173

Item Ref: 02107



This map is reproduced from Ordnance Survey material with the permission of Her Majesty's Stationery Office (c) Crown copyright.
Unauthorised reproduction infringes Crown copyright and may lead to prosecution or civil proceedings." Cambridge City Council (Licence No. 100019730) 2006.



Sheet: 89 of 173



This map is reproduced from Ordnance Survey material with the permission of Her Majesty's Stationery Office (c) Crown copyright.
Unauthorised reproduction infringes Crown copyright and may lead to prosecution or civil proceedings." Cambridge City Council (Licence No. 100019730) 2006.



Sheet: 90 of 173

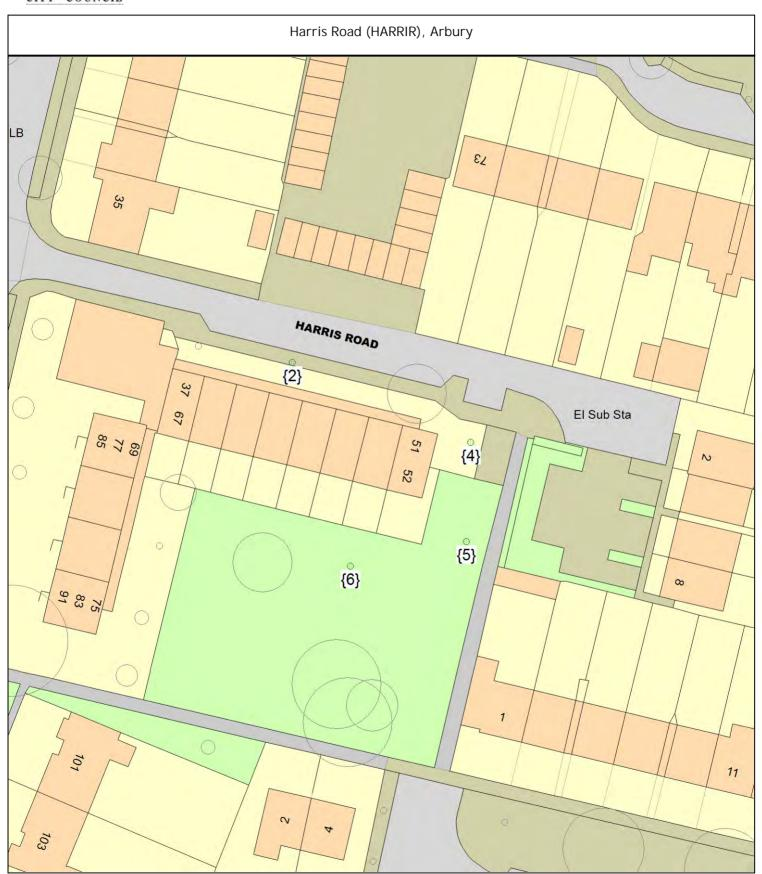


This map is reproduced from Ordnance Survey material with the permission of Her Majesty's Stationery Office (c) Crown copyright.

Unauthorised reproduction infringes Crown copyright and may lead to prosecution or civil proceedings." Cambridge City Council (Licence No. 100019730) 2006.



Sheet: 91 of 173



This map is reproduced from Ordnance Survey material with the permission of Her Majesty's Stationery Office (c) Crown copyright.
Unauthorised reproduction infringes Crown copyright and may lead to prosecution or civil proceedings." Cambridge City Council (Licence No. 100019730) 2006.



Sheet: 92 of 173



This map is reproduced from Ordnance Survey material with the permission of Her Majesty's Stationery Office (c) Crown copyright.
Unauthorised reproduction infringes Crown copyright and may lead to prosecution or civil proceedings." Cambridge City Council (Licence No. 100019730) 2006.



Sheet: 93 of 173

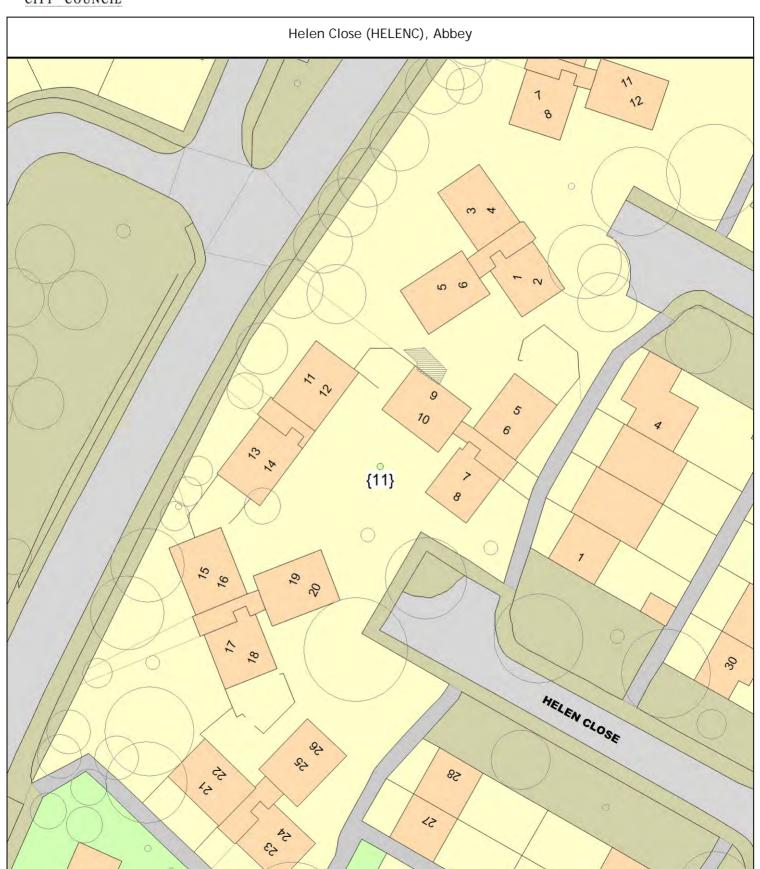


This map is reproduced from Ordnance Survey material with the permission of Her Majesty's Stationery Office (c) Crown copyright.

Unauthorised reproduction infringes Crown copyright and may lead to prosecution or civil proceedings." Cambridge City Council (Licence No. 100019730) 2006.



Sheet: 94 of 173



This map is reproduced from Ordnance Survey material with the permission of Her Majesty's Stationery Office (c) Crown copyright.
Unauthorised reproduction infringes Crown copyright and may lead to prosecution or civil proceedings." Cambridge City Council (Licence No. 100019730) 2006.



Sheet: 95 of 173



This map is reproduced from Ordnance Survey material with the permission of Her Majesty's Stationery Office (c) Crown copyright.
Unauthorised reproduction infringes Crown copyright and may lead to prosecution or civil proceedings." Cambridge City Council (Licence No. 100019730) 2006.



Sheet: 96 of 173



This map is reproduced from Ordnance Survey material with the permission of Her Majesty's Stationery Office (c) Crown copyright.
Unauthorised reproduction infringes Crown copyright and may lead to prosecution or civil proceedings." Cambridge City Council (Licence No. 100019730) 2006.



Sheet: 97 of 173



This map is reproduced from Ordnance Survey material with the permission of Her Majesty's Stationery Office (c) Crown copyright.

Unauthorised reproduction infringes Crown copyright and may lead to prosecution or civil proceedings." Cambridge City Council (Licence No. 100019730) 2006.



Sheet: 98 of 173



This map is reproduced from Ordnance Survey material with the permission of Her Majesty's Stationery Office (c) Crown copyright.

Unauthorised reproduction infringes Crown copyright and may lead to prosecution or civil proceedings." Cambridge City Council (Licence No. 100019730) 2006.



Sheet: 99 of 173



This map is reproduced from Ordnance Survey material with the permission of Her Majesty's Stationery Office (c) Crown copyright.
Unauthorised reproduction infringes Crown copyright and may lead to prosecution or civil proceedings." Cambridge City Council (Licence No. 100019730) 2006.



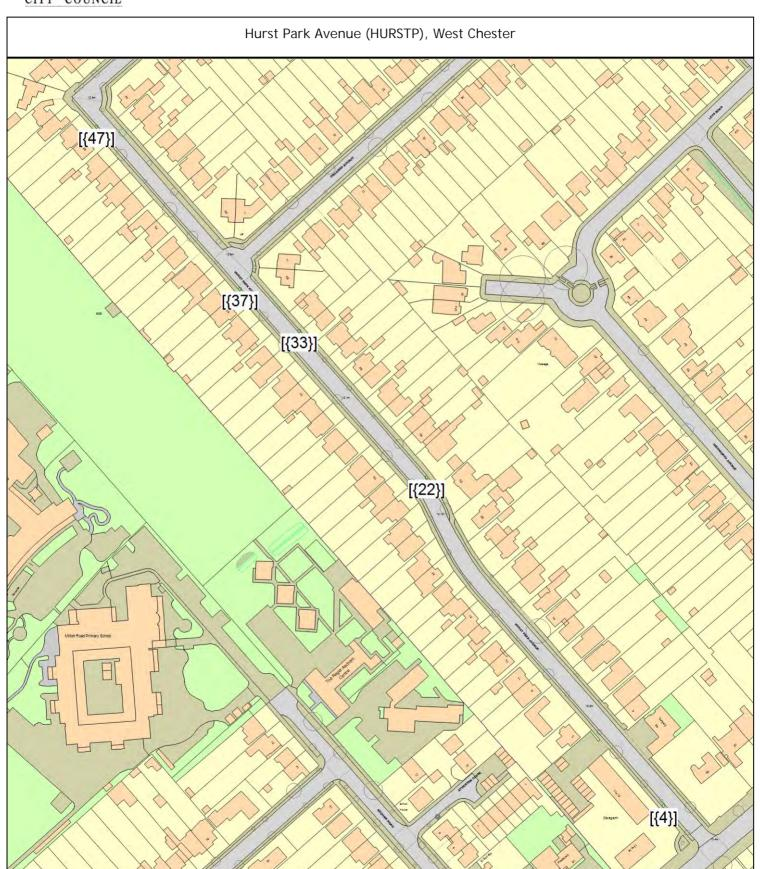
Sheet: 100 of 173



This map is reproduced from Ordnance Survey material with the permission of Her Majesty's Stationery Office (c) Crown copyright.
Unauthorised reproduction infringes Crown copyright and may lead to prosecution or civil proceedings." Cambridge City Council (Licence No. 100019730) 2006.



Sheet: 101 of 173



This map is reproduced from Ordnance Survey material with the permission of Her Majesty's Stationery Office (c) Crown copyright.
Unauthorised reproduction infringes Crown copyright and may lead to prosecution or civil proceedings." Cambridge City Council (Licence No. 100019730) 2006.



Sheet: 102 of 173



This map is reproduced from Ordnance Survey material with the permission of Her Majesty's Stationery Office (c) Crown copyright.
Unauthorised reproduction infringes Crown copyright and may lead to prosecution or civil proceedings." Cambridge City Council (Licence No. 100019730) 2006.



Sheet: 103 of 173



This map is reproduced from Ordnance Survey material with the permission of Her Majesty's Stationery Office (c) Crown copyright.

Unauthorised reproduction infringes Crown copyright and may lead to prosecution or civil proceedings." Cambridge City Council (Licence No. 100019730) 2006.



Sheet: 104 of 173



This map is reproduced from Ordnance Survey material with the permission of Her Majesty's Stationery Office (c) Crown copyright.

Unauthorised reproduction infringes Crown copyright and may lead to prosecution or civil proceedings." Cambridge City Council (Licence No. 100019730) 2006.



Sheet: 105 of 173

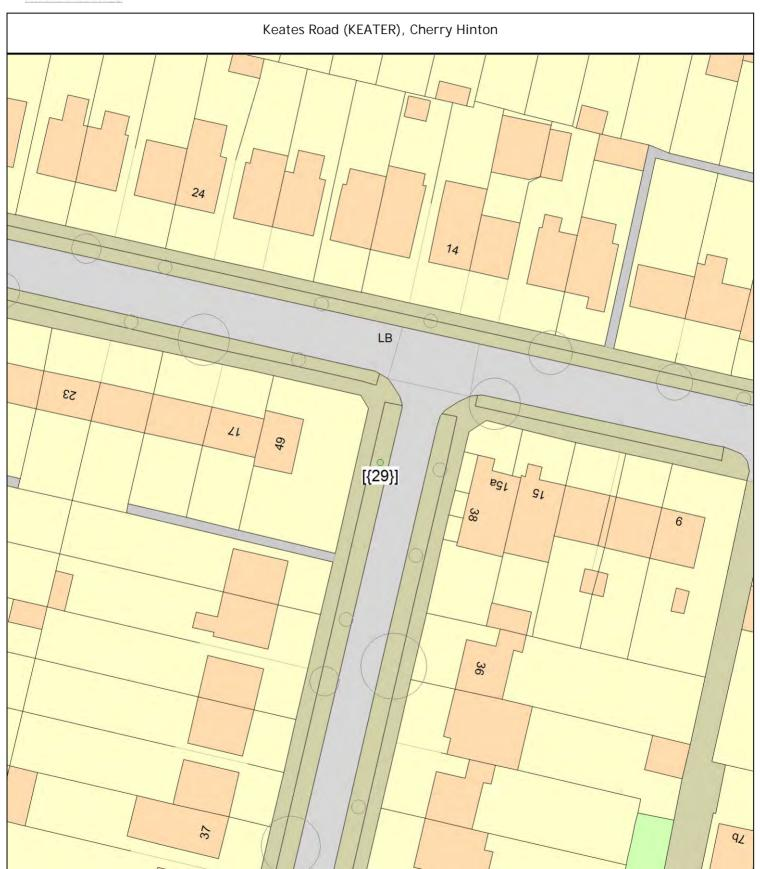


This map is reproduced from Ordnance Survey material with the permission of Her Majesty's Stationery Office (c) Crown copyright.
Unauthorised reproduction infringes Crown copyright and may lead to prosecution or civil proceedings." Cambridge City Council (Licence No. 100019730) 2006.



Sheet: 106 of 173

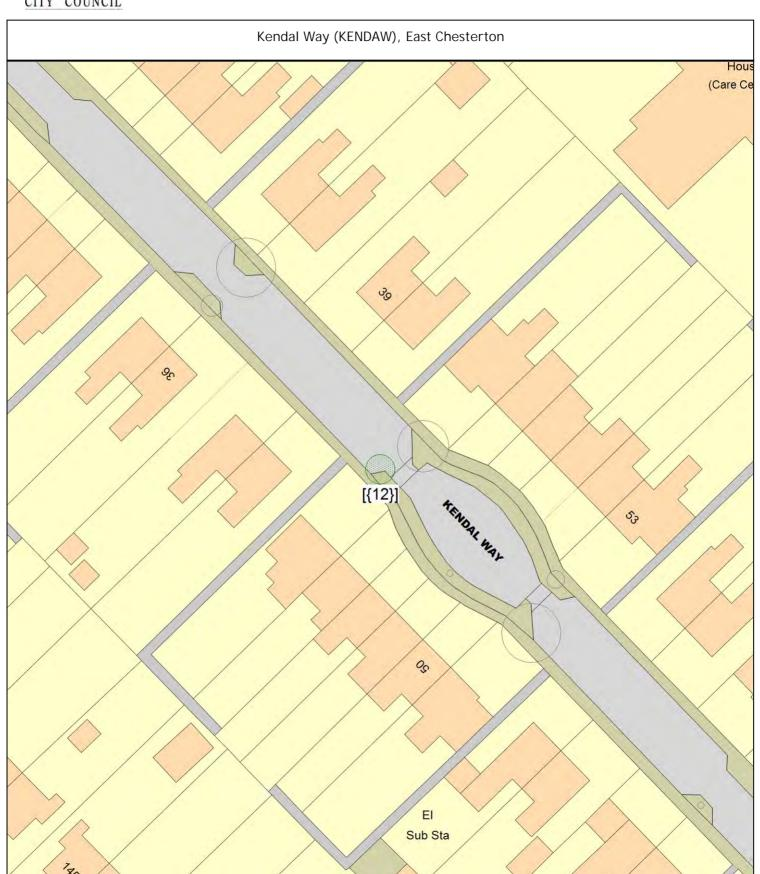
Item Ref: 02107





Sheet: 107 of 173

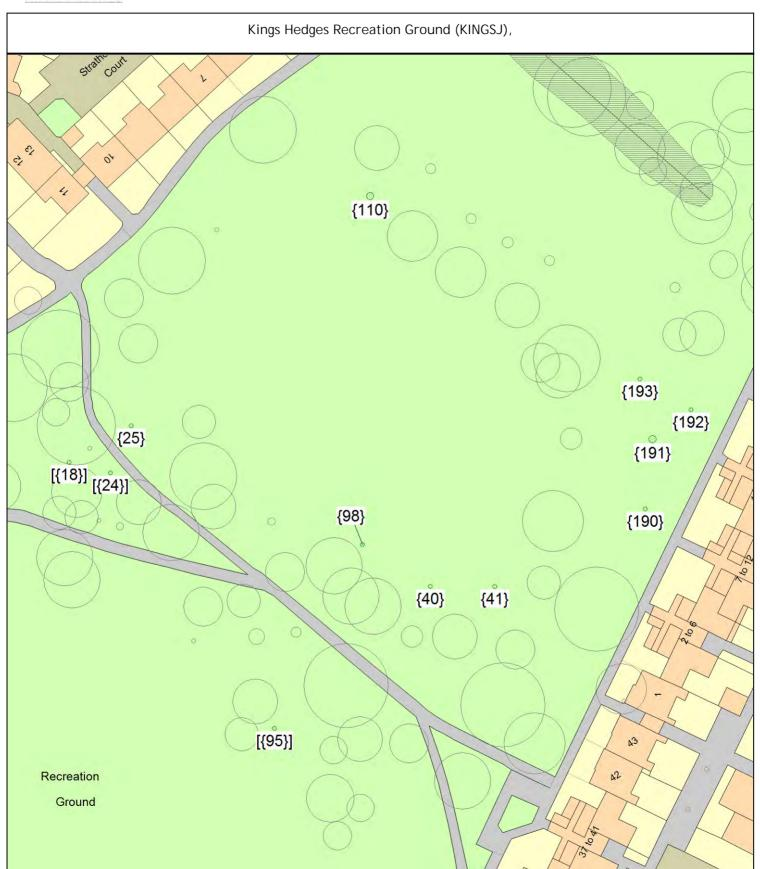
Item Ref: 02107





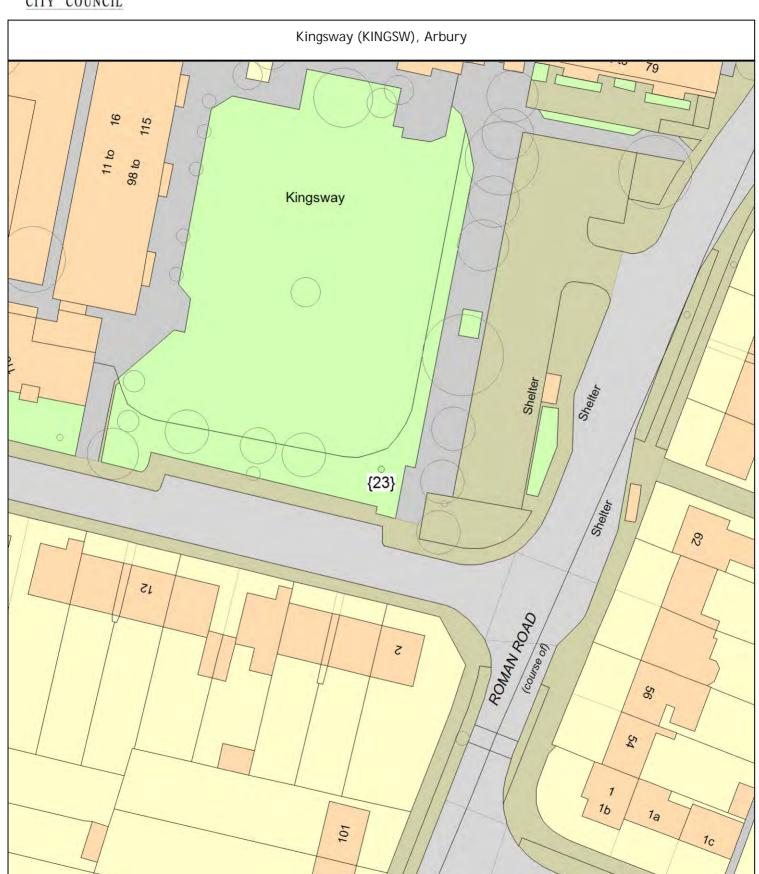
Sheet: 108 of 173

Item Ref: 02107





Sheet: 109 of 173

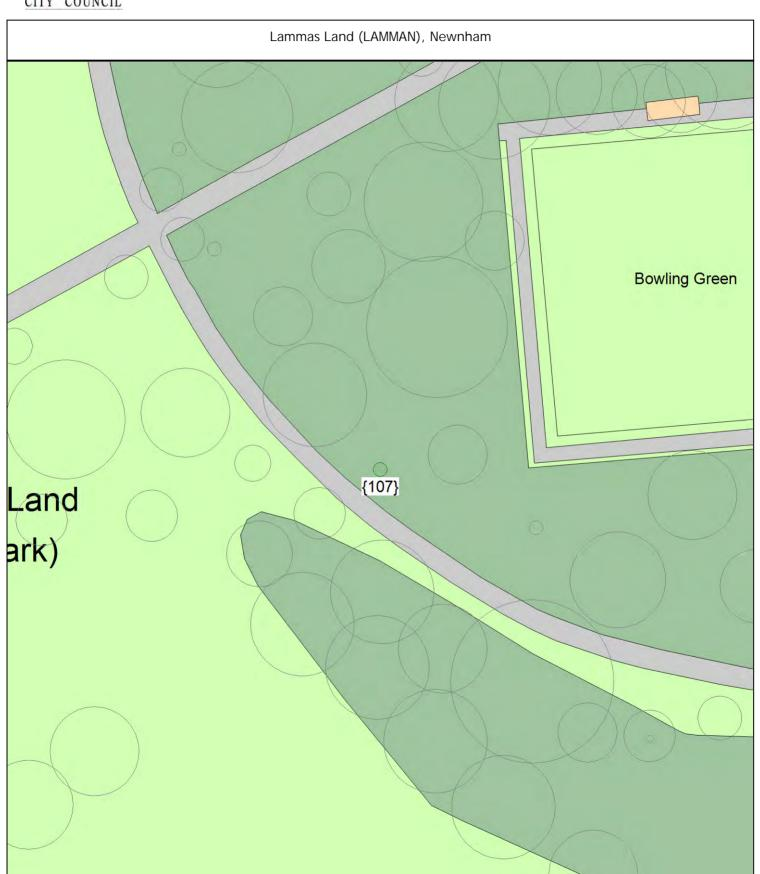


This map is reproduced from Ordnance Survey material with the permission of Her Majesty's Stationery Office (c) Crown copyright.
Unauthorised reproduction infringes Crown copyright and may lead to prosecution or civil proceedings." Cambridge City Council (Licence No. 100019730) 2006.



Sheet: 110 of 173

Item Ref: 02107





Sheet: 111 of 173



This map is reproduced from Ordnance Survey material with the permission of Her Majesty's Stationery Office (c) Crown copyright.
Unauthorised reproduction infringes Crown copyright and may lead to prosecution or civil proceedings." Cambridge City Council (Licence No. 100019730) 2006.



Sheet: 112 of 173



This map is reproduced from Ordnance Survey material with the permission of Her Majesty's Stationery Office (c) Crown copyright.
Unauthorised reproduction infringes Crown copyright and may lead to prosecution or civil proceedings." Cambridge City Council (Licence No. 100019730) 2006.



Sheet: 113 of 173



This map is reproduced from Ordnance Survey material with the permission of Her Majesty's Stationery Office (c) Crown copyright.

Unauthorised reproduction infringes Crown copyright and may lead to prosecution or civil proceedings." Cambridge City Council (Licence No. 100019730) 2006.



Sheet: 114 of 173



This map is reproduced from Ordnance Survey material with the permission of Her Majesty's Stationery Office (c) Crown copyright.
Unauthorised reproduction infringes Crown copyright and may lead to prosecution or civil proceedings." Cambridge City Council (Licence No. 100019730) 2006.



Sheet: 115 of 173

Item Ref: 02107





Sheet: 116 of 173



This map is reproduced from Ordnance Survey material with the permission of Her Majesty's Stationery Office (c) Crown copyright.

Unauthorised reproduction infringes Crown copyright and may lead to prosecution or civil proceedings." Cambridge City Council (Licence No. 100019730) 2006.



Sheet: 117 of 173

Item Ref: 02107

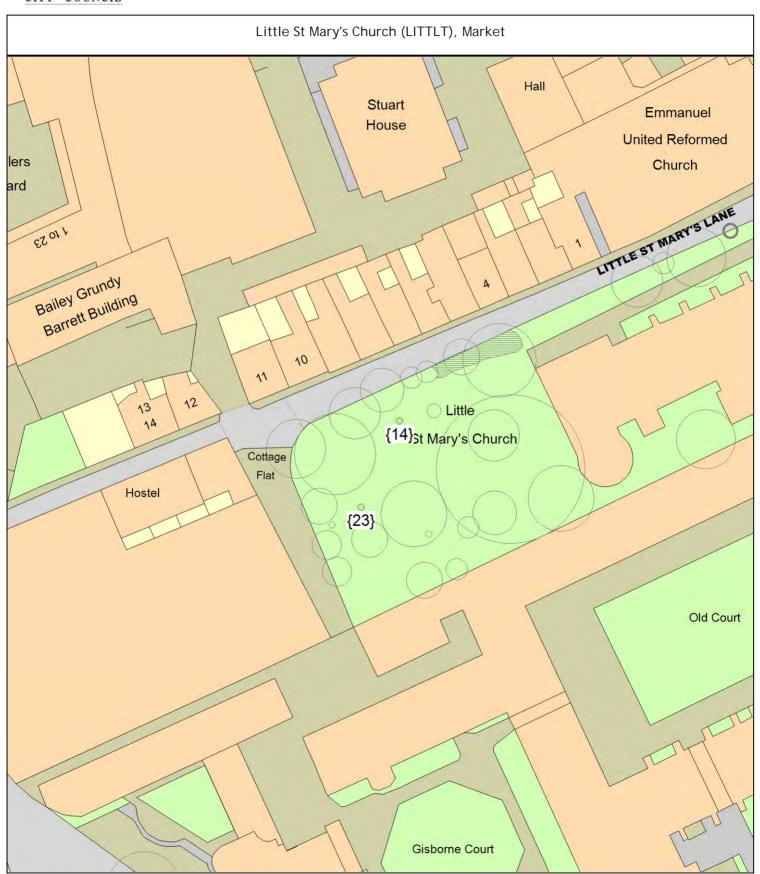
Lichfield Road (LICHFS), Coleridge [{11}] [{3}] [{132}]

This map is reproduced from Ordnance Survey material with the permission of Her Majesty's Stationery Office (c) Crown copyright.

Unauthorised reproduction infringes Crown copyright and may lead to prosecution or civil proceedings." Cambridge City Council (Licence No. 100019730) 2006.



Sheet: 118 of 173

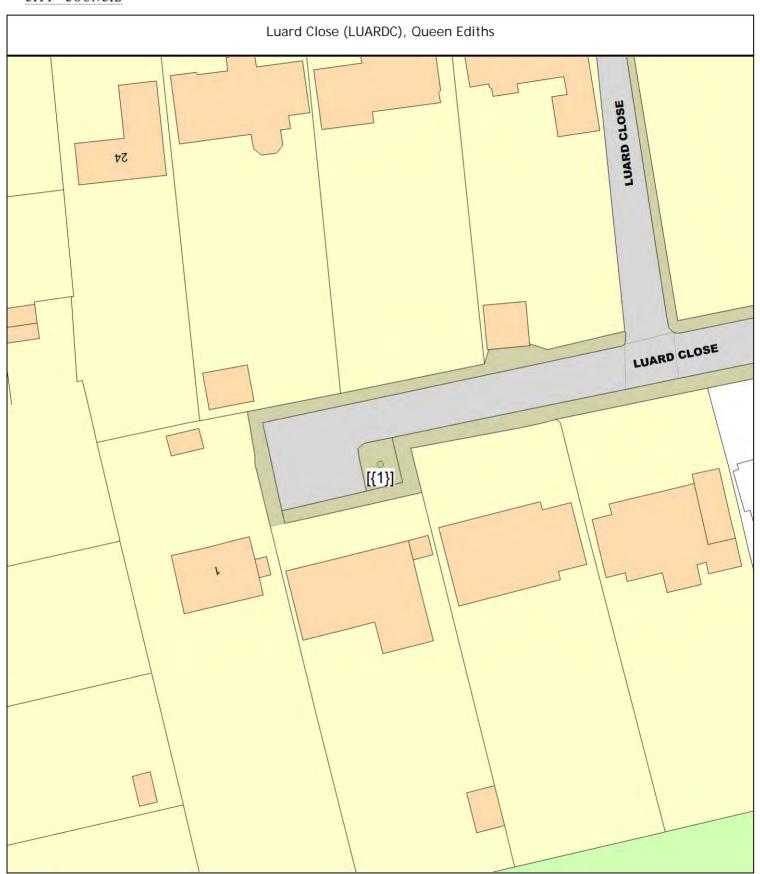


This map is reproduced from Ordnance Survey material with the permission of Her Majesty's Stationery Office (c) Crown copyright.

Unauthorised reproduction infringes Crown copyright and may lead to prosecution or civil proceedings." Cambridge City Council (Licence No. 100019730) 2006.



Sheet: 119 of 173



This map is reproduced from Ordnance Survey material with the permission of Her Majesty's Stationery Office (c) Crown copyright.
Unauthorised reproduction infringes Crown copyright and may lead to prosecution or civil proceedings." Cambridge City Council (Licence No. 100019730) 2006.



Sheet: 120 of 173



This map is reproduced from Ordnance Survey material with the permission of Her Majesty's Stationery Office (c) Crown copyright.

Unauthorised reproduction infringes Crown copyright and may lead to prosecution or civil proceedings." Cambridge City Council (Licence No. 100019730) 2006.



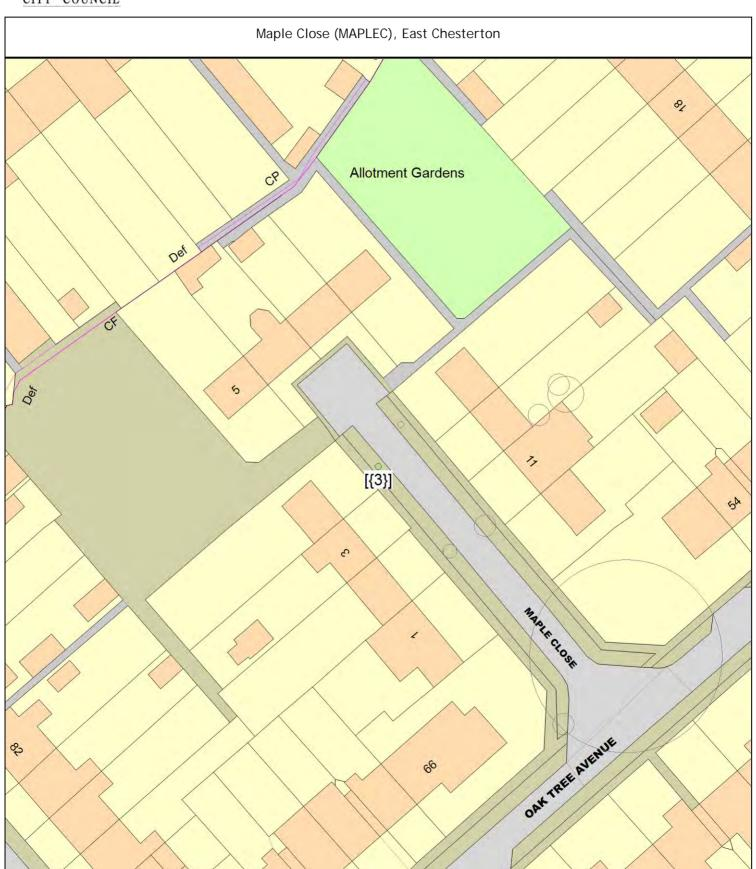
Sheet: 121 of 173

Item Ref: 02107





Sheet: 122 of 173



This map is reproduced from Ordnance Survey material with the permission of Her Majesty's Stationery Office (c) Crown copyright.
Unauthorised reproduction infringes Crown copyright and may lead to prosecution or civil proceedings." Cambridge City Council (Licence No. 100019730) 2006.



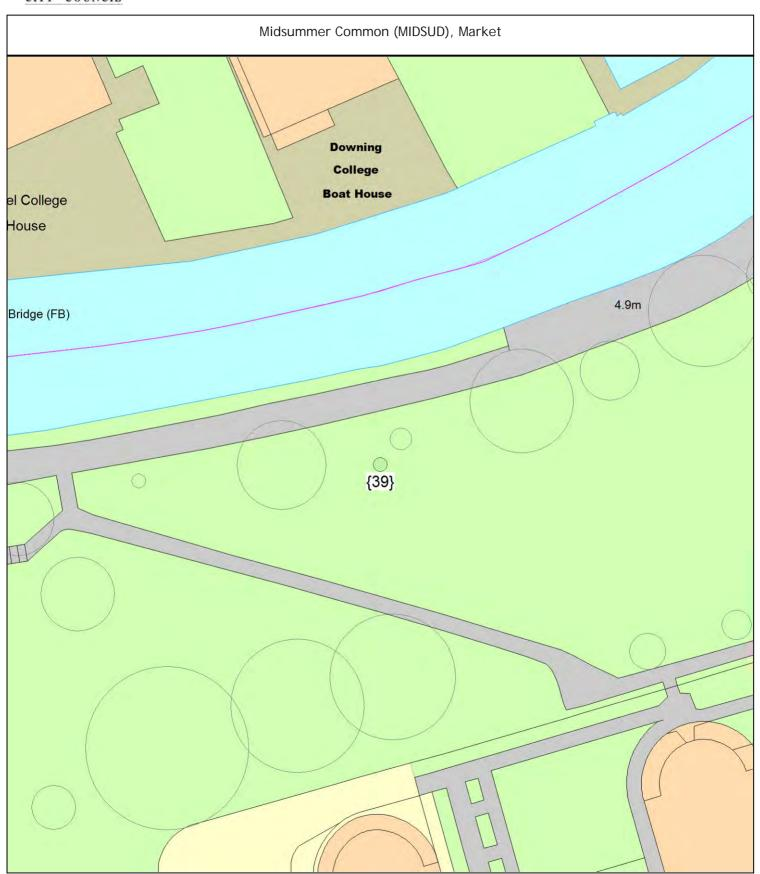
Sheet: 123 of 173



This map is reproduced from Ordnance Survey material with the permission of Her Majesty's Stationery Office (c) Crown copyright.
Unauthorised reproduction infringes Crown copyright and may lead to prosecution or civil proceedings." Cambridge City Council (Licence No. 100019730) 2006.



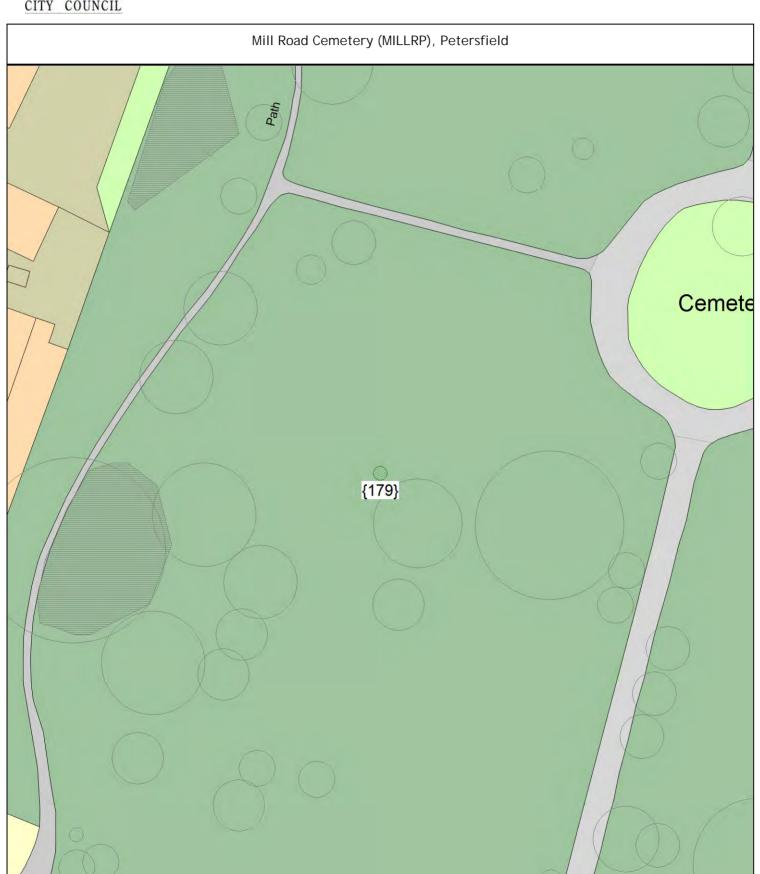
Sheet: 124 of 173



This map is reproduced from Ordnance Survey material with the permission of Her Majesty's Stationery Office (c) Crown copyright.
Unauthorised reproduction infringes Crown copyright and may lead to prosecution or civil proceedings." Cambridge City Council (Licence No. 100019730) 2006.



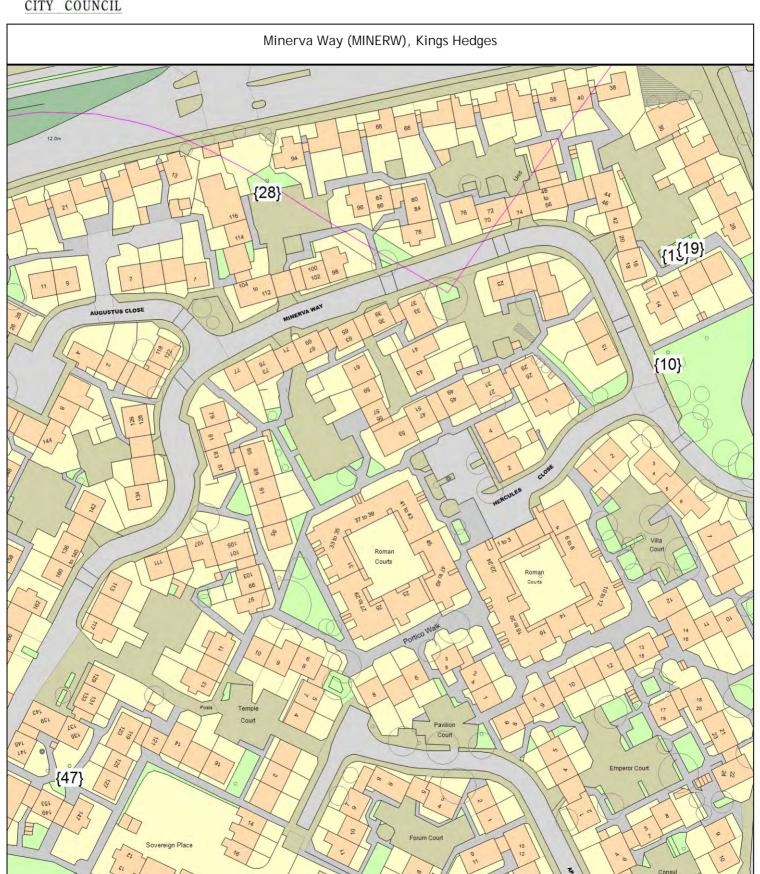
Sheet: 125 of 173



This map is reproduced from Ordnance Survey material with the permission of Her Majesty's Stationery Office (c) Crown copyright.
Unauthorised reproduction infringes Crown copyright and may lead to prosecution or civil proceedings." Cambridge City Council (Licence No. 100019730) 2006.



Sheet: 126 of 173



This map is reproduced from Ordnance Survey material with the permission of Her Majesty's Stationery Office (c) Crown copyright.

Unauthorised reproduction infringes Crown copyright and may lead to prosecution or civil proceedings." Cambridge City Council (Licence No. 100019730) 2006.



Sheet: 127 of 173

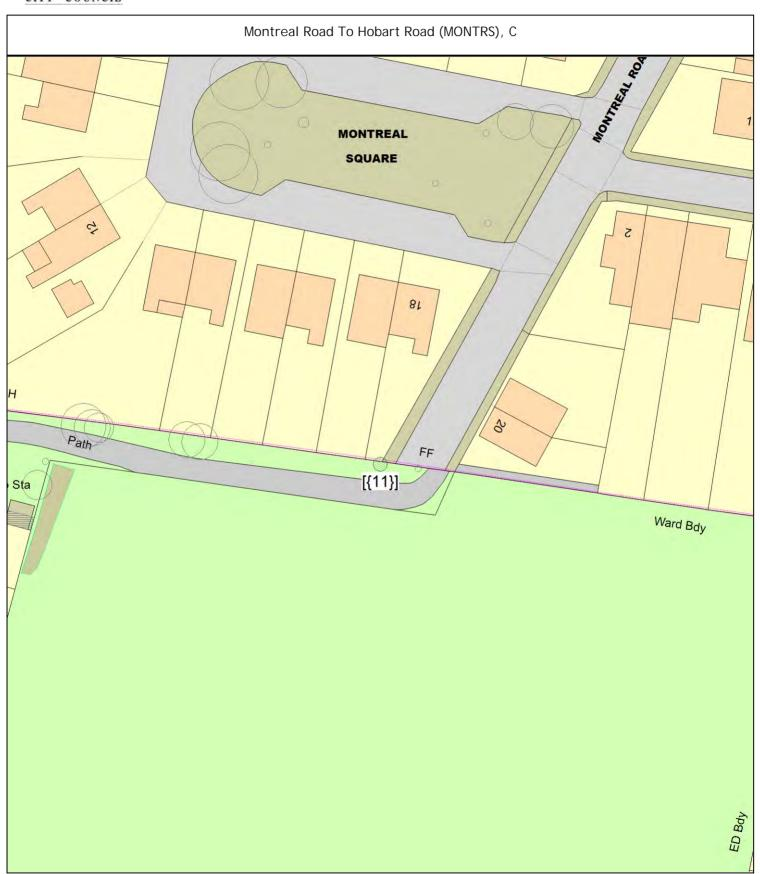


This map is reproduced from Ordnance Survey material with the permission of Her Majesty's Stationery Office (c) Crown copyright.
Unauthorised reproduction infringes Crown copyright and may lead to prosecution or civil proceedings." Cambridge City Council (Licence No. 100019730) 2006.



Sheet: 128 of 173

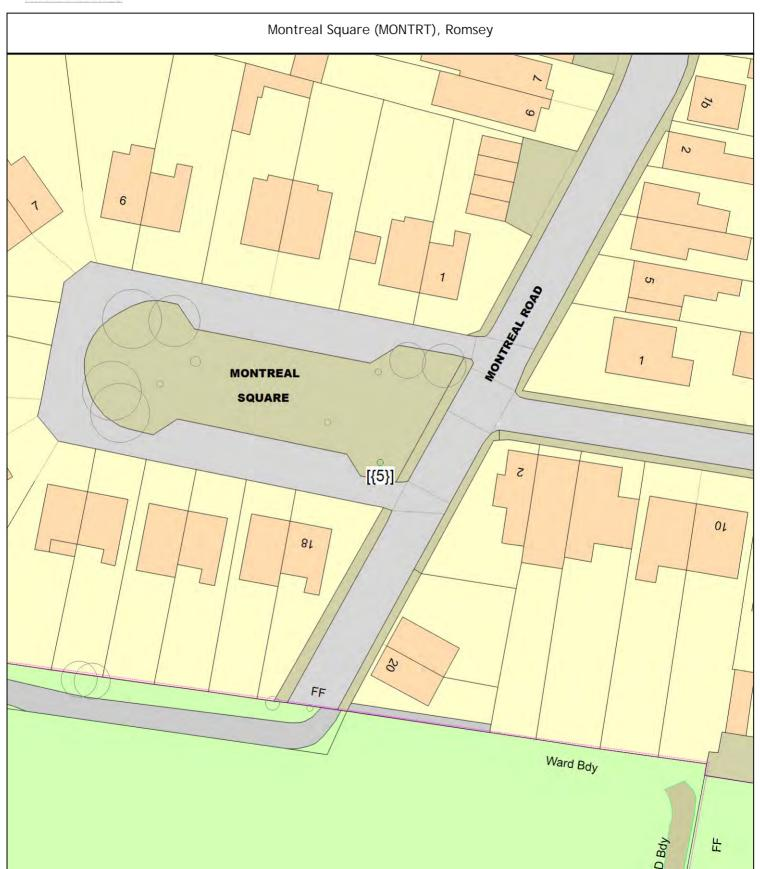
Item Ref: 02107





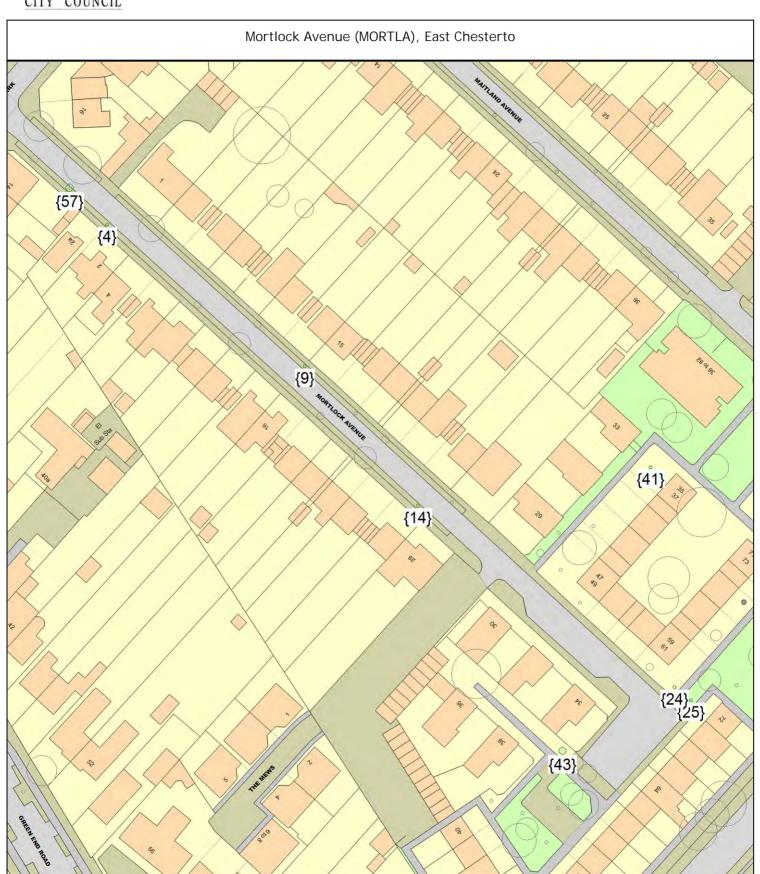
Sheet: 129 of 173

Item Ref: 02107





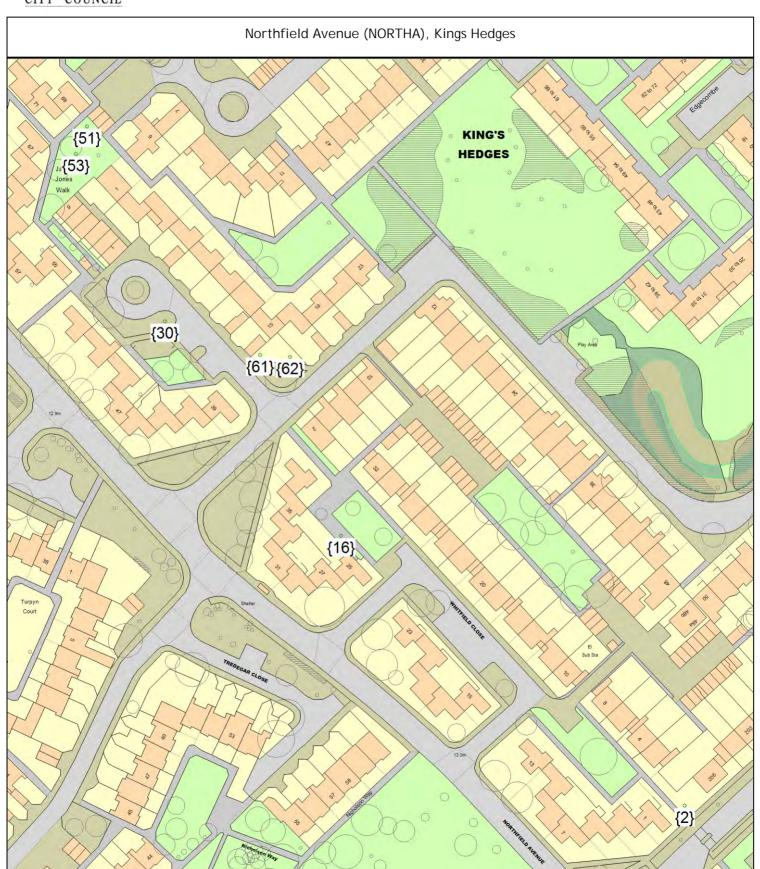
Sheet: 130 of 173



This map is reproduced from Ordnance Survey material with the permission of Her Majesty's Stationery Office (c) Crown copyright.
Unauthorised reproduction infringes Crown copyright and may lead to prosecution or civil proceedings." Cambridge City Council (Licence No. 100019730) 2006.



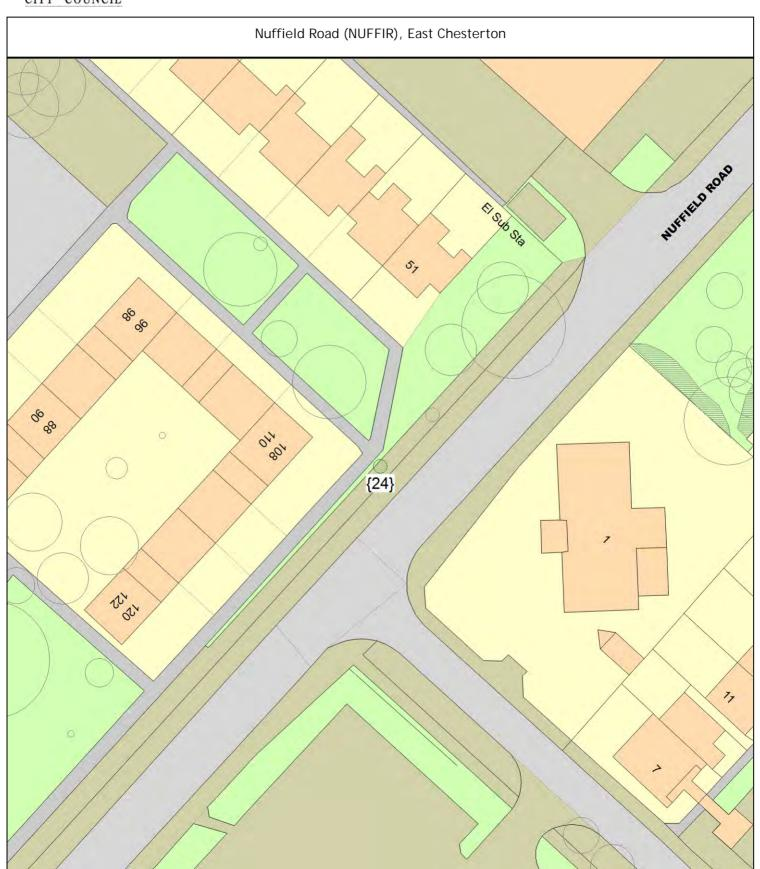
Sheet: 131 of 173



This map is reproduced from Ordnance Survey material with the permission of Her Majesty's Stationery Office (c) Crown copyright.
Unauthorised reproduction infringes Crown copyright and may lead to prosecution or civil proceedings." Cambridge City Council (Licence No. 100019730) 2006.



Sheet: 132 of 173



This map is reproduced from Ordnance Survey material with the permission of Her Majesty's Stationery Office (c) Crown copyright.
Unauthorised reproduction infringes Crown copyright and may lead to prosecution or civil proceedings." Cambridge City Council (Licence No. 100019730) 2006.



Sheet: 133 of 173

Item Ref: 02107





Sheet: 134 of 173

Item Ref: 02107





Sheet: 135 of 173



This map is reproduced from Ordnance Survey material with the permission of Her Majesty's Stationery Office (c) Crown copyright.
Unauthorised reproduction infringes Crown copyright and may lead to prosecution or civil proceedings." Cambridge City Council (Licence No. 100019730) 2006.



Sheet: 136 of 173



This map is reproduced from Ordnance Survey material with the permission of Her Majesty's Stationery Office (c) Crown copyright.

Unauthorised reproduction infringes Crown copyright and may lead to prosecution or civil proceedings." Cambridge City Council (Licence No. 100019730) 2006.



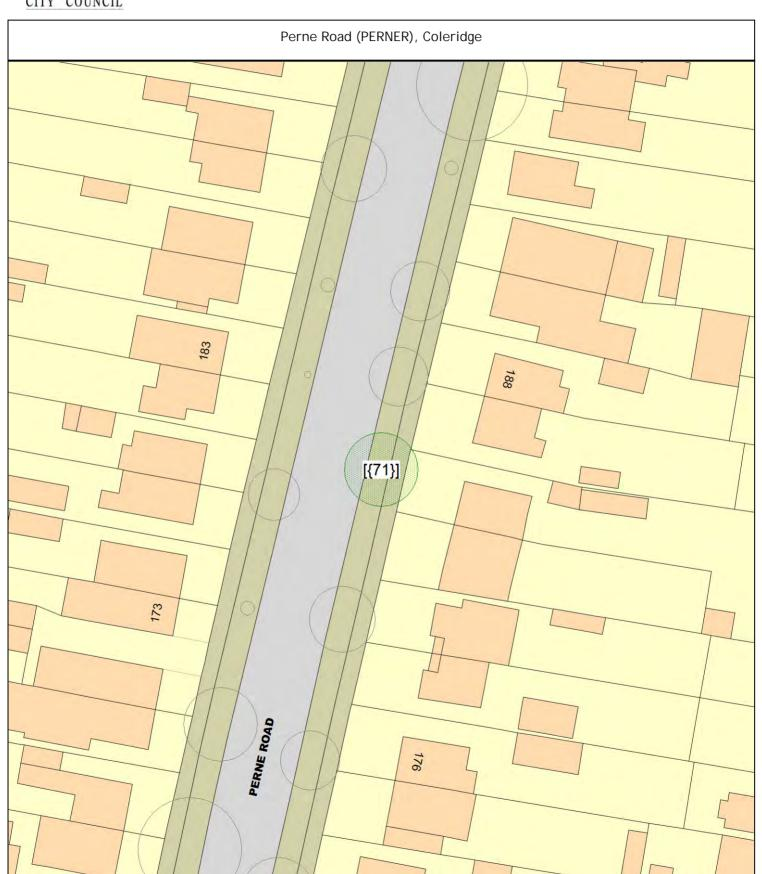
Sheet: 137 of 173



This map is reproduced from Ordnance Survey material with the permission of Her Majesty's Stationery Office (c) Crown copyright.
Unauthorised reproduction infringes Crown copyright and may lead to prosecution or civil proceedings." Cambridge City Council (Licence No. 100019730) 2006.



Sheet: 138 of 173



This map is reproduced from Ordnance Survey material with the permission of Her Majesty's Stationery Office (c) Crown copyright.

Unauthorised reproduction infringes Crown copyright and may lead to prosecution or civil proceedings." Cambridge City Council (Licence No. 100019730) 2006.



Sheet: 139 of 173

Item Ref: 02107

Perse Way (PERSEW), Arbury ROSEFORD ROAD {31} Roseford Chapel 19 59 12 61 23 [{41}] 1

This map is reproduced from Ordnance Survey material with the permission of Her Majesty's Stationery Office (c) Crown copyright.
Unauthorised reproduction infringes Crown copyright and may lead to prosecution or civil proceedings." Cambridge City Council (Licence No. 100019730) 2006.



Sheet: 140 of 173

Item Ref: 02107

Porson Road (PORSOR), Trumpington [{46}] [{38}] [{5}]

This map is reproduced from Ordnance Survey material with the permission of Her Majesty's Stationery Office (c) Crown copyright.

Unauthorised reproduction infringes Crown copyright and may lead to prosecution or civil proceedings." Cambridge City Council (Licence No. 100019730) 2006.



Sheet: 141 of 173

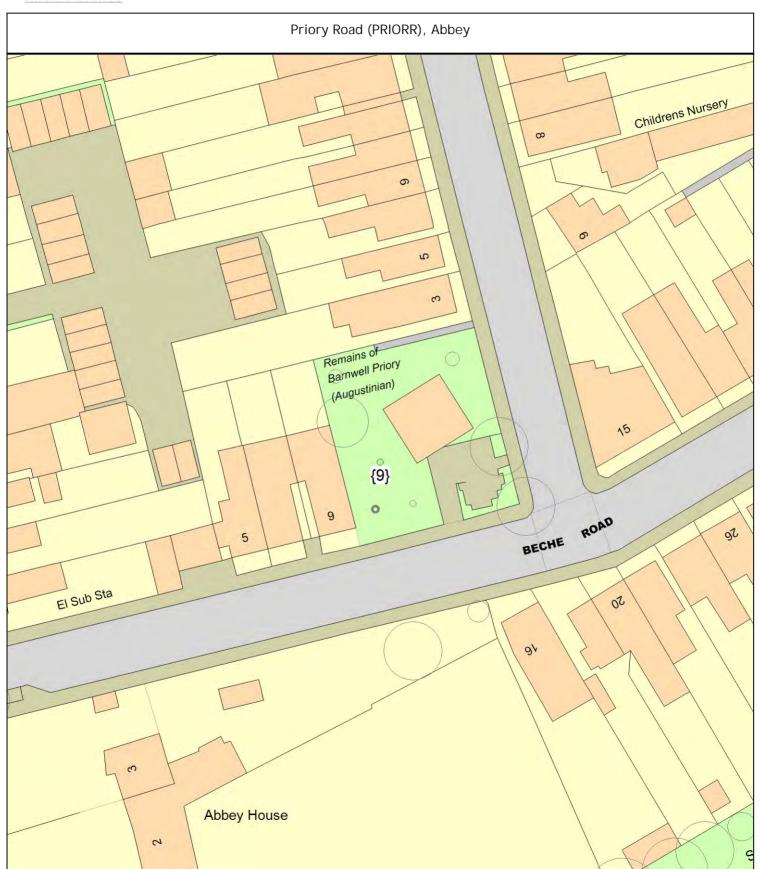


This map is reproduced from Ordnance Survey material with the permission of Her Majesty's Stationery Office (c) Crown copyright.

Unauthorised reproduction infringes Crown copyright and may lead to prosecution or civil proceedings." Cambridge City Council (Licence No. 100019730) 2006.



Sheet: 142 of 173



This map is reproduced from Ordnance Survey material with the permission of Her Majesty's Stationery Office (c) Crown copyright.

Unauthorised reproduction infringes Crown copyright and may lead to prosecution or civil proceedings." Cambridge City Council (Licence No. 100019730) 2006.



Sheet: 143 of 173

Item Ref: 02107

Queen Ediths Way (QUEENE), Queen Ediths [{83}]

This map is reproduced from Ordnance Survey material with the permission of Her Majesty's Stationery Office (c) Crown copyright.

Unauthorised reproduction infringes Crown copyright and may lead to prosecution or civil proceedings." Cambridge City Council (Licence No. 100019730) 2006.



Sheet: 144 of 173

Item Ref: 02107





Sheet: 145 of 173



This map is reproduced from Ordnance Survey material with the permission of Her Majesty's Stationery Office (c) Crown copyright.

Unauthorised reproduction infringes Crown copyright and may lead to prosecution or civil proceedings." Cambridge City Council (Licence No. 100019730) 2006.



Sheet: 146 of 173



This map is reproduced from Ordnance Survey material with the permission of Her Majesty's Stationery Office (c) Crown copyright.

Unauthorised reproduction infringes Crown copyright and may lead to prosecution or civil proceedings." Cambridge City Council (Licence No. 100019730) 2006.



Sheet: 147 of 173



This map is reproduced from Ordnance Survey material with the permission of Her Majesty's Stationery Office (c) Crown copyright.

Unauthorised reproduction infringes Crown copyright and may lead to prosecution or civil proceedings." Cambridge City Council (Licence No. 100019730) 2006.



Sheet: 148 of 173



This map is reproduced from Ordnance Survey material with the permission of Her Majesty's Stationery Office (c) Crown copyright.
Unauthorised reproduction infringes Crown copyright and may lead to prosecution or civil proceedings." Cambridge City Council (Licence No. 100019730) 2006.



Sheet: 149 of 173

Item Ref: 02107

Rustat Road (RUSTAR), Coleridge [{35}] [{6}]

This map is reproduced from Ordnance Survey material with the permission of Her Majesty's Stationery Office (c) Crown copyright.

Unauthorised reproduction infringes Crown copyright and may lead to prosecution or civil proceedings." Cambridge City Council (Licence No. 100019730) 2006.



Sheet: 150 of 173



This map is reproduced from Ordnance Survey material with the permission of Her Majesty's Stationery Office (c) Crown copyright.
Unauthorised reproduction infringes Crown copyright and may lead to prosecution or civil proceedings." Cambridge City Council (Licence No. 100019730) 2006.



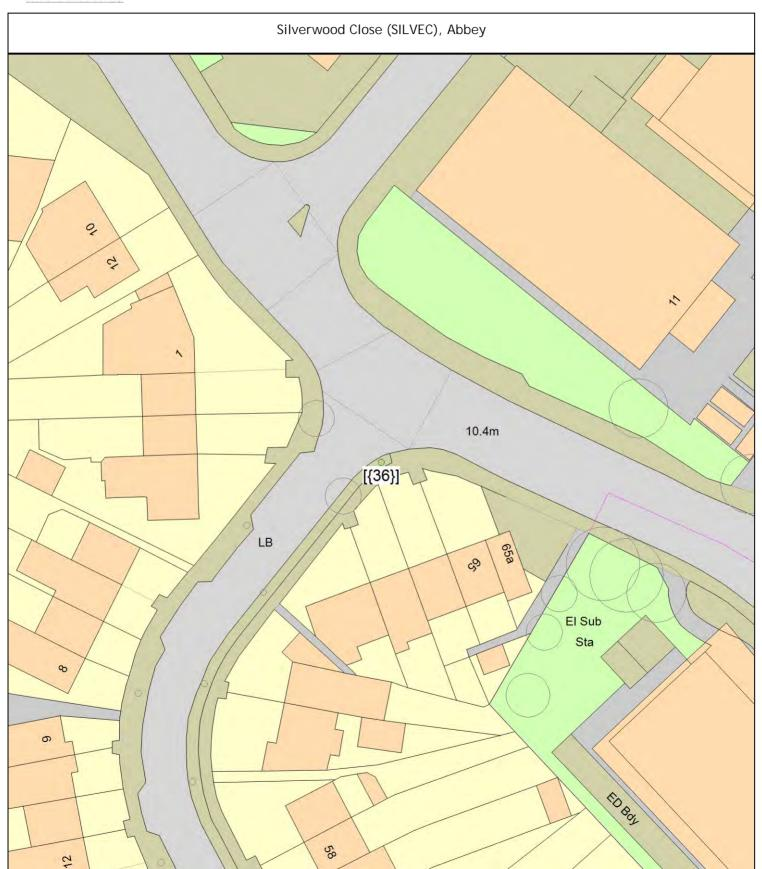
Sheet: 151 of 173



This map is reproduced from Ordnance Survey material with the permission of Her Majesty's Stationery Office (c) Crown copyright.
Unauthorised reproduction infringes Crown copyright and may lead to prosecution or civil proceedings." Cambridge City Council (Licence No. 100019730) 2006.



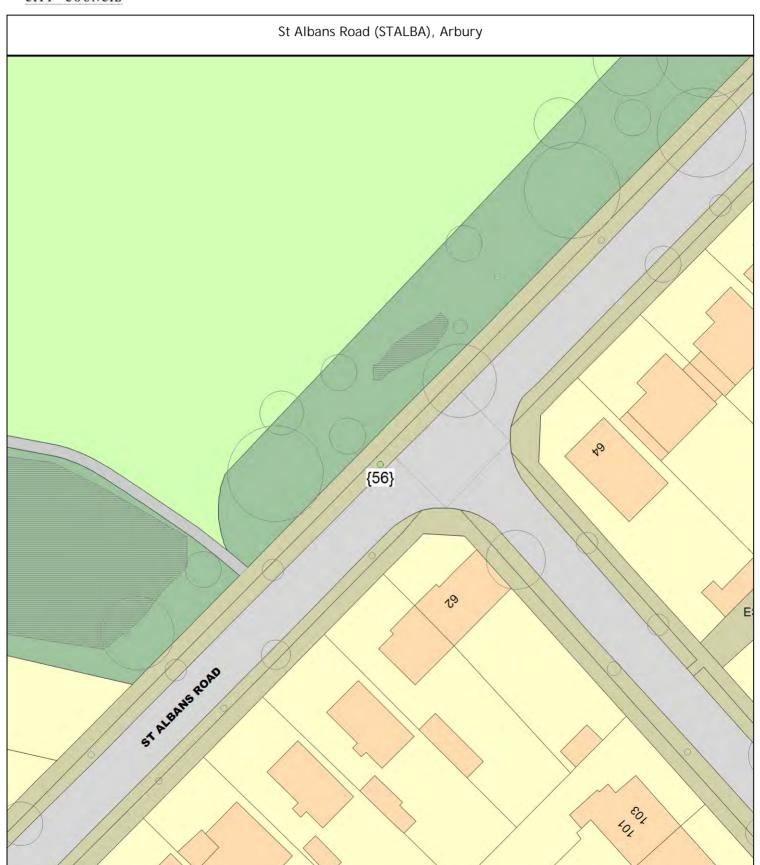
Sheet: 152 of 173



This map is reproduced from Ordnance Survey material with the permission of Her Majesty's Stationery Office (c) Crown copyright.
Unauthorised reproduction infringes Crown copyright and may lead to prosecution or civil proceedings." Cambridge City Council (Licence No. 100019730) 2006.



Sheet: 153 of 173



This map is reproduced from Ordnance Survey material with the permission of Her Majesty's Stationery Office (c) Crown copyright.
Unauthorised reproduction infringes Crown copyright and may lead to prosecution or civil proceedings." Cambridge City Council (Licence No. 100019730) 2006.



Sheet: 154 of 173



This map is reproduced from Ordnance Survey material with the permission of Her Majesty's Stationery Office (c) Crown copyright.
Unauthorised reproduction infringes Crown copyright and may lead to prosecution or civil proceedings." Cambridge City Council (Licence No. 100019730) 2006.



Sheet: 155 of 173



This map is reproduced from Ordnance Survey material with the permission of Her Majesty's Stationery Office (c) Crown copyright.
Unauthorised reproduction infringes Crown copyright and may lead to prosecution or civil proceedings." Cambridge City Council (Licence No. 100019730) 2006.



Sheet: 156 of 173

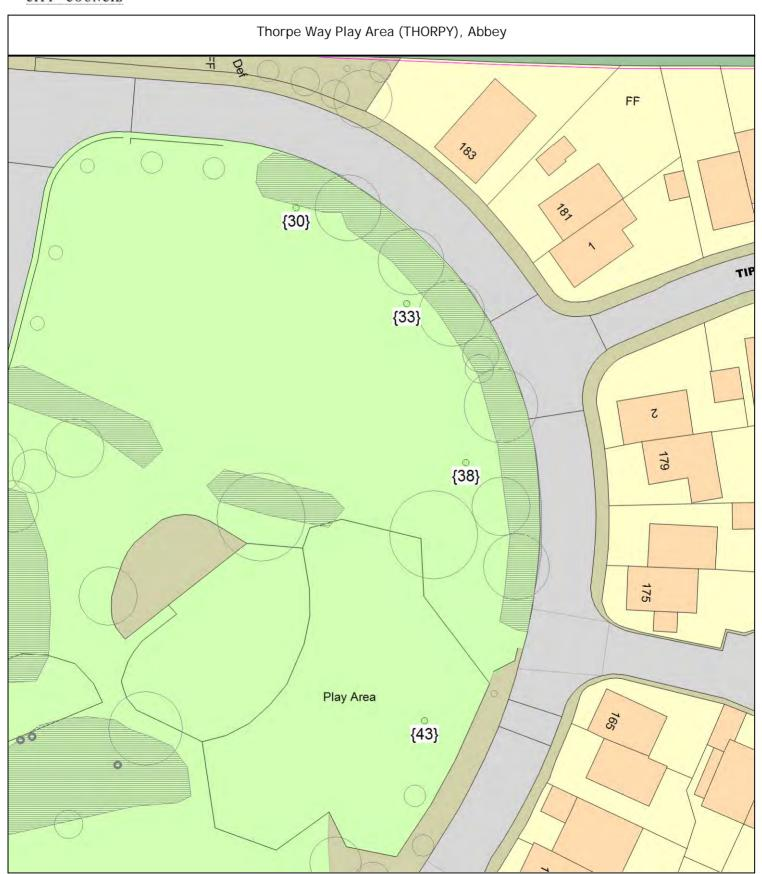


This map is reproduced from Ordnance Survey material with the permission of Her Majesty's Stationery Office (c) Crown copyright.
Unauthorised reproduction infringes Crown copyright and may lead to prosecution or civil proceedings." Cambridge City Council (Licence No. 100019730) 2006.



Sheet: 157 of 173

Item Ref: 02107





Sheet: 158 of 173



This map is reproduced from Ordnance Survey material with the permission of Her Majesty's Stationery Office (c) Crown copyright.

Unauthorised reproduction infringes Crown copyright and may lead to prosecution or civil proceedings." Cambridge City Council (Licence No. 100019730) 2006.



Sheet: 159 of 173



This map is reproduced from Ordnance Survey material with the permission of Her Majesty's Stationery Office (c) Crown copyright.
Unauthorised reproduction infringes Crown copyright and may lead to prosecution or civil proceedings." Cambridge City Council (Licence No. 100019730) 2006.



Sheet: 160 of 173

Item Ref: 02107





Sheet: 161 of 173



This map is reproduced from Ordnance Survey material with the permission of Her Majesty's Stationery Office (c) Crown copyright.
Unauthorised reproduction infringes Crown copyright and may lead to prosecution or civil proceedings." Cambridge City Council (Licence No. 100019730) 2006.



Sheet: 162 of 173



This map is reproduced from Ordnance Survey material with the permission of Her Majesty's Stationery Office (c) Crown copyright.
Unauthorised reproduction infringes Crown copyright and may lead to prosecution or civil proceedings." Cambridge City Council (Licence No. 100019730) 2006.



Sheet: 163 of 173



This map is reproduced from Ordnance Survey material with the permission of Her Majesty's Stationery Office (c) Crown copyright.
Unauthorised reproduction infringes Crown copyright and may lead to prosecution or civil proceedings." Cambridge City Council (Licence No. 100019730) 2006.



Sheet: 164 of 173



This map is reproduced from Ordnance Survey material with the permission of Her Majesty's Stationery Office (c) Crown copyright.

Unauthorised reproduction infringes Crown copyright and may lead to prosecution or civil proceedings." Cambridge City Council (Licence No. 100019730) 2006.



Sheet: 165 of 173

Item Ref: 02107





Sheet: 166 of 173

Item Ref: 02107





Sheet: 167 of 173

Item Ref: 02107





Sheet: 168 of 173



This map is reproduced from Ordnance Survey material with the permission of Her Majesty's Stationery Office (c) Crown copyright.
Unauthorised reproduction infringes Crown copyright and may lead to prosecution or civil proceedings." Cambridge City Council (Licence No. 100019730) 2006.



Sheet: 169 of 173

Item Ref: 02107





Sheet: 170 of 173

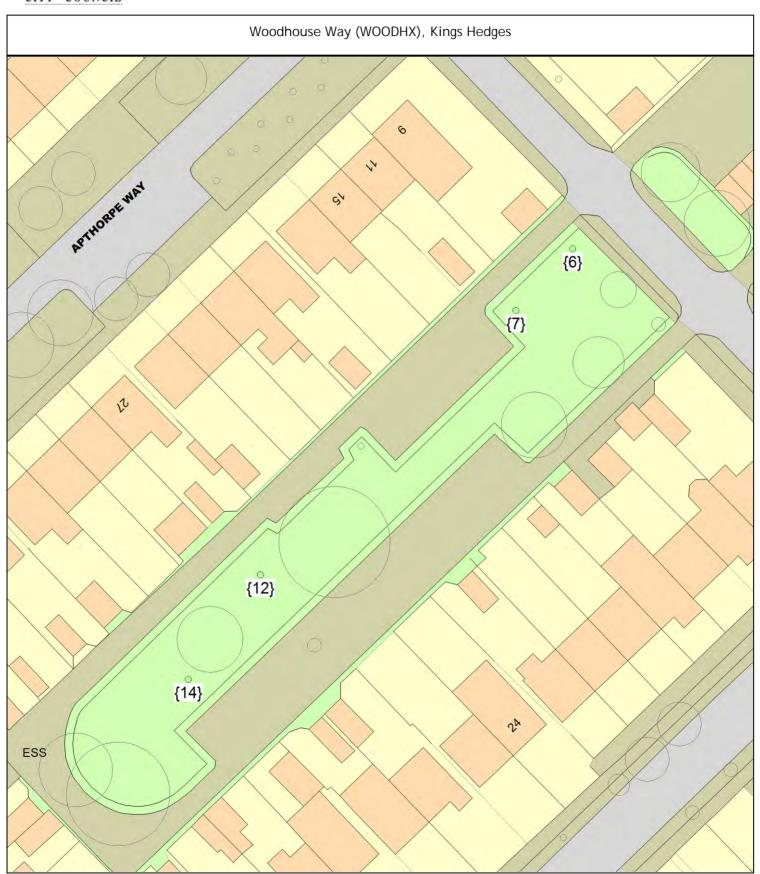


This map is reproduced from Ordnance Survey material with the permission of Her Majesty's Stationery Office (c) Crown copyright.

Unauthorised reproduction infringes Crown copyright and may lead to prosecution or civil proceedings." Cambridge City Council (Licence No. 100019730) 2006.



Sheet: 171 of 173



This map is reproduced from Ordnance Survey material with the permission of Her Majesty's Stationery Office (c) Crown copyright.
Unauthorised reproduction infringes Crown copyright and may lead to prosecution or civil proceedings." Cambridge City Council (Licence No. 100019730) 2006.



Sheet: 172 of 173

Item Ref: 02107

Wulfstan Way (WULFSW), Queen Ediths [{102}] [{49}]

This map is reproduced from Ordnance Survey material with the permission of Her Majesty's Stationery Office (c) Crown copyright.

Unauthorised reproduction infringes Crown copyright and may lead to prosecution or civil proceedings." Cambridge City Council (Licence No. 100019730) 2006.



Sheet: 173 of 173



This map is reproduced from Ordnance Survey material with the permission of Her Majesty's Stationery Office (c) Crown copyright.
Unauthorised reproduction infringes Crown copyright and may lead to prosecution or civil proceedings." Cambridge City Council (Licence No. 100019730) 2006.