

### PLANNED TREE MAINTENANCE

Tree Works Notification	С	created By:					
Public Scrutiny	D	Pate:					
Tree Works reference number and schedule title							
Wards included within p	anned works:						
Abbey	East Chesterton	Queen Ediths					
Arbury	Kings Hedges	Romsey					
Castle	Market	Trumpington					
Cherry Hinton	Newnham	West Chesterton					
Coleridge	Petersfield						
Within following Council Highways	Housing	Parks					
Size of schedule – based	on number of tree	s included witihin:					
Small ( < 10 trees)	Medium (11 - 50 trees)	Large ( > 50 trees)					
Brief description of the v							

PO Box 700, Cambridge, CB1 0JH

www.cambridge.gov.uk • Switchboard: 01223 457000



### Tree Works Notification

For tree works submitted under a 'Tree Works Notification' I refer you to Policy GM3 of the Cambridge City Council Citywide Tree Strategy 2016-2026 Part 2:

"All planned tree works will be published on the Council website and through site notices for the community to access at least 20 working days before implementation. The council sees this as an important tool for communicating to the local community about tree work planned for their area and the reasons why the works are necessary." https://www.cambridge.gov.uk/tree-strategy

The notification period will run for 20 days from the date of publication of the schedule.

The majority of the works contained within these schedules consists of minor pruning to address health and safety issues, or more significant works to remove trees that are obviously dead, dying or diseased, or replacement planting for trees that have been removed.

A brief outline of the planned works can be found in the table shown above however; full details of the planned works can be found within the attached schedules and maps.

Please note: where trees are due to be felled, these are marked on site with green tape.

### **Public Scrutiny**

For tree works submitted for 'Public Scrutiny' A brief outline of the planned works which we wish to be publicly scrutinised can be found within the attached schedules and maps which will be available for ten working days following the date of publication.

The planned works could involve either removing healthy trees over 75mm in diameter as measured at 1.5m above ground level and/or any tree work or batch of works that will have a significant impact on the landscape character of an area as assessed by an arboricultural officer. This will include crown reductions of over 30% in branch length on trees that have not previously been reduced.

The table above provides details of the works which are open for public scrutiny, please note that some tree works schedules may contain other works in other service areas than those open to this level of scrutiny. The following details only relate to the significant works considered for scrutiny. Please note: where trees are

due to be felled, these are clearly marked on site with green tape.

I refer you to Policy GM5 of the Cambridge City Council <u>Citywide Tree Strategy</u> <u>2016-2026 Part 2</u>:

"When considering tree works on City Council land, the Council will invite resident and stakeholder comment regarding the following kinds of work:

- a) Any tree work which will have a significant impact on the character of an area.
- b) Felling healthy trees of over 75mm diameter"

If you wish to make a comment about any of the works proposed, please submit them via this link: <u>Comment on a tree work schedule</u>. All unresolved objections to tree work subject to public scrutiny will be determined by the relevant Executive Councillor.



Sheet: 1 of 25

### ARBORICULTURAL WORKS ORDER

Works Order

Item Ref: 02070

Location:	Order no/ref:
Monthly LWO July 23	Contract/Client Ref: Item created: 01 August 2023
	Priority of works:
	Start on/after:
Site type:	Complete by:

Tree/Item code Species/Work required	Rate	Quantity	Cost
Arbury Town Park (ARBURU), Arbury			
SgI/142 (502016) Prunus (Unspecified) (Prunus species) RBR Rem - tree by root		1 tree	0.00
Atkins Close (ATKINC), Kings Hedges			
Sgl/47 (241516) Apple (Flowering Crab) (Malus x purpurea) r/o 85 CRB C/R - to clear building by 1m CRW C/R - to clear BT wire by 0.5m reduce branch on phone line by 2-3m		1 tree 1 tree	0.00 0.00
Barnwell Road (BARNWR), Abbey			
Sgl/76 (011016) Prunus (Unspecified) (Prunus species) opposite 147 RFR Rem - tree for replant		1 tree	0.00
Sgl/281 (011332) Prunus (Wild Cherry) (Prunus avium) see plan RFR Rem - tree for replant		1 tree	0.00
Barnwell Road NR East (BRNRE), Abbey			
Grp/14 (363236) Various species (Various species) Back Garden of Nuttings Road CRR C/R - roadside by (x 12 tree) - Reduce all canopies between bridge and lamp column L3RJG back by 3 - 4m back from roadside.	I	12 trees	0.00

trees are primarily made up of cherry plum.



ARBORICULTURAL WORKS ORDER

Sheet: 2 of 25

Works Order

Item Ref: 02070

Tree/Item code	Species/Work required	Rate	Quantity	Cost
Barnwell Road Subwa	y (BARNWS), Abbey			
SgI/1 (960200) CRR C/R - n	Prunus (Unspecified) (Prunus species) directly opposite 282 badside by 4m		1 tree	0.00
Chapel Street (CHAPE	ES), East Chesterton			
SgI/2 (045448) RFR Rem - 1	Alder (Grey) (Alnus incana) Chapel St entrance cree for replant		1 tree	0.00
Ditton Fields (DITTOF	), Abbey			
SgI/25 (011684) RFR Rem - 1	Birch (Silver) (Betula pendula) o/s 67 cree for replant		1 tree	0.00
Empty Common (EMP	ALT), Trumpington			
Sgl/113 (515244) CRB C/R - tr	Maple (Sycamore) (Acer pseudoplatanus) o clear building by 1.5-2m		1 tree	0.00
	Maple (Sycamore) (Acer pseudoplatanus) y 3-4m reduce whole crown as tree is unstable growing out cedge. future tree management will be for habitat.		1 tree	0.00
	b clear building by 2m		1 tree	0.00
	Hazel (Common) (Corylus avellana) ardenside by 1.5-2m o clear building by 1.5-2m		1 tree 1 tree	0.00 0.00
	Maple (Sycamore) (Acer pseudoplatanus) ardenside by 1.5-2m o clear building by 1.5-2m		1 tree 1 tree	0.00 0.00

Fallowfield (FALLOW), East Chesterton

SgI/50 (043944)	Prunus (Unspecified) (Prunus species) o/s 120		
RST Rem -	stump	1 tree	0.00



ARBORICULTURAL WORKS ORDER

Sheet: 3 of 25

Works Order

Tree/Item code Species/Work required	Rate	Quantity	Cost
			)
Gunhild Court (GUNHID), Queen Ediths			
Sgl/12 (325004) Maple (Sycamore Cv.) (Acer pseudoplatanus 'Negenia') planter CRG C/R - gardenside by back to boundary	o/s 22/	23 1 tree	0.00
Lichfield Road (LICHFS), Coleridge			
Sgl/231 (185548) *Shrub* (*Shrub*) side of garage 87 Neville rd budlia RKR Rem - tree and kill root dying Budlia growing next to garage		1 tree	0.00
Madingley Road (MADINR), Castle			
Sgl/94 (123356) Ash (Raywood / Claret) (Fraxinus angustifolia 'Raywood') RFR Rem - tree for replant		1 tree	0.00
Northfield Avenue (NORTHA), Kings Hedges			
Sgl/6 (230820) Sorbus (Rowan) (Sorbus aucuparia) See plan RBR Rem - tree by root dead tree		1 tree	0.00
Sgl/7 (230808) Maple (Norway) (Acer platanoides) See plan			
CL5 Crown lift to 5m CLH C/L - over highway to 3.5-4.5m		1 tree 1 tree	0.00
CRG C/R - gardenside by 1-2m		1 tree	0.00
Ovford Dood (OVEODD) Castle			
Oxford Road (OXFORR), Castle			
Sgl/3 (941008) Maple (Field) (Acer campestre)		1 4	
RPT Replace stake RVP Retie tree tie to prevent rubbing		1 tree 1 tree	0.00
			5.00
Sgl/4 (941012) Maple (Field) (Acer campestre)			
RPT Replace stake RVP Retie tree tie to prevent rubbing		1 tree 1 tree	0.00
Ave note the to provent habbing		1 1 00	0.00



Sheet: 4 of 25

#### ARBORICULTURAL WORKS ORDER

Works Order

Tree/Item code Species/Work required	Rate	Quantity	Cost
Paradise Nature Reserve (PARADN), Newnham			
Sgl/43 (007992) Ash (Common) (Fraxinus excelsior) CLW C/L - over highway to 5m		1 tree	0.00
St Albans Road (STALBA), Arbury			
Sgl/13 (092848) Sorbus (Rowan Cv.) (Sorbus aucuparia Cv.) o/s 11 RFR Rem - tree for replant		1 tree	0.00
Trumpington Recreation Ground (TRUMPV), Trumpington			
Sgl/92 (535452) Prunus (Wild Cherry) (Prunus avium) RFR Rem - tree for replant		1 tree	0.00
Wentworth Road (WENTWR), Castle			
Sgl/5 (941200) Pear (Callery Cv.) (Pyrus calleryana 'Chanticleer') RPT Replace stake RVP Retie tree tie to prevent rubbing		1 tree 1 tree	0.00
Sgl/6 (941204) Pear (Callery Cv.) (Pyrus calleryana 'Chanticleer') RPT Replace stake RVP Retie tree tie to prevent rubbing		1 tree 1 tree	0.00
Blackhall Road			
Sgl/5 (081616) Birch (Silver) (Betula pendula) s/o 2 RFR Rem - tree for replant		1 tree	0.00
Ashbury Close			
Sgl/4 (190276) Prunus (Wild Cherry) (Prunus avium) opp 1/2 RFR Rem - tree for replant		1 tree	0.00



Sheet: 5 of 25

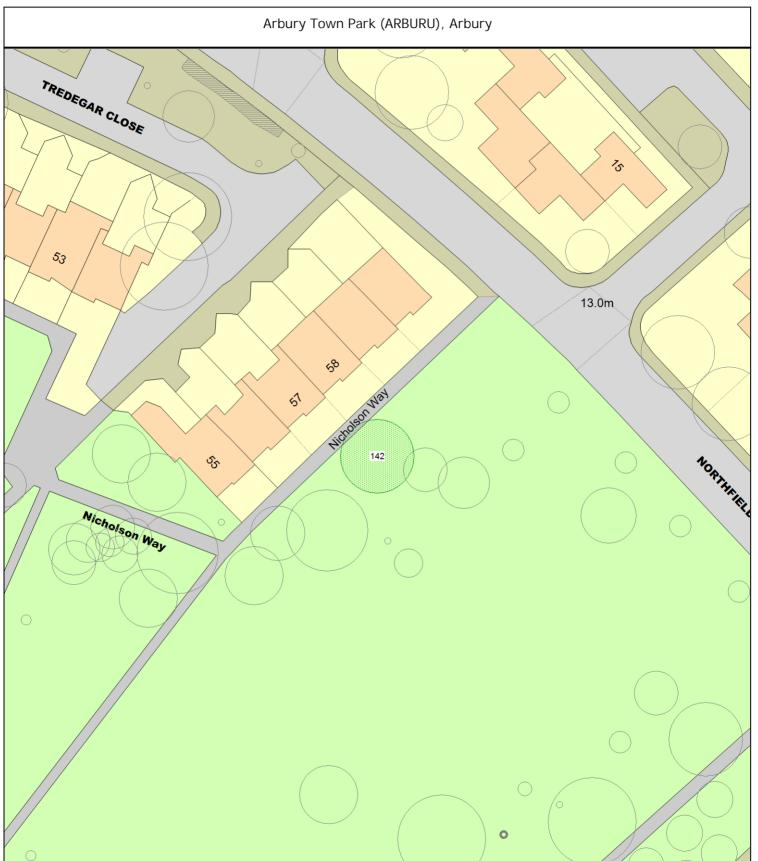
#### ARBORICULTURAL WORKS ORDER

Works Order

	Expenditure code not specified	
Schedule ite	em analysis :-	
CLH	C/L - over highway to 3.5-4.5m	1 tree @ 0.00
CLW	C/L - over highway to 5m	1 tree @ 0.00
CRB	C/R - to clear building by	5 trees @ 0.00
CRG	C/R - gardenside by	4 trees @ 0.00
CRR	C/R - roadside by	13 trees @ 0.00
CRT	C/R - by	1 tree @ 0.00
CRW	C/R - to clear BT wire by 0.5m	1 tree @ 0.00
RBR	Rem - tree by root	2 trees @ 0.00
RFR	Rem - tree for replant	9 trees @ 0.00
RKR	Rem - tree and kill root	1 tree @ 0.00
RST	Rem - stump	1 tree @ 0.00
RVP	Retie tree tie to prevent rubbing	4 trees @ 0.00

Contractor:		Total o	cost: 0.0	00
	• Empty Common Allotments: Trees are at the very far end adjacent the Community Garden https://w3w.co/frock.faded.crop			
	• Paradise Island: Tree is at the bottom of Owlstone Road in the nature reserve. https://w3w.co/stow.poem.dunes	Issued by:		
			Kenny McGrege	or



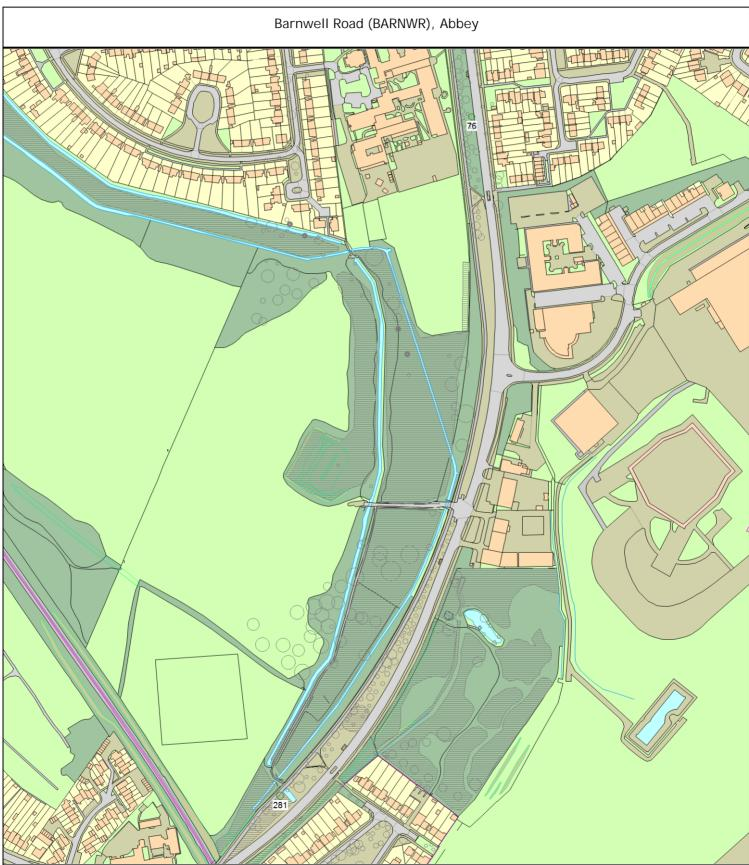


This map is reproduced from Ordnance Survey material with the permission of Her Majesty's Stationery Office (c) Crown copyright. Unauthorised reproduction infringes Crown copyright and may lead to prosecution or civil proceedings." Cambridge City Council (Licence No. 100019730) 2006.



This map is reproduced from Ordnance Survey material with the permission of Her Majesty's Stationery Office (c) Crown copyright. Unauthorised reproduction infringes Crown copyright and may lead to prosecution or civil proceedings." Cambridge City Council (Licence No. 100019730) 2006.





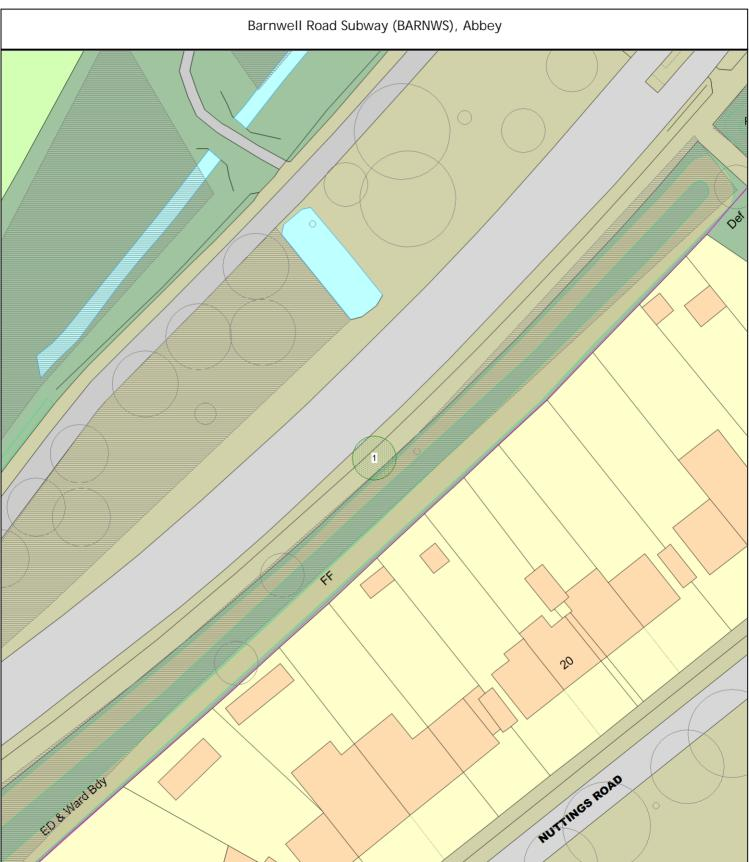
This map is reproduced from Ordnance Survey material with the permission of Her Majesty's Stationery Office (c) Crown copyright. Unauthorised reproduction infringes Crown copyright and may lead to prosecution or civil proceedings." Cambridge City Council (Licence No. 100019730) 2006.





This map is reproduced from Ordnance Survey material with the permission of Her Majesty's Stationery Office (c) Crown copyright. Unauthorised reproduction infringes Crown copyright and may lead to prosecution or civil proceedings." Cambridge City Council (Licence No. 100019730) 2006.





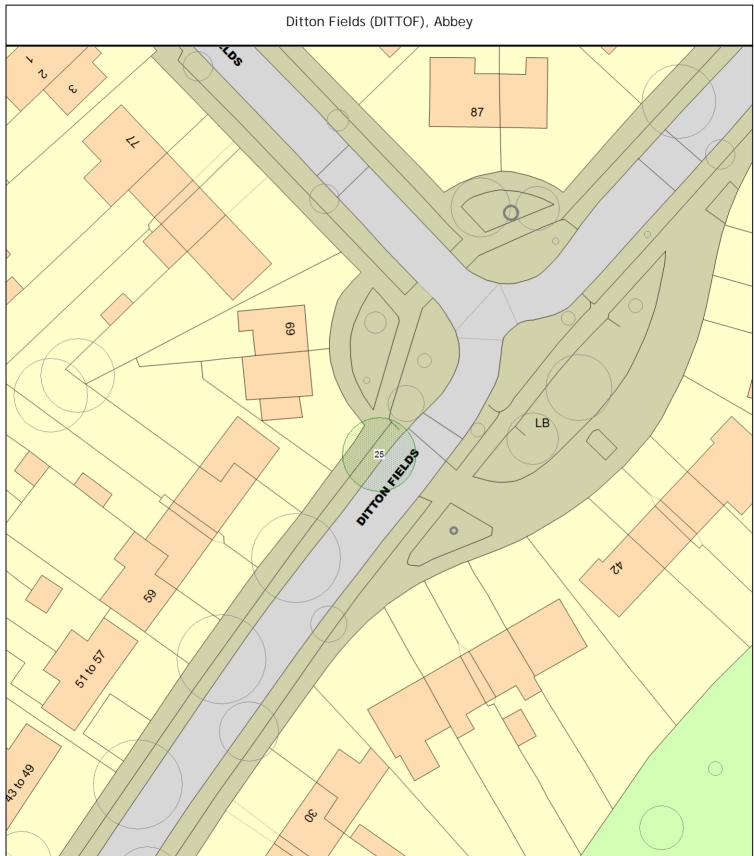
This map is reproduced from Ordnance Survey material with the permission of Her Majesty's Stationery Office (c) Crown copyright. Unauthorised reproduction infringes Crown copyright and may lead to prosecution or civil proceedings." Cambridge City Council (Licence No. 100019730) 2006.





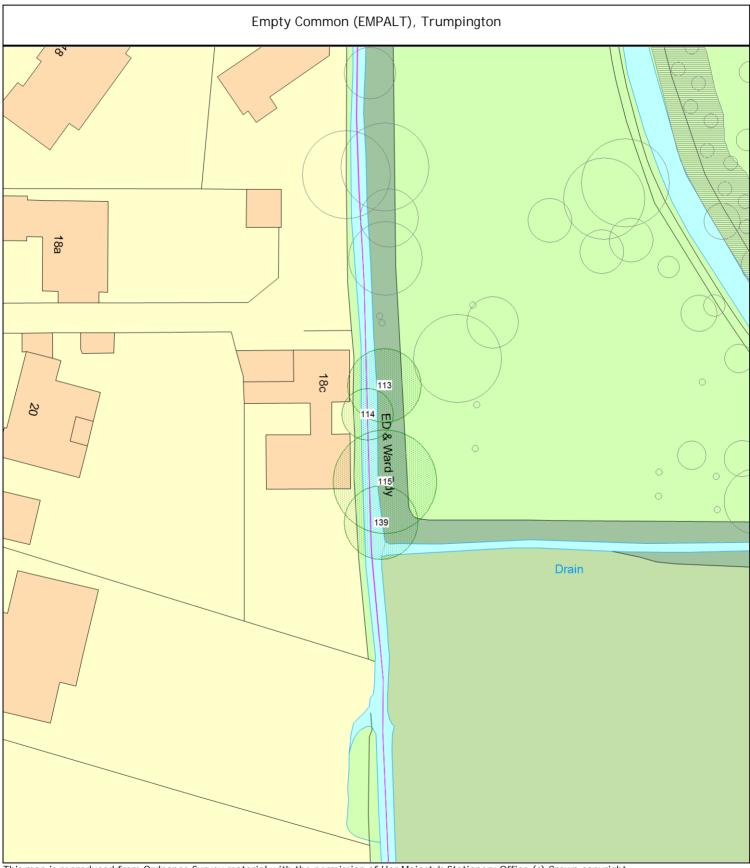
This map is reproduced from Ordnance Survey material with the permission of Her Majesty's Stationery Office (c) Crown copyright. Unauthorised reproduction infringes Crown copyright and may lead to prosecution or civil proceedings." Cambridge City Council (Licence No. 100019730) 2006.





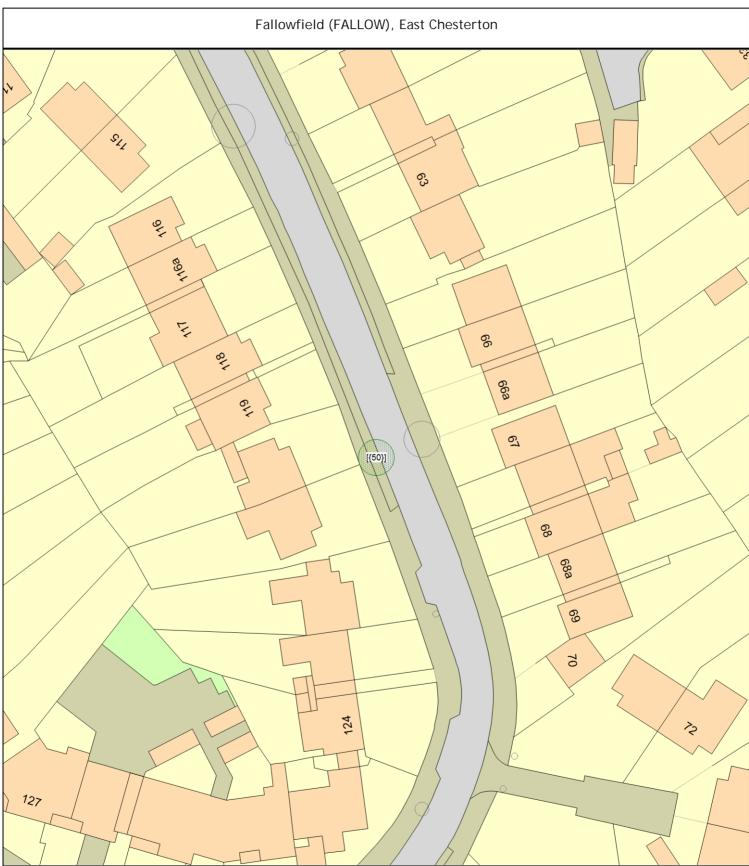
This map is reproduced from Ordnance Survey material with the permission of Her Majesty's Stationery Office (c) Crown copyright. Unauthorised reproduction infringes Crown copyright and may lead to prosecution or civil proceedings." Cambridge City Council (Licence No. 100019730) 2006.

# CAMBRIDGE CITY COUNCIL



This map is reproduced from Ordnance Survey material with the permission of Her Majesty's Stationery Office (c) Crown copyright. Unauthorised reproduction infringes Crown copyright and may lead to prosecution or civil proceedings." Cambridge City Council (Licence No. 100019730) 2006.

# CAMBRIDGE CITY COUNCIL

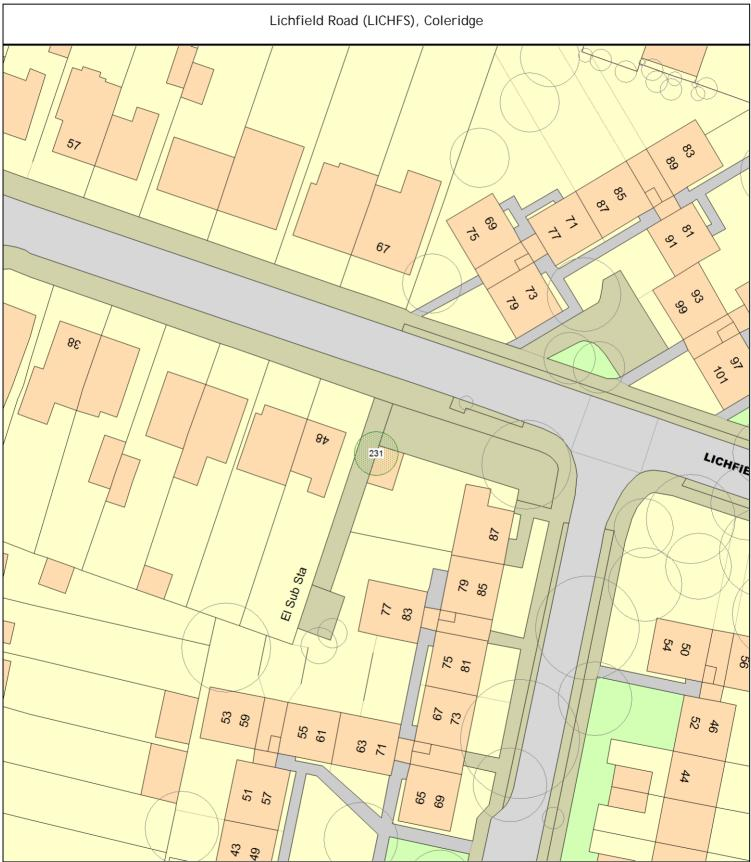


This map is reproduced from Ordnance Survey material with the permission of Her Majesty's Stationery Office (c) Crown copyright. Unauthorised reproduction infringes Crown copyright and may lead to prosecution or civil proceedings." Cambridge City Council (Licence No. 100019730) 2006.



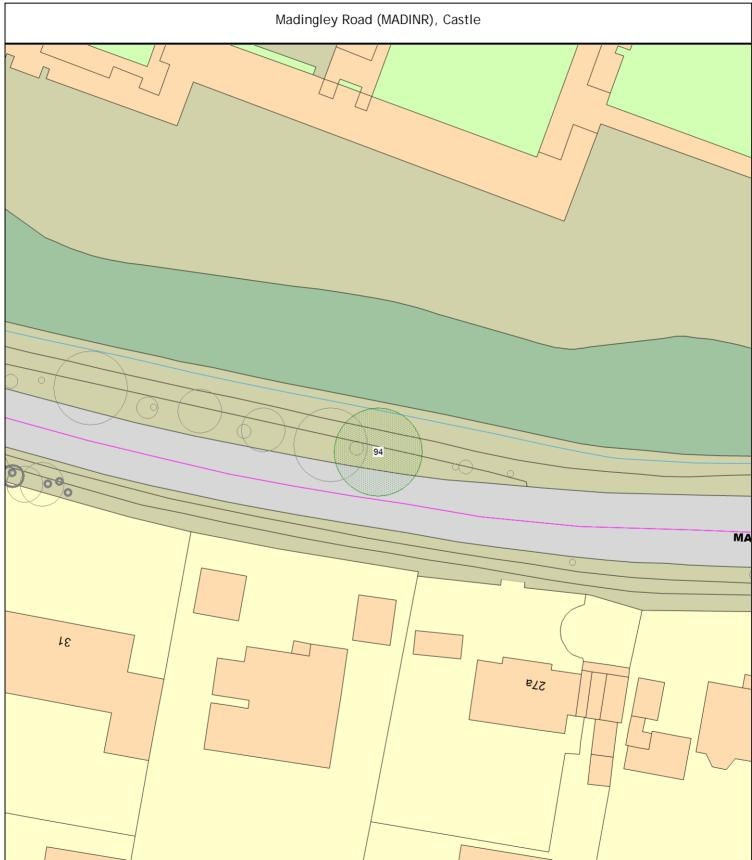
This map is reproduced from Ordnance Survey material with the permission of Her Majesty's Stationery Office (c) Crown copyright. Unauthorised reproduction infringes Crown copyright and may lead to prosecution or civil proceedings." Cambridge City Council (Licence No. 100019730) 2006.





This map is reproduced from Ordnance Survey material with the permission of Her Majesty's Stationery Office (c) Crown copyright. Unauthorised reproduction infringes Crown copyright and may lead to prosecution or civil proceedings." Cambridge City Council (Licence No. 100019730) 2006.





This map is reproduced from Ordnance Survey material with the permission of Her Majesty's Stationery Office (c) Crown copyright. Unauthorised reproduction infringes Crown copyright and may lead to prosecution or civil proceedings." Cambridge City Council (Licence No. 100019730) 2006.





This map is reproduced from Ordnance Survey material with the permission of Her Majesty's Stationery Office (c) Crown copyright. Unauthorised reproduction infringes Crown copyright and may lead to prosecution or civil proceedings." Cambridge City Council (Licence No. 100019730) 2006.

# CAMBRIDGE CITY COUNCIL



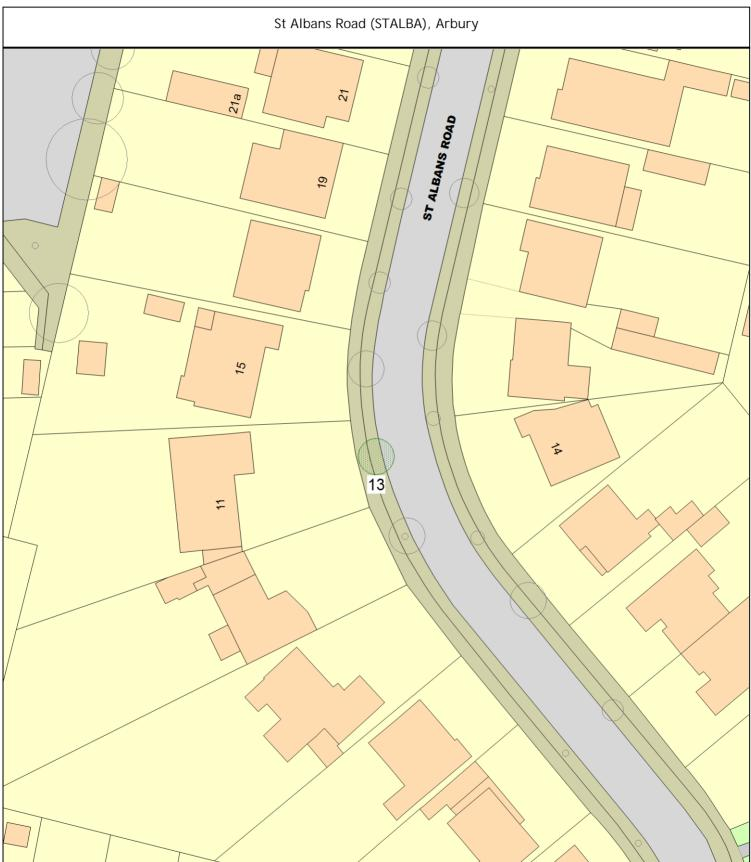
This map is reproduced from Ordnance Survey material with the permission of Her Majesty's Stationery Office (c) Crown copyright. Unauthorised reproduction infringes Crown copyright and may lead to prosecution or civil proceedings." Cambridge City Council (Licence No. 100019730) 2006.





This map is reproduced from Ordnance Survey material with the permission of Her Majesty's Stationery Office (c) Crown copyright. Unauthorised reproduction infringes Crown copyright and may lead to prosecution or civil proceedings." Cambridge City Council (Licence No. 100019730) 2006.





This map is reproduced from Ordnance Survey material with the permission of Her Majesty's Stationery Office (c) Crown copyright. Unauthorised reproduction infringes Crown copyright and may lead to prosecution or civil proceedings." Cambridge City Council (Licence No. 100019730) 2006.

# CAMBRIDGE CITY COUNCIL



This map is reproduced from Ordnance Survey material with the permission of Her Majesty's Stationery Office (c) Crown copyright. Unauthorised reproduction infringes Crown copyright and may lead to prosecution or civil proceedings." Cambridge City Council (Licence No. 100019730) 2006.





This map is reproduced from Ordnance Survey material with the permission of Her Majesty's Stationery Office (c) Crown copyright. Unauthorised reproduction infringes Crown copyright and may lead to prosecution or civil proceedings." Cambridge City Council (Licence No. 100019730) 2006.





This map is reproduced from Ordnance Survey material with the permission of Her Majesty's Stationery Office (c) Crown copyright. Unauthorised reproduction infringes Crown copyright and may lead to prosecution or civil proceedings." Cambridge City Council (Licence No. 100019730) 2006.





This map is reproduced from Ordnance Survey material with the permission of Her Majesty's Stationery Office (c) Crown copyright. Unauthorised reproduction infringes Crown copyright and may lead to prosecution or civil proceedings." Cambridge City Council (Licence No. 100019730) 2006.