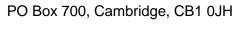


PLANNED TREE MAINTENANCE

Tree Works Notification			Created	l By:					
Public Scrutiny			Date:						
Tree Works reference number and schedule title									
Wards included within planned works:									
Abbey		East Chestertor	n	Que	en Ediths				
Arbury		Kings Hedges		Romsey					
Castle		Market		Trumpington					
Cherry Hinton		Newnham		West Chesterton					
Coleridge		Petersfield							
Within following Council service areas:									
Highways		Housing		Parks					
Size of schedule	– based	1	ees inclu	uded v	witihin:				
Small		Medium		Large					
(< 10 trees)		(11 - 50 trees)		(> 50	O trees)				
Brief description of the works									



www.cambridge.gov.uk • Switchboard: 01223 457000



Tree Works Notification

For tree works submitted under a 'Tree Works Notification' I refer you to Policy GM3 of the Cambridge City Council Citywide Tree Strategy 2016-2026 Part 2:

"All planned tree works will be published on the Council website and through site notices for the community to access at least 20 working days before implementation. The council sees this as an important tool for communicating to the local community about tree work planned for their area and the reasons why the works are necessary." https://www.cambridge.gov.uk/tree-strategy

The notification period will run for 20 days from the date of publication of the schedule.

The majority of the works contained within these schedules consists of minor pruning to address health and safety issues, or more significant works to remove trees that are obviously dead, dying or diseased, or replacement planting for trees that have been removed.

A brief outline of the planned works can be found in the table shown above however; full details of the planned works can be found within the attached schedules and maps.

Please note: where trees are due to be felled, these are marked on site with green tape.

Public Scrutiny

For tree works submitted for 'Public Scrutiny' A brief outline of the planned works which we wish to be publicly scrutinised can be found within the attached schedules and maps which will be available for ten working days following the date of publication.

The planned works could involve either removing healthy trees over 75mm in diameter as measured at 1.5m above ground level and/or any tree work or batch of works that will have a significant impact on the landscape character of an area as assessed by an arboricultural officer. This will include crown reductions of over 30% in branch length on trees that have not previously been reduced.

The table above provides details of the works which are open for public scrutiny, please note that some tree works schedules may contain other works in other service areas than those open to this level of scrutiny. The following details only relate to the significant works considered for scrutiny. Please note: where trees are

due to be felled, these are clearly marked on site with green tape.

I refer you to Policy GM5 of the Cambridge City Council <u>Citywide Tree Strategy</u> 2016-2026 Part 2:

"When considering tree works on City Council land, the Council will invite resident and stakeholder comment regarding the following kinds of work:

- a) Any tree work which will have a significant impact on the character of an area.
- b) Felling healthy trees of over 75mm diameter"

If you wish to make a comment about any of the works proposed, please submit them via this link: <u>Comment on a tree work schedule</u>. All unresolved objections to tree work subject to public scrutiny will be determined by the relevant Executive Councillor.



Cambridge CC

ARBORICULTURAL WORKS ORDER

Sheet: 1 of 6 Works Order

02045

Item Ref:

Location:

LWO Coldhams Lane Elm Fells

Order no/ref:

Contract/Client Ref:

Item created: 12 June 2023

Priority of works: Start on/after: Complete by:

Site type:

Tree/Item code Species/Work required Rate

Quantity

Cost

Coldhams Lane (COLDHM), Cherry Hinton

SqI/189 (362012) Elm (Unspecified) (Ulmus species) opp entrance to cherry tree apartments CLEAR PRUNE TO CLEAR - cut back from highway.

1 tree

Elm (Unspecified) (Ulmus species) opp whitebeam SgI/190 (362016)

CLEAR PRUNE TO CLEAR - cut back from highway.

1 tree

SqI/191 (362020) Elm (Unspecified) (Ulmus species) see map

CLEAR PRUNE TO CLEAR - cut back from highway.

1 tree

SgI/192 (362024) Elm (Unspecified) (Ulmus species) see map

RT1 Fell or dismantle the tree. Leave stump at 1m above ground level

1 tree

SqI/193 (362028) Elm (Unspecified) (Ulmus species) see map

RT1 Fell or dismantle the tree. Leave stump at 1m above ground level

1 tree

SqI/194 (362032) Elm (Unspecified) (Ulmus species) see map

RT1 Fell or dismantle the tree. Leave stump at 1m above ground level

1 tree

Elm (Unspecified) (Ulmus species) see map SqI/195 (362036)

RT1 Fell or dismantle the tree. Leave stump at 1m above ground level

1 tree

SqI/196 (362040) Elm (Unspecified) (Ulmus species) opp entrance to storage king

RT1 Fell or dismantle the tree. Leave stump at 1m above ground level

1 tree

SgI/197 (362044) Elm (Unspecified) (Ulmus species) see map

RT1 Fell or dismantle the tree. Leave stump at 1m above ground level

1 tree

SqI/198 (362048) Elm (Unspecified) (Ulmus species) see map

RT1 Fell or dismantle the tree. Leave stump at 1m above ground level

1 tree

SqI/199 (362052) Elm (Unspecified) (Ulmus species) see map

RT1 Fell or dismantle the tree. Leave stump at 1m above ground level

1 tree

SgI/200 (362056) Elm (Unspecified) (Ulmus species) see map

RT1 Fell or dismantle the tree. Leave stump at 1m above ground level

1 tree



Cambridge CC ARBORICULTURAL WORKS ORDER

Sheet: 2 of 6 Works Order

Item Ref: 02045

Tree/Item code	Species/Work required	Rate	Quantity	Cost
SgI/201 (362060) RT1 FeII or	Elm (Unspecified) (Ulmus species) see map dismantle the tree. Leave stump at 1m above ground level		1 tree	
SgI/203 (362064) RT1 Fell or	Elm (Unspecified) (Ulmus species) see map dismantle the tree. Leave stump at 1m above ground level		1 tree	
SgI/204 (362068) RT1 FeII or	Elm (Unspecified) (Ulmus species) see map dismantle the tree. Leave stump at 1m above ground level		1 tree	
SgI/205 (362072)	Elder (Common) (Sambucus nigra) leaning on lampost L71F	RJD near c	ement	
RGL Rem -	works entran tree to ground level		1 tree	0.00

Expenditure code analysis:-

Expenditure code not specified

Schedule item analysis :-

RGL Rem - tree to ground level 1 tree @ 0.00

Contractor:	Total cost:	0.00

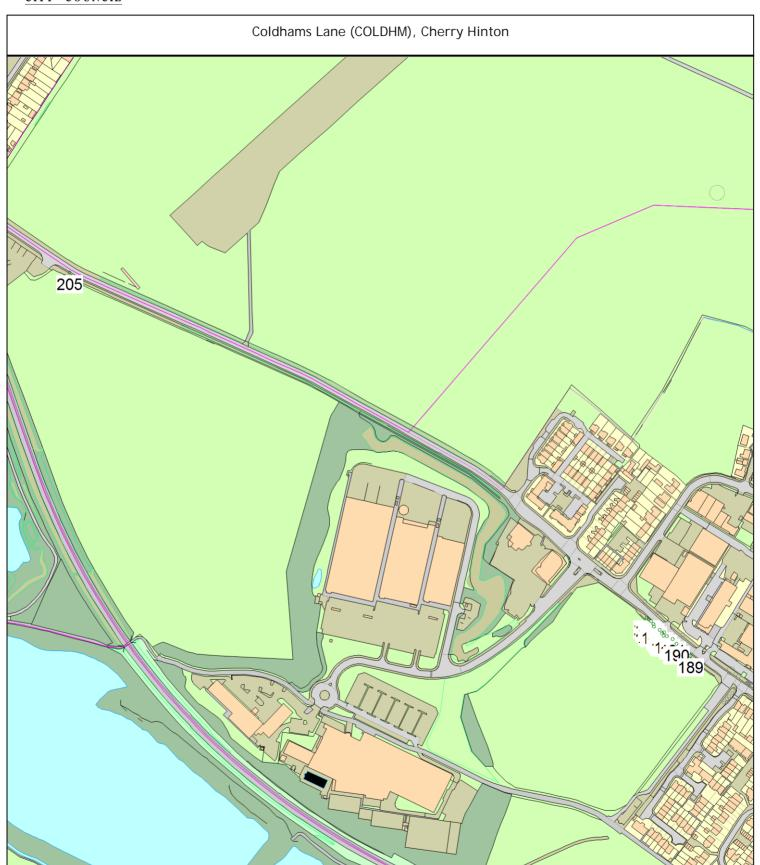
Issued by:

Jake Camilleri



Sheet: 3 of 6

Item Ref: 02045

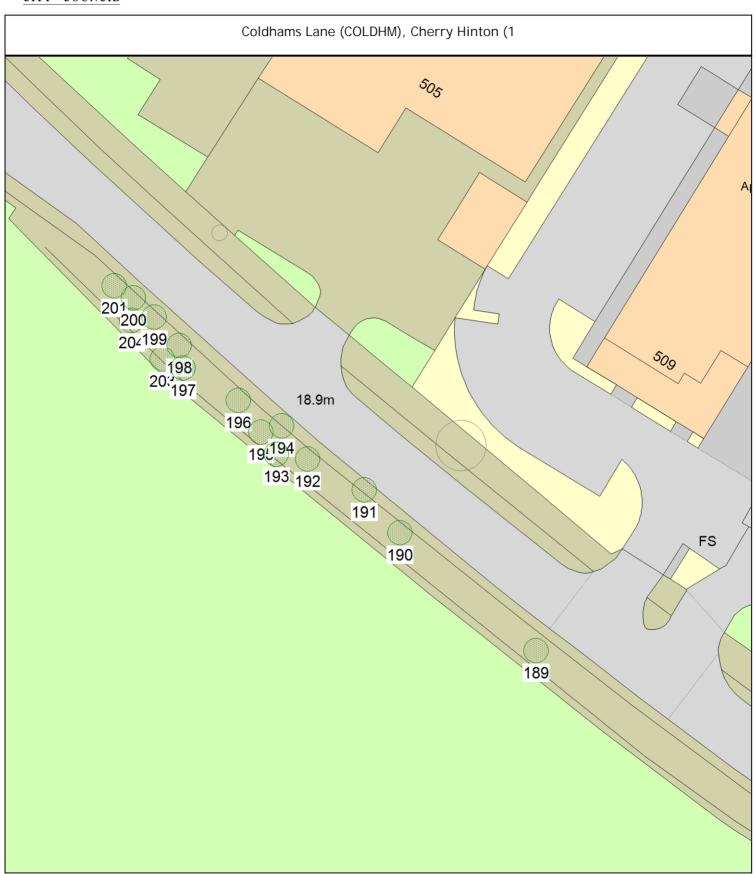


This map is reproduced from Ordnance Survey material with the permission of Her Majesty's Stationery Office (c) Crown copyright.
Unauthorised reproduction infringes Crown copyright and may lead to prosecution or civil proceedings." Cambridge City Council (Licence No. 100019730) 2006.



Sheet: 4 of 6

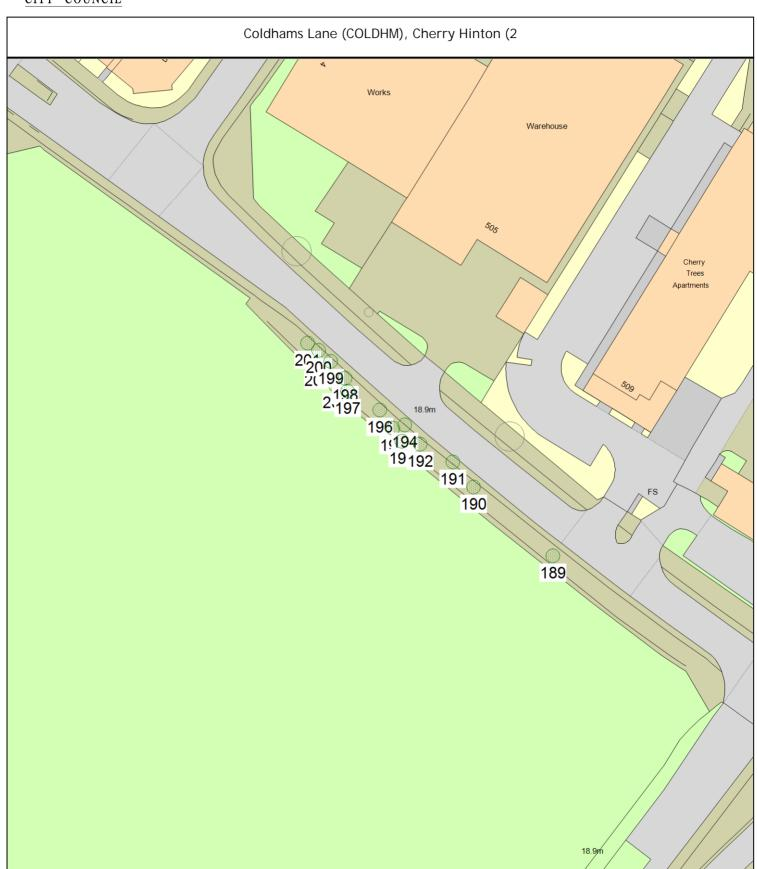
Item Ref: 02045





Sheet: 5 of 6

Item Ref: 02045



This map is reproduced from Ordnance Survey material with the permission of Her Majesty's Stationery Office (c) Crown copyright.

Unauthorised reproduction infringes Crown copyright and may lead to prosecution or civil proceedings." Cambridge City Council (Licence No. 100019730) 2006.



Sheet: 6 of 6

Item Ref: 02045

