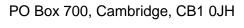


PLANNED TREE MAINTENANCE

Tree Works Notification			Created	d By:		
Public Scrutiny			Date:			
Tree Works refer	Tree Works reference number and schedule title					
Wards included v	within nla	anned works:				
	Within pie					
Abbey		East Chestertor	า		en Ediths	
Arbury		Kings Hedges		Rom		
Castle		Market			pington	
Cherry Hinton		Newnham		West	Chesterton	
Coleridge		Petersfield				
Within following Highways	Within following Council service areas: Highways Housing Parks					
Size of schedule	- based		ees incl			
Small		Medium		Large		
(< 10 trees)		(11 - 50 trees)			Otrees)	
Brief description of the works						



www.cambridge.gov.uk • Switchboard: 01223 457000



Tree Works Notification

For tree works submitted under a 'Tree Works Notification' I refer you to Policy GM3 of the Cambridge City Council Citywide Tree Strategy 2016-2026 Part 2:

"All planned tree works will be published on the Council website and through site notices for the community to access at least 20 working days before implementation. The council sees this as an important tool for communicating to the local community about tree work planned for their area and the reasons why the works are necessary." https://www.cambridge.gov.uk/tree-strategy

The notification period will run for 20 days from the date of publication of the schedule.

The majority of the works contained within these schedules consists of minor pruning to address health and safety issues, or more significant works to remove trees that are obviously dead, dying or diseased, or replacement planting for trees that have been removed.

A brief outline of the planned works can be found in the table shown above however; full details of the planned works can be found within the attached schedules and maps.

Please note: where trees are due to be felled, these are marked on site with green tape.

Public Scrutiny

For tree works submitted for 'Public Scrutiny' A brief outline of the planned works which we wish to be publicly scrutinised can be found within the attached schedules and maps which will be available for ten working days following the date of publication.

The planned works could involve either removing healthy trees over 75mm in diameter as measured at 1.5m above ground level and/or any tree work or batch of works that will have a significant impact on the landscape character of an area as assessed by an arboricultural officer. This will include crown reductions of over 30% in branch length on trees that have not previously been reduced.

The table above provides details of the works which are open for public scrutiny, please note that some tree works schedules may contain other works in other service areas than those open to this level of scrutiny. The following details only relate to the significant works considered for scrutiny. Please note: where trees are

due to be felled, these are clearly marked on site with green tape.

I refer you to Policy GM5 of the Cambridge City Council <u>Citywide Tree Strategy</u> 2016-2026 Part 2:

"When considering tree works on City Council land, the Council will invite resident and stakeholder comment regarding the following kinds of work:

- a) Any tree work which will have a significant impact on the character of an area.
- b) Felling healthy trees of over 75mm diameter"

If you wish to make a comment about any of the works proposed, please submit them via this link: <u>Comment on a tree work schedule</u>. All unresolved objections to tree work subject to public scrutiny will be determined by the relevant Executive Councillor.



Cambridge CC

ARBORICULTURAL WORKS ORDER

Sheet: 1 of 17 Works Order

Item Ref: 02014

Location:

LWO April 23

Order no/ref:

Contract/Client Ref:

Item created: 21 April 2023

Priority of works: Start on/after: Complete by:

Site type:

Tree/Item code Species/Work required	Rate	Quantity	Cost
De Freville Avenue (DEFREV), West Chesterton			
Sgl/18 (422868) Sorbus (Whitebeam) (Sorbus aria) opp flats RHG Remove - lodging branch remove centrally located branch that rests on neighbouring lateral branch		1 tree	0.00
Ditton Fields (DITTOF), Abbey			
SgI/7 (011624) Larch (Dunkeld Hybrid) (Larix x eurolepis) shubbery o/s 13 MUL mulch RPT Replace stake straighten tree.		1 tree 1 tree	0.00
Dowding Way (DOWDIW), Arbury			
Sgl/2 (084204) Ash (Raywood / Claret) (Fraxinus angustifolia 'Raywood') opp sa CL4 Crown lift to 4m over perse way flats side adjacent the sheds	'o 18	1 tree	
Jolley Way (JOLLEW), Kings Hedges			
SgI/15 (226672) Maple (Trident) (Acer buergerianum) o/s 19 RSS Reset stake put in 3 low stakes around the base of the tree to prevent strimmer damage		1 tree	0.00
Lawrence Way (LAWREW), Kings Hedges			
Sgl/47 (228548) Maple (Norway) (Acer platanoides) o/s 18/20 CRG C/R - gardenside by reduce back over front garden by 2-3m or edge of property boundary		1 tree	0.00
SgI/48 (228544) Maple (Norway) (Acer platanoides) o/s 20 CRG C/R - gardenside by reduce back to edge of property boundary		1 tree	0.00



Cambridge CC

ARBORICULTURAL WORKS ORDER

Sheet: 2 of 17 Works Order

Rate	Quantity	Cost
	1 tree 1 tree	0.00
	1 tree	
flats	1 tree	
	1 tree 1 tree	0.00 0.00
	1 tree	0.00
	1 tree	
	flats	1 tree



Cambridge CC

ARBORICULTURAL WORKS ORDER

Sheet: 3 of 17 Works Order

Tree/Item code	Species/Work required	Rate	Quantity	Cost
Daws Lane (DAWS)	_A), Cherry Hinton			
SgI/18 (000880) RGL Rem	Elder (Common) (Sambucus nigra) - tree to ground level Remove dead tree		1 tree	0.00
SgI/21 (150852) CRHG C/R	Prunus (Unspecified) (Prunus species) - height by 1-2m and prune back from garden		1 tree	0.00
Leete Road				
SgI/7 (147824) RBR Rem	Sorbus (Unspecified) (Sorbus species) o/s 38/40 - tree by root		1 tree	0.00
Hazelwood Close				
	Maple (Silver) (Acer saccharinum) o/s 139-140 vn lift by Remove two lowest limbs over driveway and garage into main stem.		1 tree	
	or remove necessary remaining branches to give additional 3m rance over driveways.			

/ Expenditure	code analysis :-		
	Expenditure code not specified		
Schedule ite	m analysis :-		
CRC	C/R - to clear	1 tree @ 0.00	
CRG	C/R - gardenside by	2 trees @ 0.00	
CRHG	C/R - height by	1 tree @ 0.00	
CRL	C/R - to clear lamp by 0.5-1m	1 tree @ 0.00	
MUL	mulch	1 tree @ 0.00	
RBR	Rem - tree by root	1 tree @ 0.00	
RFR	Rem - tree for replant	1 tree @ 0.00	
RGL	Rem - tree to ground level	1 tree @ 0.00	
RHG	Remove - lodging branch	1 tree @ 0.00	
RPC	Rem - epicormics	1 tree @ 0.00	
RSS	Reset stake	1 tree @ 0.00	
\			



Cambridge CC ARBORICULTURAL WORKS ORDER

Sheet: 4 of 17

Works Order

Item Ref: 02014

Contractor:	Total cost:	0.00

Issued by:

Kenny McGregeor



Sheet: 5 of 17

Item Ref: 02014



This map is reproduced from Ordnance Survey material with the permission of Her Majesty's Stationery Office (c) Crown copyright.
Unauthorised reproduction infringes Crown copyright and may lead to prosecution or civil proceedings." Cambridge City Council (Licence No. 100019730) 2006.



Sheet: 6 of 17



This map is reproduced from Ordnance Survey material with the permission of Her Majesty's Stationery Office (c) Crown copyright.
Unauthorised reproduction infringes Crown copyright and may lead to prosecution or civil proceedings." Cambridge City Council (Licence No. 100019730) 2006.



Sheet: 7 of 17



This map is reproduced from Ordnance Survey material with the permission of Her Majesty's Stationery Office (c) Crown copyright.
Unauthorised reproduction infringes Crown copyright and may lead to prosecution or civil proceedings." Cambridge City Council (Licence No. 100019730) 2006.



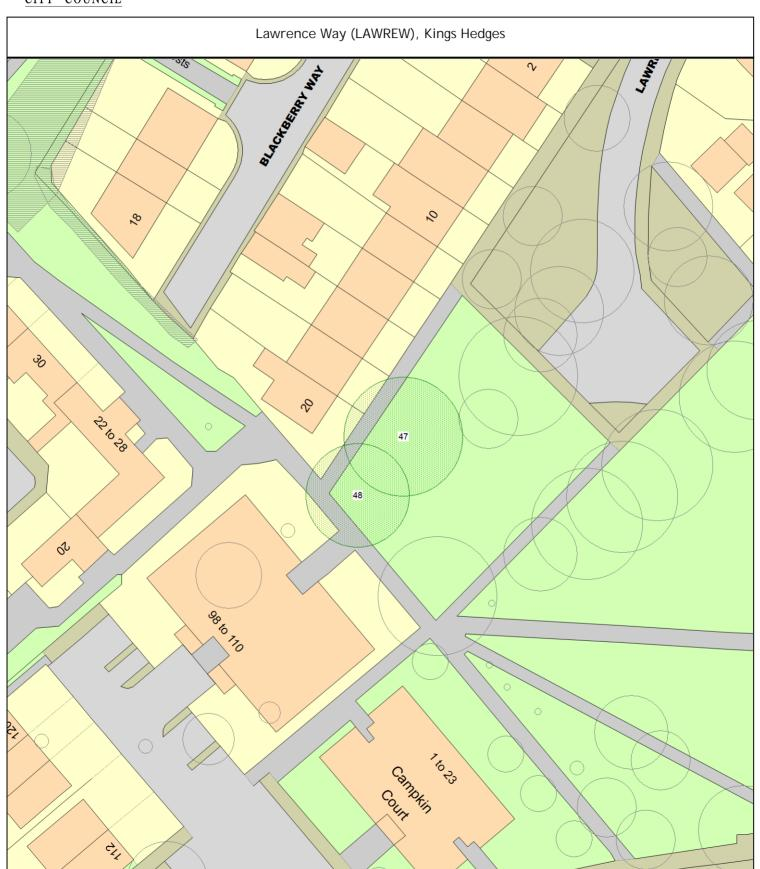
Sheet: 8 of 17



This map is reproduced from Ordnance Survey material with the permission of Her Majesty's Stationery Office (c) Crown copyright.
Unauthorised reproduction infringes Crown copyright and may lead to prosecution or civil proceedings." Cambridge City Council (Licence No. 100019730) 2006.



Sheet: 9 of 17



This map is reproduced from Ordnance Survey material with the permission of Her Majesty's Stationery Office (c) Crown copyright.
Unauthorised reproduction infringes Crown copyright and may lead to prosecution or civil proceedings." Cambridge City Council (Licence No. 100019730) 2006.



Sheet: 10 of 17

Item Ref: 02014

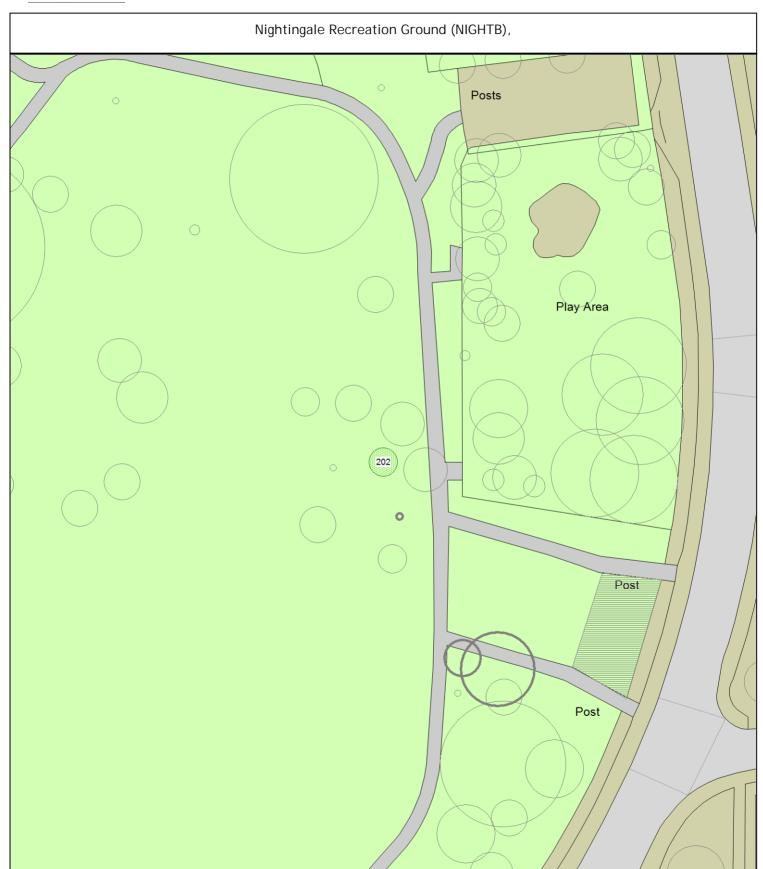


This map is reproduced from Ordnance Survey material with the permission of Her Majesty's Stationery Office (c) Crown copyright.
Unauthorised reproduction infringes Crown copyright and may lead to prosecution or civil proceedings." Cambridge City Council (Licence No. 100019730) 2006.



Sheet: 11 of 17

Item Ref: 02014



This map is reproduced from Ordnance Survey material with the permission of Her Majesty's Stationery Office (c) Crown copyright.
Unauthorised reproduction infringes Crown copyright and may lead to prosecution or civil proceedings." Cambridge City Council (Licence No. 100019730) 2006.



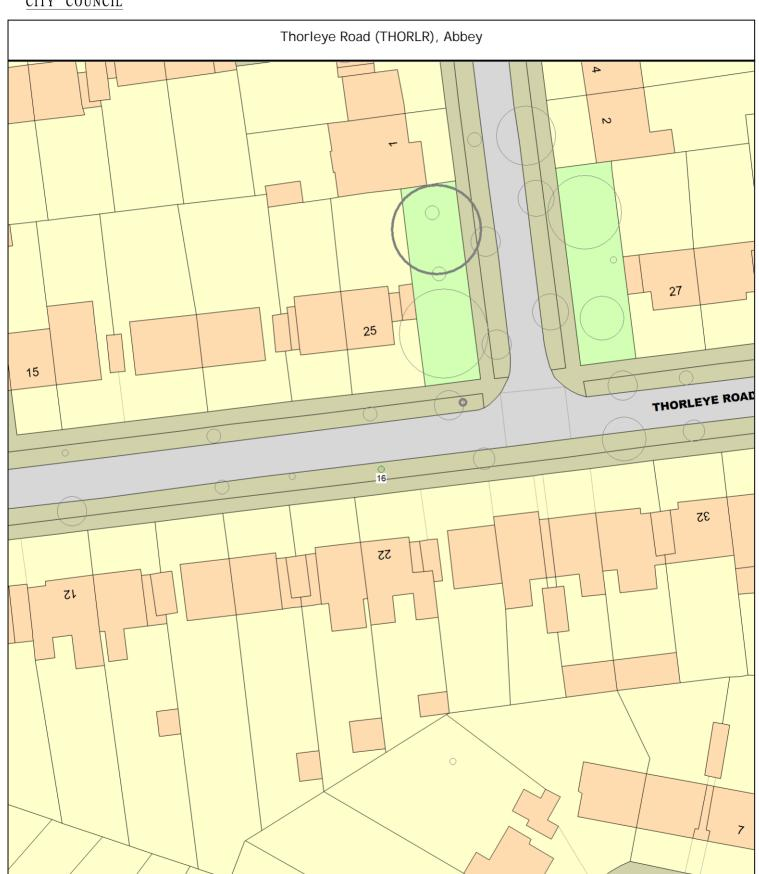
Sheet: 12 of 17



This map is reproduced from Ordnance Survey material with the permission of Her Majesty's Stationery Office (c) Crown copyright.
Unauthorised reproduction infringes Crown copyright and may lead to prosecution or civil proceedings." Cambridge City Council (Licence No. 100019730) 2006.



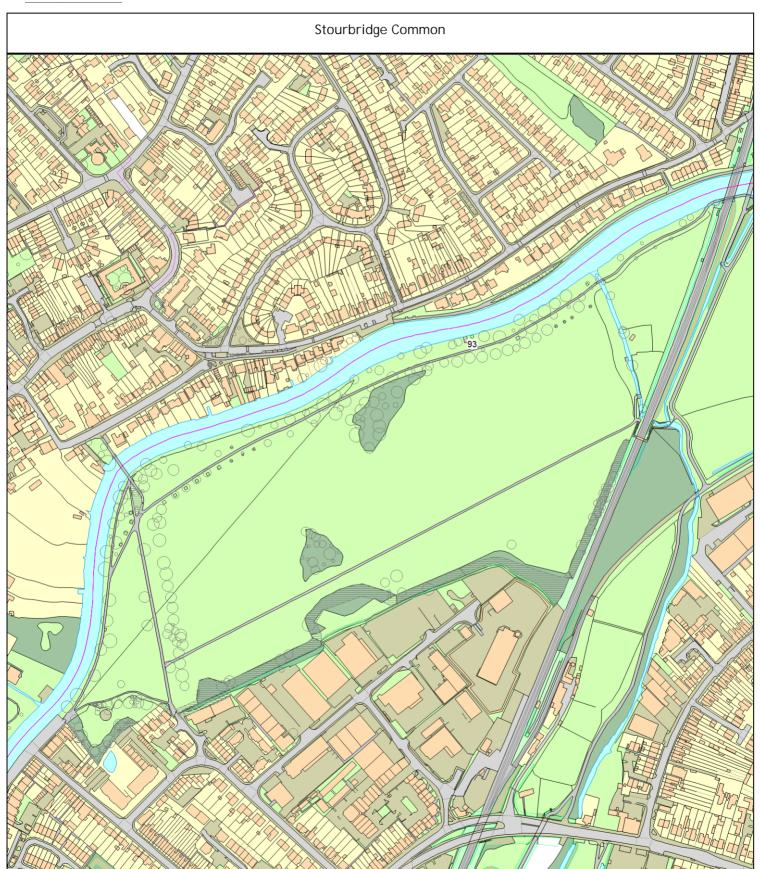
Sheet: 13 of 17



This map is reproduced from Ordnance Survey material with the permission of Her Majesty's Stationery Office (c) Crown copyright.
Unauthorised reproduction infringes Crown copyright and may lead to prosecution or civil proceedings." Cambridge City Council (Licence No. 100019730) 2006.



Sheet: 14 of 17



This map is reproduced from Ordnance Survey material with the permission of Her Majesty's Stationery Office (c) Crown copyright.

Unauthorised reproduction infringes Crown copyright and may lead to prosecution or civil proceedings." Cambridge City Council (Licence No. 100019730) 2006.



Sheet: 15 of 17

Item Ref: 02014

Daws Lane, Cambridge

This map is reproduced from Ordnance Survey material with the permission of Her Majesty's Stationery Office (c) Crown copyright.
Unauthorised reproduction infringes Crown copyright and may lead to prosecution or civil proceedings." Cambridge City Council (Licence No. 100019730) 2006.



Sheet: 16 of 17

Item Ref: 02014

Leete Road, Cambridge Recreation Ground

This map is reproduced from Ordnance Survey material with the permission of Her Majesty's Stationery Office (c) Crown copyright.
Unauthorised reproduction infringes Crown copyright and may lead to prosecution or civil proceedings." Cambridge City Council (Licence No. 100019730) 2006.



Sheet: 17 of 17

Item Ref: 02014

CITY COUNCIL Hazelwood Close, Cambridge

This map is reproduced from Ordnance Survey material with the permission of Her Majesty's Stationery Office (c) Crown copyright.

Unauthorised reproduction infringes Crown copyright and may lead to prosecution or civil proceedings." Cambridge City Council (Licence No. 100019730) 2006.