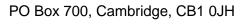


PLANNED TREE MAINTENANCE

Tree Works Notification			Created	l By:		
Public Scrutiny			Date:			
Tree Works refer	Tree Works reference number and schedule title					
Wards included v	within nla	anned works:				
	Within pie					
Abbey		East Chestertor	า		en Ediths	
Arbury		Kings Hedges		Rom		
Castle		Market			pington	
Cherry Hinton		Newnham		West	Chesterton	
Coleridge		Petersfield				
Within following Highways	Council	service areas: Housing		Parks	S	
Size of schedule	- based		ees incl			
Small		Medium		Large		
(< 10 trees)		(11 - 50 trees)			O trees)	
Brief description	of the w	orks				



www.cambridge.gov.uk • Switchboard: 01223 457000



Tree Works Notification

For tree works submitted under a 'Tree Works Notification' I refer you to Policy GM3 of the Cambridge City Council Citywide Tree Strategy 2016-2026 Part 2:

"All planned tree works will be published on the Council website and through site notices for the community to access at least 20 working days before implementation. The council sees this as an important tool for communicating to the local community about tree work planned for their area and the reasons why the works are necessary." https://www.cambridge.gov.uk/tree-strategy

The notification period will run for 20 days from the date of publication of the schedule.

The majority of the works contained within these schedules consists of minor pruning to address health and safety issues, or more significant works to remove trees that are obviously dead, dying or diseased, or replacement planting for trees that have been removed.

A brief outline of the planned works can be found in the table shown above however; full details of the planned works can be found within the attached schedules and maps.

Please note: where trees are due to be felled, these are marked on site with green tape.

Public Scrutiny

For tree works submitted for 'Public Scrutiny' A brief outline of the planned works which we wish to be publicly scrutinised can be found within the attached schedules and maps which will be available for ten working days following the date of publication.

The planned works could involve either removing healthy trees over 75mm in diameter as measured at 1.5m above ground level and/or any tree work or batch of works that will have a significant impact on the landscape character of an area as assessed by an arboricultural officer. This will include crown reductions of over 30% in branch length on trees that have not previously been reduced.

The table above provides details of the works which are open for public scrutiny, please note that some tree works schedules may contain other works in other service areas than those open to this level of scrutiny. The following details only relate to the significant works considered for scrutiny. Please note: where trees are

due to be felled, these are clearly marked on site with green tape.

I refer you to Policy GM5 of the Cambridge City Council <u>Citywide Tree Strategy</u> 2016-2026 Part 2:

"When considering tree works on City Council land, the Council will invite resident and stakeholder comment regarding the following kinds of work:

- a) Any tree work which will have a significant impact on the character of an area.
- b) Felling healthy trees of over 75mm diameter"

If you wish to make a comment about any of the works proposed, please submit them via this link: <u>Comment on a tree work schedule</u>. All unresolved objections to tree work subject to public scrutiny will be determined by the relevant Executive Councillor.



Cambridge CC

ARBORICULTURAL WORKS ORDER

Sheet: 1 of 13 Works Order

Item Ref: 02008

Location:

TMP Market 2023

Order no/ref:

Contract/Client Ref:

Item created: 12 April 2023

Priority of works: Start on/after: Complete by:

Site type:

Tree/Item code Species/Work required	Rate	Quantity	Cost
Adam And Eve Street (ADAMAN), Market			
SgI/1 (260000) Apple (Three Lobed Crab) (Malus trilobata) s/o 16 john st RFR Rem - tree for replant		1 tree	0.00
SgI/9 (260036) Prunus (Bird Cherry) (Prunus padus) SIB Sever ivy at base of tree		1 tree	
Brandon Place (BRANDP), Market			
SgI/11 (260244) Apple (Three Lobed Crab) (Malus trilobata) RSK REM - stake		1 tree	0.00
City Road (CITYRO), Market			
SgI/1 (260252) False Acacia (Common) (Robinia pseudoacacia) o/s 256 YTM Young tree maintenance Remove secondary leader near the centre of tree.		1 tree	0.00
R3B Rem - lower 3 branches RSK REM - stake		1 tree 1 tree	0.00 0.00
East Road (EASTRP), Petersfield			
SgI/3 (300608) Plane (London) (Platanus x hispanica) CL5 Crown lift to 5m Remove vehicle damaged limbs into main side branch.		1 tree	
SgI/4 (300612) Plane (London) (Platanus x hispanica) CLW C/L - over highway to 5m prune into main stem where necessary		1 tree	0.00



Cambridge CC

ARBORICULTURAL WORKS ORDER

Sheet: 2 of 13 Works Order

Tree/Item code Species/Work required	Rate	Quantity	Cost
Sgl/38 (300740) Prunus (Wild Cherry) (Prunus avium) CRT C/R - by 3 - 4m off the braced branches.		1 tree	0.00
Four Lamps Roundabout (FOURLA), Market			
SgI/4 (261616) Sorbus (Unspecified) (Sorbus species) ROUNDABOUT CRSP CROWN REDUCTION SPECIFICATIONS Reduce crown facing roadside by 2m		1 tree	
Maids Causeway (MAIDSC), Market			
SgI/6 (263020) Plane (London) (Platanus x hispanica) OS 20 CL5 Crown lift to 5m remove lowest branches over pavement and prune back from street sign.		1 tree	
Sgl/10 (263036) Plane (London) (Platanus x hispanica) OS 8/10 GAP17 Remove massaria infected limb. over pavement facing		1 tree	
approximately south east 9m up. RPC Rem - epicormics		1 tree	0.00
Newmarket Road (NEWMAR), Abbey			
Sgl/376 (263816) Plane (London) (Platanus x hispanica) SEE PLAN CRB C/R - to clear building by 3m		1 tree	0.00
Park Street (PARKST), Market			
SgI/1 (264000) Lime (Caucasian) (Tilia x euchlora) RO MAYPOLE CRB C/R - to clear building by clear buildings by at least 3m lifting canopy where necessary		1 tree	0.00
Sgl/3 (264016) Maple (Field) (Acer campestre) o/s Cambridge Union Society CRB C/R - to clear building by 2-3m Removing small branches into mainstem where appropriate		1 tree	0.00
SSIVY Sever and strip ivy up to 1 metre above ground level		1 tree	
Sgl/4 (264020) Maple (Sycamore) (Acer pseudoplatanus) o/s Cambridge Union Sc CRB C/R - to clear building by 2-3m	ciety	1 tree	0.00



Cambridge CC

ARBORICULTURAL WORKS ORDER

Sheet: 3 of 13 Works Order

Item Ref: 02008

Tree/Item code	Species/Work required	Rate	Quantity	Cost
----------------	-----------------------	------	----------	------

Stanton House (STANTH), Market

SgI/4 (265612) Thorn (Unspecified) (Crataegus species) SEE PLAN

RTB Remove epicormics to the first true branch

1 tree

Victoria Avenue (VICTOA), Market

Sgl/8 (265028) Aesculus (Horse Chestnut) (Aesculus hippocastanum) on Victoria Avenue on grass

verge

TCK Inspection/ checking Please take photos of hollow in primary limb

1 tree

0.00

facing roadside. Get an idea of depth and length using a probe.

Send photos and info to Jake.

Expenditure code analysis:-

Expenditure code not specified

Schedule item analysis :-

CLW	C/L - over highway to 5m	1 tree @ 0.00
CRB	C/R - to clear building by	4 trees @ 0.00
CRT	C/R - by	1 tree @ 0.00
R3B	Rem - lower 3 branches	1 tree @ 0.00
RFR	Rem - tree for replant	1 tree @ 0.00
RPC	Rem - epicormics	1 tree @ 0.00
RSK	REM - stake	2 trees @ 0.00
TCK	Inspection/ checking	1 tree @ 0.00
YTM	Young tree maintenance	1 tree @ 0.00

Contractor:	Total cost:	0.00

Issued by:

Jake Camilleri



Sheet: 4 of 13



This map is reproduced from Ordnance Survey material with the permission of Her Majesty's Stationery Office (c) Crown copyright.

Unauthorised reproduction infringes Crown copyright and may lead to prosecution or civil proceedings." Cambridge City Council (Licence No. 100019730) 2006.



Sheet: 5 of 13



This map is reproduced from Ordnance Survey material with the permission of Her Majesty's Stationery Office (c) Crown copyright.

Unauthorised reproduction infringes Crown copyright and may lead to prosecution or civil proceedings." Cambridge City Council (Licence No. 100019730) 2006.



Sheet: 6 of 13

Item Ref: 02008



This map is reproduced from Ordnance Survey material with the permission of Her Majesty's Stationery Office (c) Crown copyright.

Unauthorised reproduction infringes Crown copyright and may lead to prosecution or civil proceedings." Cambridge City Council (Licence No. 100019730) 2006.



Sheet: 7 of 13

Item Ref: 02008

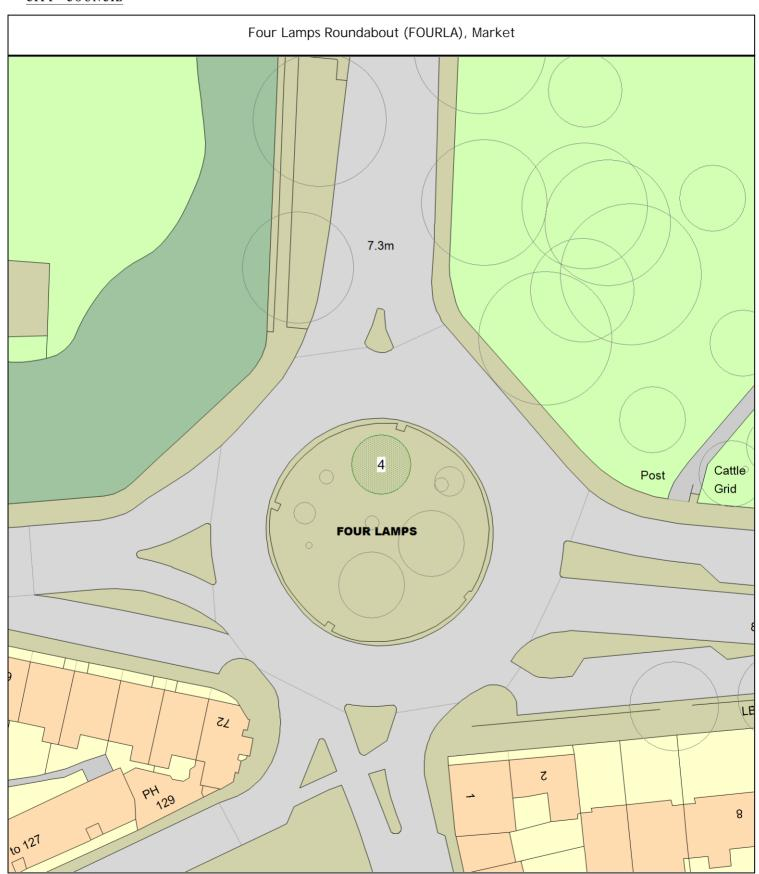
CITY COUNCIL East Road (EASTRP), Petersfield

This map is reproduced from Ordnance Survey material with the permission of Her Majesty's Stationery Office (c) Crown copyright.

Unauthorised reproduction infringes Crown copyright and may lead to prosecution or civil proceedings." Cambridge City Council (Licence No. 100019730) 2006.



Sheet: 8 of 13



This map is reproduced from Ordnance Survey material with the permission of Her Majesty's Stationery Office (c) Crown copyright.

Unauthorised reproduction infringes Crown copyright and may lead to prosecution or civil proceedings." Cambridge City Council (Licence No. 100019730) 2006.



Sheet: 9 of 13

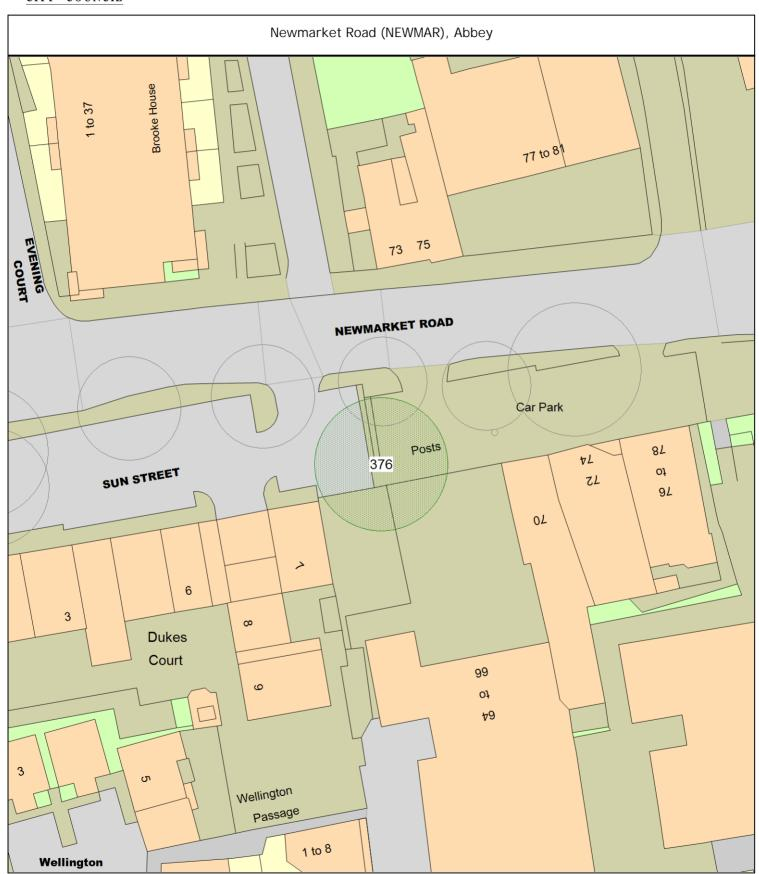


This map is reproduced from Ordnance Survey material with the permission of Her Majesty's Stationery Office (c) Crown copyright.

Unauthorised reproduction infringes Crown copyright and may lead to prosecution or civil proceedings." Cambridge City Council (Licence No. 100019730) 2006.



Sheet: 10 of 13

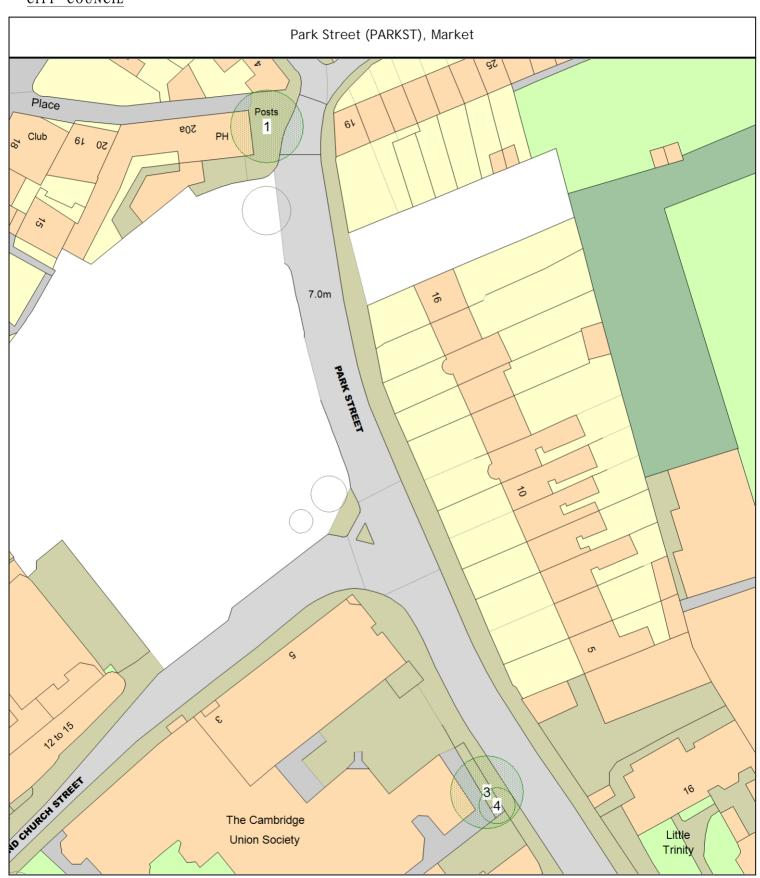


This map is reproduced from Ordnance Survey material with the permission of Her Majesty's Stationery Office (c) Crown copyright.

Unauthorised reproduction infringes Crown copyright and may lead to prosecution or civil proceedings." Cambridge City Council (Licence No. 100019730) 2006.



Sheet: 11 of 13



This map is reproduced from Ordnance Survey material with the permission of Her Majesty's Stationery Office (c) Crown copyright.

Unauthorised reproduction infringes Crown copyright and may lead to prosecution or civil proceedings." Cambridge City Council (Licence No. 100019730) 2006.



Sheet: 12 of 13



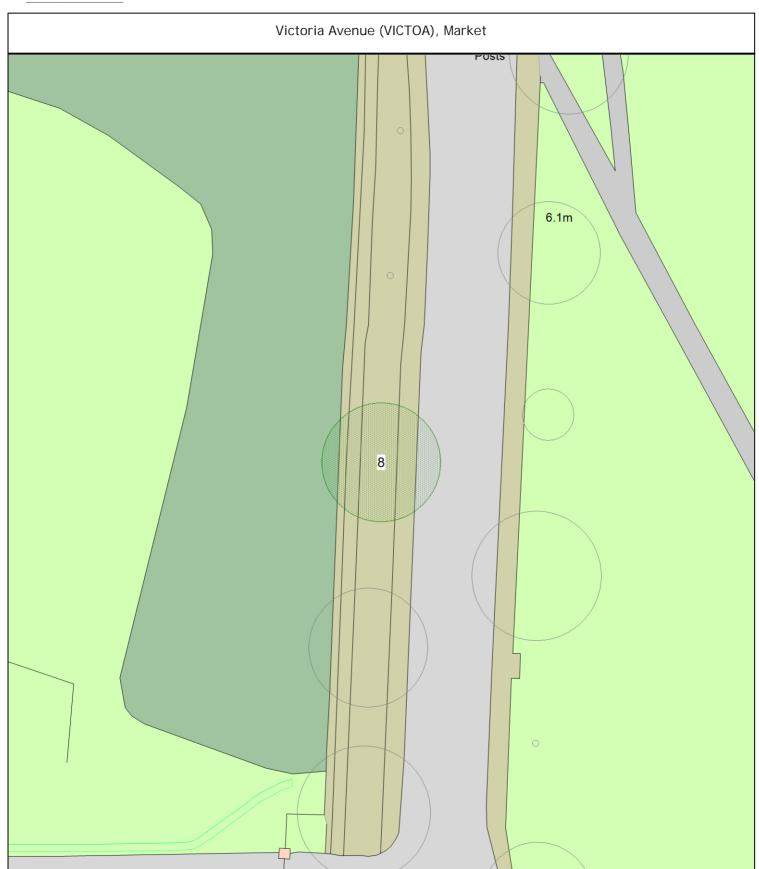
This map is reproduced from Ordnance Survey material with the permission of Her Majesty's Stationery Office (c) Crown copyright.

Unauthorised reproduction infringes Crown copyright and may lead to prosecution or civil proceedings." Cambridge City Council (Licence No. 100019730) 2006.



Sheet: 13 of 13

Item Ref: 02008



This map is reproduced from Ordnance Survey material with the permission of Her Majesty's Stationery Office (c) Crown copyright.

Unauthorised reproduction infringes Crown copyright and may lead to prosecution or civil proceedings." Cambridge City Council (Licence No. 100019730) 2006.