TREE PLANTING NOTIFICATION – PLANNED TREE PLANTING

Schedule ref: 1872

A brief outline of the planned works can be found in the table below; however, full details can be found in the attached schedule 1872. I refer you to Policy GM3 of the Cambridge City Council Citywide Tree Strategy 2016-2026 Part 2:

"All planned tree works will be published on the Council website and through site notices for the community to access at least 20 working days before implementation. The council sees this as an important tool for communicating to the local community about tree work planned for their area and the reasons why the works are necessary."

https://www.cambridge.gov.uk/tree-strategy

The notification period will run for **20 days** from the date of publication of the schedule.

The majority of the works within these schedules consist of minor pruning to address health and safety issues, or more significant works to remove trees that are dead, dying, or diseased, or replacement planting for trees that have been removed.

Works Reference number and schedule title					
Ref:	187	1872 / PLA Whitehill estate (86 trees)			
Wards included within planned works:					
Abbey	Х	East Chesterton		Queen Ediths	
Arbury		Kings Hedges		Romsey	
Castle		Market		Trumpington	
Cherry Hinton		Newnham		West Chesterton	
Coleridge		Petersfield			
Within the following Council service areas:					
Highways	х	Housing	Х	Parks	
 Brief description of the works and approximate number of trees involved 86 trees are proposed for planting in the Whitehill Road estate area. 39 of these trees (adjacent Whitehill Rd) have already been consulted on and agreed on as part of an environmental verge improvement measure. While funding has been secured for these trees, planting of the remainder may depend on the outcome of a 					

grant funding application under the Urban Tree Challenge Fund - GOV.UK

(www.gov.uk).

• The majority of the proposed trees are replacements for existing trees that have failed.

Please note: where trees are due to be felled, these are marked on-site with green tape.

1872 Whitehill Road estate planting proposal

Location index

Location	Count
Barnwell Road	14
Gerard Road	2
Norton Close	2
Rawlyn Close	1
Rawlyn Road	7
Rayson Way	12
Stanesfield Close	1
Stanesfield Road	9
Thorleye Road	7
Whitehill Road	31
Grand Total	86



Figure 1 Planting area

Species index

Speices proposed	Count
Acer campestre	1
Acer campestre 'Elsrijk'	8
Acer campestre 'Lienco'	5
Acer campestre 'Louisa Red	
Shine'	9
Aesculus indica	1
Betula albosinensis 'Fascination'	8
Betula nigra	10
Betula utilis var. jacquemontii	1
Crataegus x lavallei	3
Crataegus x prunifolia	1
Lagerstroemia indica 'Rosea'	2
Magnolia kobus	2
Malus baccata 'Street Parade'	1
Prunus avium 'Plena'	4
Prunus serrulata 'Shirofugen'	2
Prunus serrulata 'Sunset	
Boulevard'	3
Prunus 'Tai Haku'	5
Prunus 'Ukon'	2
Prunus 'Umineko'	12
Pyrus calleryana 'Chanticleer'	2
Sorbus x thuringiaca 'Fastigiata'	4
Grand Total	86

Location/Species index

Species by location	Count of Species
Barnwell Road	14
Prunus avium 'Plena'	4
Prunus serrulata 'Shirofugen'	2
Prunus serrulata 'Sunset Boulevard'	1
Prunus 'Tai Haku'	5
Prunus 'Umineko'	2
Gerard Road	2
Magnolia kobus	2
Norton Close	2
Pyrus calleryana 'Chanticleer'	2
Rawlyn Close	1
Betula utilis var. jacquemontii	1
Rawlyn Road	7
Malus baccata 'Street Parade'	1
Prunus 'Ukon'	2
Sorbus x thuringiaca 'Fastigiata'	4
Rayson Way	12
Prunus serrulata 'Sunset Boulevard'	2
Prunus 'Umineko'	10
Stanesfield Close	1
Betula albosinensis 'Fascination'	1
Stanesfield Road	9
Acer campestre	1
Aesculus indica	1
Betula albosinensis 'Fascination'	3
Crataegus x lavallei	3
Crataegus x prunifolia	1
Thorleye Road	7
Acer campestre 'Louisa Red Shine'	5
Lagerstroemia indica 'Rosea'	2
Whitehill Road	31
Acer campestre 'Elsrijk'	8
Acer campestre 'Lienco'	5
Acer campestre 'Louisa Red Shine'	4
Betula albosinensis 'Fascination'	4
Betula nigra	10
Grand Total	86

CAMBRIDGE CITY COUNCIL

Sheet: 1 of 27

Site Instruction

Item Ref: 01872

Location: PLA Whitehill estate (86 trees)	Order no/ref: Contract/Client Ref: Item created: 02 June 2022
	Priority of works: Start on/after: 31 October 2022 Complete by: 03 March 2023
Site type: Tree/Item code Species/Work required	Quantity

Barnwell Road (BARNWR), Abbey

Sgl/17 (012356) Prunus (Flowering Cherry) (Prunus 'Tai Haku') PLOT Planting specification - Other (See comments)	1 tree
Sgl/18 (014160) Prunus (Flowering Cherry) (Prunus 'Tai Haku') PLOT Planting specification - Other (See comments)	1 tree
Sgl/23 (014144) Prunus (Flowering Cherry) (Prunus 'Tai Haku') PLOT Planting specification - Other (See comments)	1 tree
SgI/37 (019716) Prunus (Flowering Cherry) (Prunus 'Umineko') o/s 2/4 PLOT Planting specification - Other (See comments)	1 tree
Sgl/55 (019736) Prunus (Japanese Cherry Cv.) (Prunus serrulata 'Sunset Boulevard') PLOT Planting specification - Other (See comments)	1 tree
SgI/62 (019740) Prunus (Flowering Cherry) (Prunus 'Umineko') PLOT Planting specification - Other (See comments)	1 tree
Sgl/88 (014168) Prunus (Japanese Cherry Cv.) (Prunus serrulata 'Shirofugen') PLOT Planting specification - Other (See comments)	1 tree
Sgl/152 (014164) Prunus (Japanese Cherry Cv.) (Prunus serrulata 'Shirofugen') PLOT Planting specification - Other (See comments)	1 tree
Sgl/179 (014148) Prunus (Flowering Cherry) (Prunus 'Tai Haku') PLOT Planting specification - Other (See comments)	1 tree
Sgl/192 (012360) Prunus (Flowering Cherry) (Prunus 'Tai Haku') GRUB Remove newly planted tree, take away any tree stakes and fill any holes with topsoil	1 tree
PLOT Planting specification - Other (See comments)	1 tree
Sgl/207 (014152) Prunus (Wild Cherry Cv.) (Prunus avium 'Plena') PLOT Planting specification - Other (See comments)	1 tree



Sheet: 2 of 27

ARBORICULTURAL WORKS ORDER

Site Instruction

Tree/Item code Species/Work required	Quantity
Sgl/208 (014156) Prunus (Wild Cherry Cv.) (Prunus avium 'Plena') PLOT Planting specification - Other (See comments)	1 tree
Sgl/210 (014136) Prunus (Wild Cherry Cv.) (Prunus avium 'Plena') PLOT Planting specification - Other (See comments)	1 tree
Sgl/211 (014140) Prunus (Wild Cherry Cv.) (Prunus avium 'Plena') PLOT Planting specification - Other (See comments)	1 tree
Gerard Road (GERARR), Abbey	
Sgl/25 (014172) Magnolia (Northern Japanese) (Magnolia kobus) s/o 25 Thorleye Rd PLOT Planting specification - Other (See comments)	1 tree
Sgl/26 (014066) Magnolia (Northern Japanese) (Magnolia kobus) s/o 25 Thorleye Rd PLOT Planting specification - Other (See comments)	1 tree
Norton Close (NORTOC), Abbey	
Sgl/14 (160000) Pear (Callery Cv.) (Pyrus calleryana 'Chanticleer') PLOT Planting specification - Other (See comments)	1 tree
Sgl/15 (160004) Pear (Callery Cv.) (Pyrus calleryana 'Chanticleer') PLOT Planting specification - Other (See comments)	1 tree
Rawlyn Close (RAWLYC), Abbey	
Sgl/14 (019052) Birch (Kashmir) (Betula utilis var. jacquemontii) o/s 16 GRUB Remove newly planted tree, take away any tree stakes and fill any holes with topsoil	1 tree
PLOT Planting specification - Other (See comments)	1 tree
Rawlyn Road (RAWLYR), Abbey	
Sgl/12 (019248) Sorbus (Bastard Service Tree) (Sorbus x thuringiaca 'Fastigiata') o/s 28 PLOT Planting specification - Other (See comments)	1 tree
SgI/27 (100000) Prunus (Flowering Cherry) (Prunus 'Ukon') PLOT Planting specification - Other (See comments)	1 tree



Sheet: 3 of 27

ARBORICULTURAL WORKS ORDER

Site Instruction

Tree/Item code Species/Work required	Quantity
Sgl/28 (100004) Prunus (Flowering Cherry) (Prunus 'Ukon') PLOT Planting specification - Other (See comments)	1 tree
Sgl/29 (100008) Apple (Siberian Crab Cv.) (Malus baccata 'Street Parade') PLOT Planting specification - Other (See comments)	1 tree
Sgl/30 (100012) Sorbus (Bastard Service Tree) (Sorbus x thuringiaca 'Fastigiata') PLOT Planting specification - Other (See comments)	1 tree
Sgl/31 (100016) Sorbus (Bastard Service Tree) (Sorbus x thuringiaca 'Fastigiata') PLOT Planting specification - Other (See comments)	o/s 28 1 tree
Sgl/32 (100020) Sorbus (Bastard Service Tree) (Sorbus x thuringiaca 'Fastigiata') PLOT Planting specification - Other (See comments)	o/s 28 1 tree
Rayson Way (RAYSOW), Abbey	
Sgl/3 (019748) Prunus (Flowering Cherry) (Prunus 'Umineko') PLOT Planting specification - Other (See comments)	1 tree
Sgl/4 (019608) Prunus (Japanese Cherry Cv.) (Prunus serrulata 'Sunset Boulevard subway	d') grass adj
PLOT Planting specification - Other (See comments)	1 tree
Sgl/5 (019612) Prunus (Japanese Cherry Cv.) (Prunus serrulata 'Sunset Boulevard subway	d') grass adj
PLOT Planting specification - Other (See comments)	1 tree
Sgl/6 (019732) Prunus (Flowering Cherry) (Prunus 'Umineko') PLOT Planting specification - Other (See comments)	1 tree
Sgl/7 (019724) Prunus (Flowering Cherry) (Prunus 'Umineko') s/o 6 PLOT Planting specification - Other (See comments)	1 tree
Sgl/8 (019728) Prunus (Flowering Cherry) (Prunus 'Umineko') s/o 6 PLOT Planting specification - Other (See comments)	1 tree
Sgl/10 (019720) Prunus (Flowering Cherry) (Prunus 'Umineko') s/o 6 PLOT Planting specification - Other (See comments)	1 tree
Sgl/11 (019672) Prunus (Flowering Cherry) (Prunus 'Umineko') s/o 6 PLOT Planting specification - Other (See comments)	1 tree
Sgl/14 (019704) Prunus (Flowering Cherry) (Prunus 'Umineko') o/s 4 PLOT Planting specification - Other (See comments)	1 tree



Sheet: 4 of 27

ARBORICULTURAL WORKS ORDER

Site Instruction

Tree/Item code Species/Work required	Quantity
Sgl/15 (019708) Prunus (Flowering Cherry) (Prunus 'Umineko') o/s 2/4 PLOT Planting specification - Other (See comments)	1 tree
Sgl/16 (019712) Prunus (Flowering Cherry) (Prunus 'Umineko') o/s 2/4 PLOT Planting specification - Other (See comments)	1 tree
Sgl/17 (019744) Prunus (Flowering Cherry) (Prunus 'Umineko') o/s 2/4 PLOT Planting specification - Other (See comments)	1 tree
Stanesfield Close (STANEC), Abbey	
Sgl/6 (033200) Birch (Chinese Red Barked) (Betula albosinensis 'Fascination') s/o PLOT Planting specification - Other (See comments)	17 S'field Rd 1 tree
Stanesfield Road (STANER), Abbey	
Sgl/3 (033400) Thorn (Hybrid Cockspur) (Crataegus x lavallei) o/s 23 PLOT Planting specification - Other (See comments)	1 tree
Sgl/5 (021396) Aesculus (Indian Chestnut) (Aesculus indica) o/s 23 PLOT Planting specification - Other (See comments)	1 tree
Sgl/6 (021208) Thorn (Hybrid Cockspur) (Crataegus x lavallei) opp 45 PLOT Planting specification - Other (See comments)	1 tree
Sgl/17 (021252) Thorn (Hybrid Cockspur) (Crataegus x lavallei) o/s 28 PLOT Planting specification - Other (See comments)	1 tree
Sgl/24 (021280) Thorn (Broad Leaved Cockspur) (Crataegus x prunifolia) o/s 16/ PLOT Planting specification - Other (See comments)	18 1 tree
Sgl/30 (023384) Birch (Chinese Red Barked) (Betula albosinensis 'Fascination') PLOT Planting specification - Other (See comments) Whitehill Environmental Improvement Plan 2022	1 tree
Sgl/31 (021312) Maple (Field) (Acer campestre) o/s 3 PLOT Planting specification - Other (See comments)	1 tree
Sgl/32 (023388) Birch (Chinese Red Barked) (Betula albosinensis 'Fascination') PLOT Planting specification - Other (See comments) Whitehill Environmental Improvement Plan 2022	1 tree



Sheet: 5 of 27

ARBORICULTURAL WORKS ORDER

Site Instruction

Tree/Item code Species/Work required	Quantity
Sgl/34 (023380) Birch (Chinese Red Barked) (Betula albosinensis 'Fascination') PLOT Planting specification - Other (See comments)	1 tree
Whitehill Environmental Improvement Plan 2022	
Thorleye Road (THORLR), Abbey	
Sgl/2 (023332) Maple (Field Cv.) (Acer campestre 'Louisa Red Shine') PLOT Planting specification - Other (See comments)	1 tree
Whitehill Environmental Improvement Plan 2022	
Sgl/3 (023336) Maple (Field Cv.) (Acer campestre 'Louisa Red Shine') PLOT Planting specification - Other (See comments)	1 tree
Whitehill Environmental Improvement Plan 2022	
Sgl/5 (023340) Maple (Field Cv.) (Acer campestre 'Louisa Red Shine') PLOT Planting specification - Other (See comments)	1 tree
Whitehill Environmental Improvement Plan 2022	
Sgl/8 (023344) Maple (Field Cv.) (Acer campestre 'Louisa Red Shine') PLOT Planting specification - Other (See comments)	1 tree
Whitehill Environmental Improvement Plan 2022	
Sgl/10 (023348) Maple (Field Cv.) (Acer campestre 'Louisa Red Shine') PLOT Planting specification - Other (See comments)	1 tree
Whitehill Environmental Improvement Plan 2022	
Sgl/31 (033600) Crape Myrtle (Pink) (Lagerstroemia indica 'Rosea') o/s 33 PLOT Planting specification - Other (See comments)	1 tree
Sgl/34 (033604) Crape Myrtle (Pink) (Lagerstroemia indica 'Rosea') o/s 33 PLOT Planting specification - Other (See comments)	1 tree
Whitehill Road (WHITER), Abbey	
Sgl/5 (023480) Birch (River) (Betula nigra) PLOT Planting specification - Other (See comments)	1 tree
Whitehill Environmental Improvement Plan 2022	
Sgl/7 (023476) Birch (River) (Betula nigra) PLOT Planting specification - Other (See comments)	1 tree
Whitehill Environmental Improvement Plan 2022	
Sgl/9 (023472) Birch (River) (Betula nigra) PLOT Planting specification - Other (See comments) Whitehill Environmental Improvement Plan 2022	1 tree



Sheet: 6 of 27

ARBORICULTURAL WORKS ORDER

Site Instruction

Tree/Item code Species/Work required	Quantity
SgI/13 (023440) Birch (River) (Betula nigra) PLOT Planting specification - Other (See comments)	1 tree
Whitehill Environmental Improvement Plan 2022	
Sgl/15 (023436) Birch (River) (Betula nigra) PLOT Planting specification - Other (See comments)	1 tree
Whitehill Environmental Improvement Plan 2022	
Sgl/16 (023432) Birch (River) (Betula nigra) PLOT Planting specification - Other (See comments)	1 tree
Whitehill Environmental Improvement Plan 2022	
Sgl/26 (023428) Birch (River) (Betula nigra) PLOT Planting specification - Other (See comments)	1 tree
Whitehill Environmental Improvement Plan 2022	
Sgl/31 (023424) Birch (River) (Betula nigra) PLOT Planting specification - Other (See comments)	1 tree
Whitehill Environmental Improvement Plan 2022	
Sgl/32 (023396) Birch (River) (Betula nigra) PLOT Planting specification - Other (See comments)	1 tree
Whitehill Environmental Improvement Plan 2022	
Sgl/33 (023392) Birch (River) (Betula nigra) PLOT Planting specification - Other (See comments)	1 tree
Whitehill Environmental Improvement Plan 2022	
Sgl/38 (023376) Birch (Chinese Red Barked) (Betula albosinensis 'Fascination') PLOT Planting specification - Other (See comments) Whitehill Environmental Improvement Plan 2022	1 tree
Sgl/40 (023368)Birch (Chinese Red Barked) (Betula albosinensis 'Fascination')PLOTPlanting specification - Other (See comments)	1 tree
Whitehill Environmental Improvement Plan 2022	
Sgl/41 (023372) Birch (Chinese Red Barked) (Betula albosinensis 'Fascination') PLOT Planting specification - Other (See comments)	1 tree
Whitehill Environmental Improvement Plan 2022	
Sgl/49 (023364) Birch (Chinese Red Barked) (Betula albosinensis 'Fascination') PLOT Planting specification - Other (See comments)	1 tree
Whitehill Environmental Improvement Plan 2022	
Sgl/52 (023360) Maple (Field Cv.) (Acer campestre 'Louisa Red Shine') PLOT Planting specification - Other (See comments)	1 tree
Whitehill Environmental Improvement Plan 2022	



Sheet: 7 of 27

ARBORICULTURAL WORKS ORDER

Site Instruction

Tree/Item code Species/Work required	Quantity
Sgl/53 (023356) Maple (Field Cv.) (Acer campestre 'Louisa Red Shine') PLOT Planting specification - Other (See comments) Whitehill Environmental Improvement Plan 2022	1 tree
Whitehill Environmental Improvement Plan 2022	
SgI/54 (023352) Maple (Field Cv.) (Acer campestre 'Louisa Red Shine') PLOT Planting specification - Other (See comments)	1 tree
Whitehill Environmental Improvement Plan 2022	
SgI/62 (023324) Maple (Field Cv.) (Acer campestre 'Lienco') PLOT Planting specification - Other (See comments)	1 tree
Whitehill Environmental Improvement Plan 2022	
Sgl/66 (023320) Maple (Field Cv.) (Acer campestre 'Lienco') PLOT Planting specification - Other (See comments)	1 tree
Whitehill Environmental Improvement Plan 2022	
SgI/72 (023316) Maple (Field Cv.) (Acer campestre 'Lienco') PLOT Planting specification - Other (See comments)	1 tree
Whitehill Environmental Improvement Plan 2022	
SgI/77 (023312) Maple (Field Cv.) (Acer campestre 'Lienco') PLOT Planting specification - Other (See comments)	1 tree
Whitehill Environmental Improvement Plan 2022	
Sgl/78 (023308) Maple (Field Cv.) (Acer campestre 'Lienco') PLOT Planting specification - Other (See comments)	1 tree
Whitehill Environmental Improvement Plan 2022	
Sgl/85 (023304) Maple (Field Cv.) (Acer campestre 'Elsrijk') PLOT Planting specification - Other (See comments) Whitehill Environmental Improvement Plan 2022	1 tree
Sgl/87 (023300) Maple (Field Cv.) (Acer campestre 'Elsrijk') PLOT Planting specification - Other (See comments) Whitehill Environmental Improvement Plan 2022	1 tree
Sgl/89 (023296) Maple (Field Cv.) (Acer campestre 'Elsrijk') PLOT Planting specification - Other (See comments)	1 tree
Whitehill Environmental Improvement Plan 2022	
Sgl/91 (023292) Maple (Field Cv.) (Acer campestre 'Elsrijk') PLOT Planting specification - Other (See comments)	1 tree
Whitehill Environmental Improvement Plan 2022	
Sgl/93 (023288) Maple (Field Cv.) (Acer campestre 'Elsrijk') PLOT Planting specification - Other (See comments) Whitehill Environmental Improvement Plan 2022	1 tree
Whitehill Environmental Improvement Plan 2022	



Cambridge CC

Sheet: 8 of 27

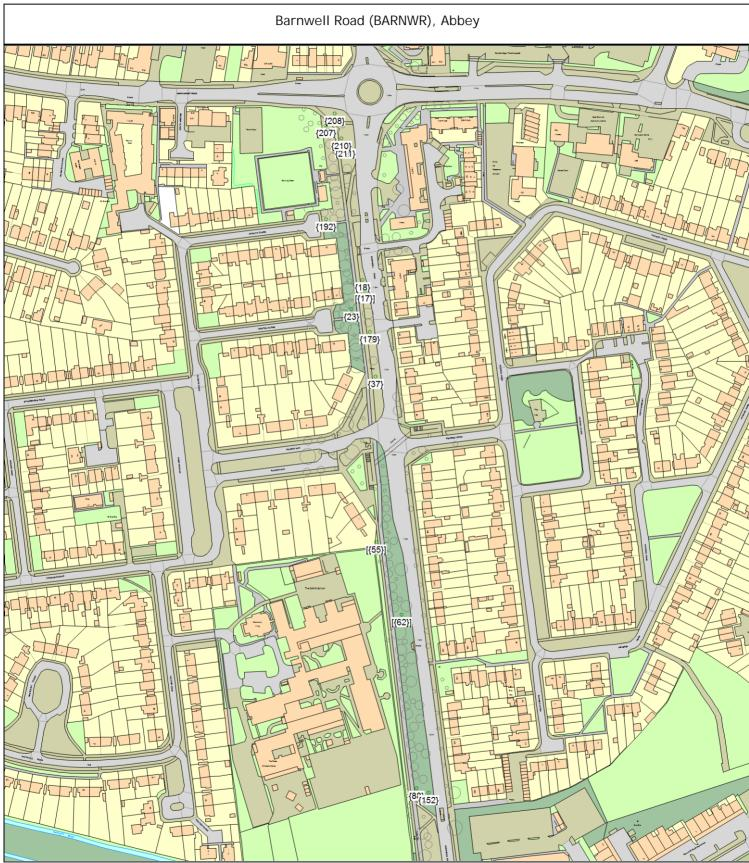
ARBORICULTURAL WORKS ORDER

Site Instruction

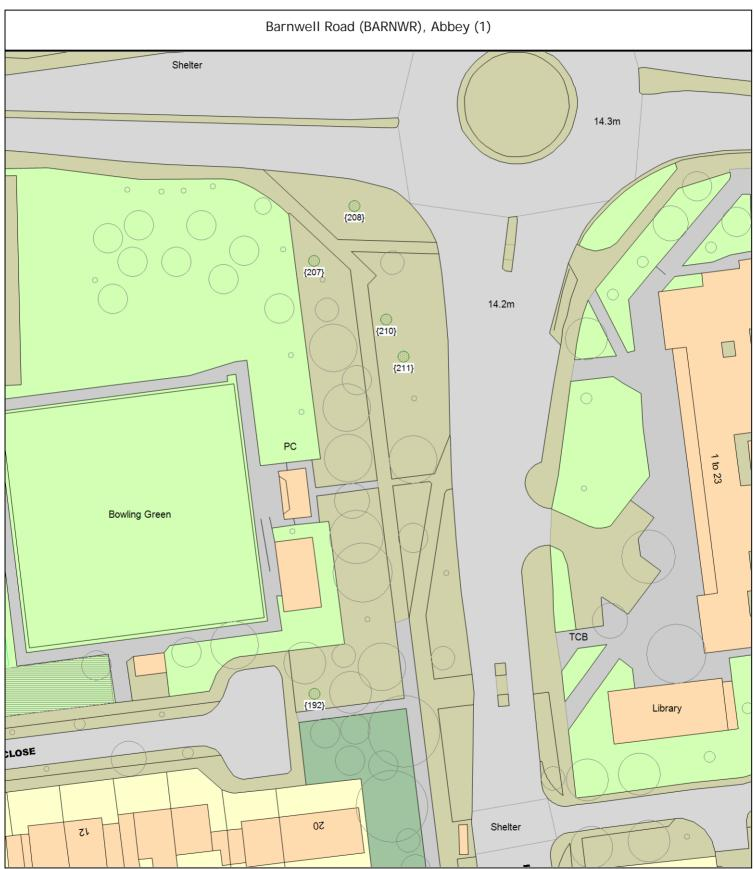
Tree/Item code Species/Work required	Quantity
Sgl/95 (023284) Maple (Field Cv.) (Acer campestre 'Elsrijk') PLOT Planting specification - Other (See comments) Whitehill Environmental Improvement Plan 2022	1 tree
Sgl/96 (023280) Maple (Field Cv.) (Acer campestre 'Elsrijk') PLOT Planting specification - Other (See comments) Whitehill Environmental Improvement Plan 2022	1 tree
Sgl/99 (023261) Maple (Field Cv.) (Acer campestre 'Elsrijk') PLOT Planting specification - Other (See comments) Whitehill Environmental Improvement Plan 2022	1 tree
Sgl/122 (023328) Maple (Field Cv.) (Acer campestre 'Louisa Red Shine') PLOT Planting specification - Other (See comments) Whitehill Environmental Improvement Plan 2022	1 tree

Contractor:		
	Issu	ed by:
		Matthew Magrath



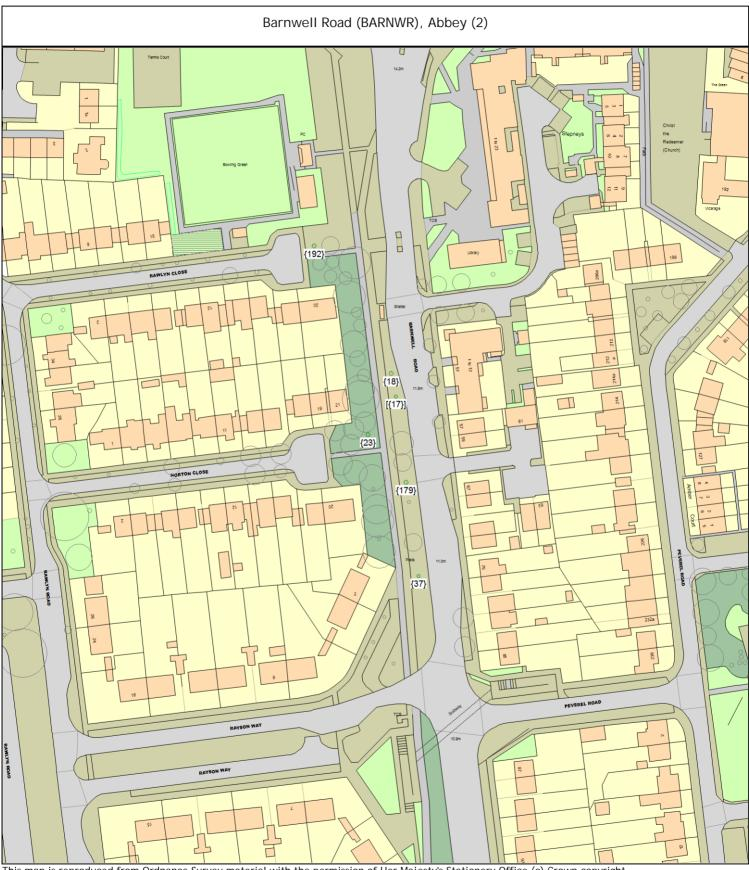


This map is reproduced from Ordnance Survey material with the permission of Her Majesty's Stationery Office (c) Crown copyright. Unauthorised reproduction infringes Crown copyright and may lead to prosecution or civil proceedings." Cambridge City Council (Licence No. 100019730) 2006.



This map is reproduced from Ordnance Survey material with the permission of Her Majesty's Stationery Office (c) Crown copyright. Unauthorised reproduction infringes Crown copyright and may lead to prosecution or civil proceedings." Cambridge City Council (Licence No. 100019730) 2006.





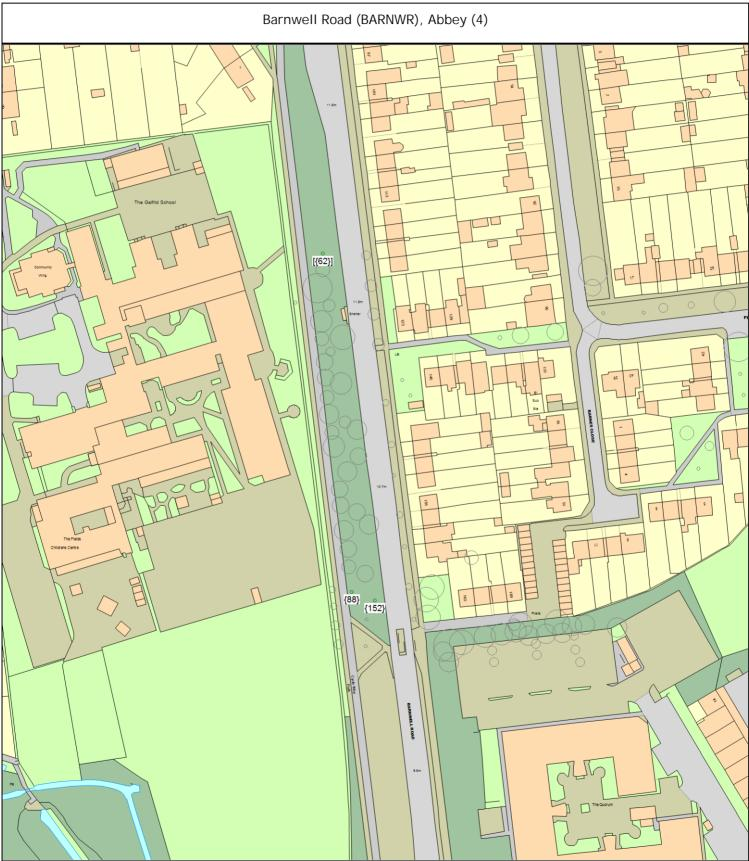
This map is reproduced from Ordnance Survey material with the permission of Her Majesty's Stationery Office (c) Crown copyright. Unauthorised reproduction infringes Crown copyright and may lead to prosecution or civil proceedings." Cambridge City Council (Licence No. 100019730) 2006.





This map is reproduced from Ordnance Survey material with the permission of Her Majesty's Stationery Office (c) Crown copyright. Unauthorised reproduction infringes Crown copyright and may lead to prosecution or civil proceedings." Cambridge City Council (Licence No. 100019730) 2006.





This map is reproduced from Ordnance Survey material with the permission of Her Majesty's Stationery Office (c) Crown copyright. Unauthorised reproduction infringes Crown copyright and may lead to prosecution or civil proceedings." Cambridge City Council (Licence No. 100019730) 2006.

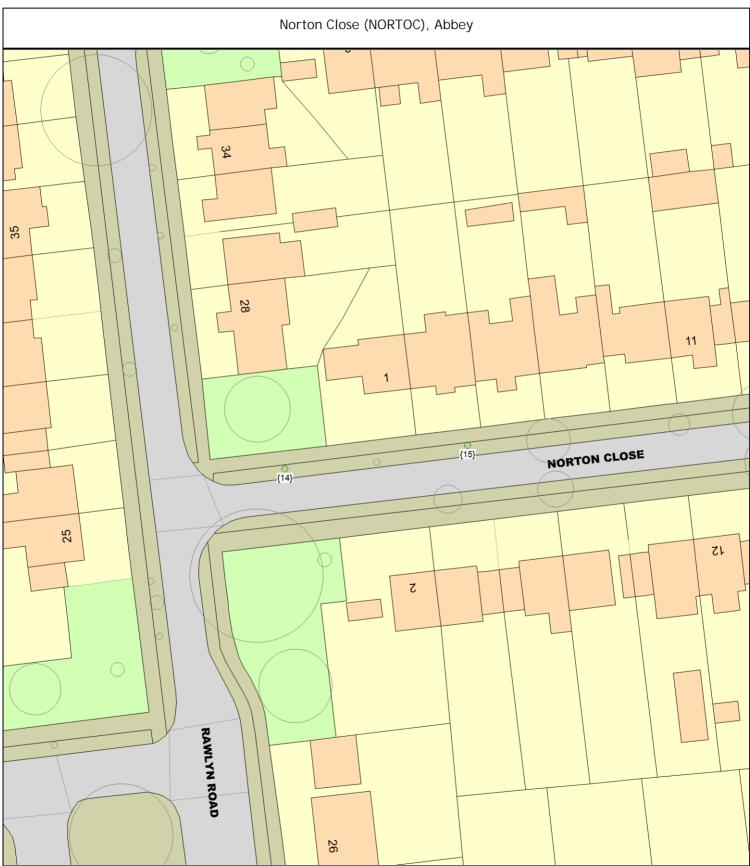




This map is reproduced from Ordnance Survey material with the permission of Her Majesty's Stationery Office (c) Crown copyright. Unauthorised reproduction infringes Crown copyright and may lead to prosecution or civil proceedings." Cambridge City Council (Licence No. 100019730) 2006.

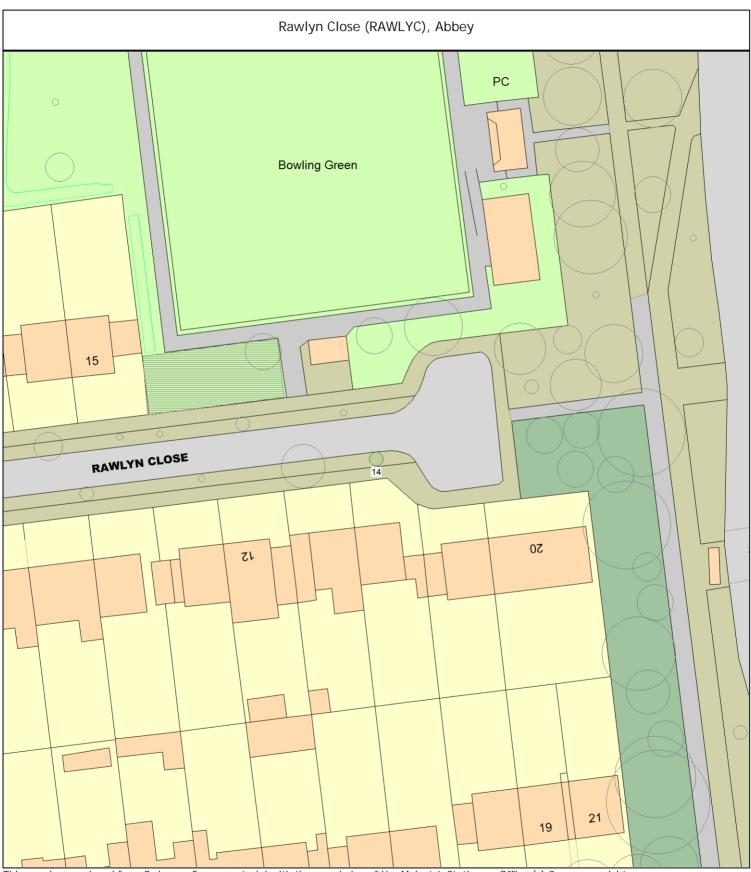






This map is reproduced from Ordnance Survey material with the permission of Her Majesty's Stationery Office (c) Crown copyright. Unauthorised reproduction infringes Crown copyright and may lead to prosecution or civil proceedings." Cambridge City Council (Licence No. 100019730) 2006.





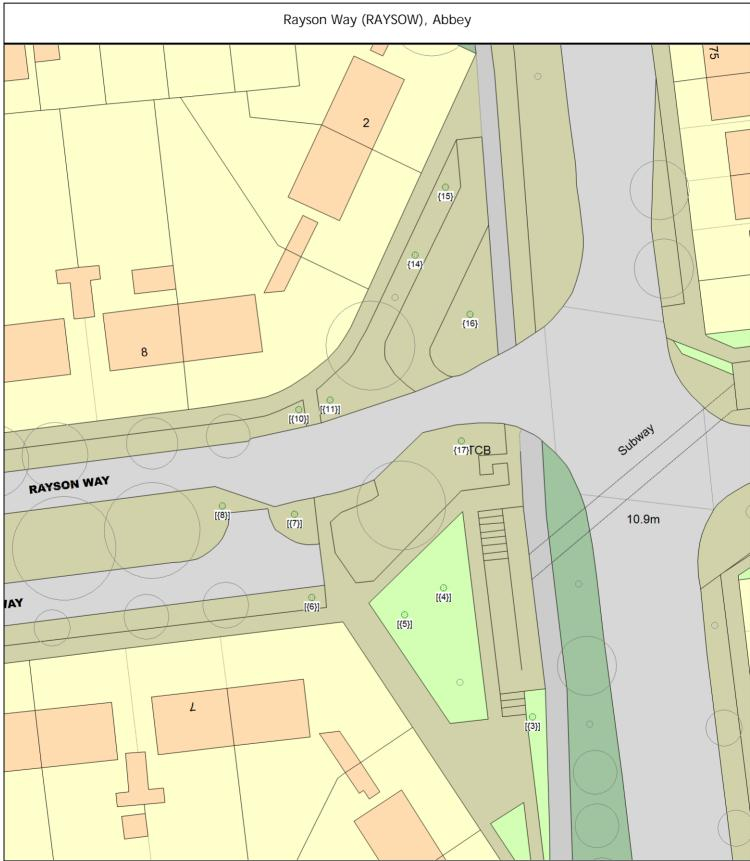
This map is reproduced from Ordnance Survey material with the permission of Her Majesty's Stationery Office (c) Crown copyright. Unauthorised reproduction infringes Crown copyright and may lead to prosecution or civil proceedings." Cambridge City Council (Licence No. 100019730) 2006.





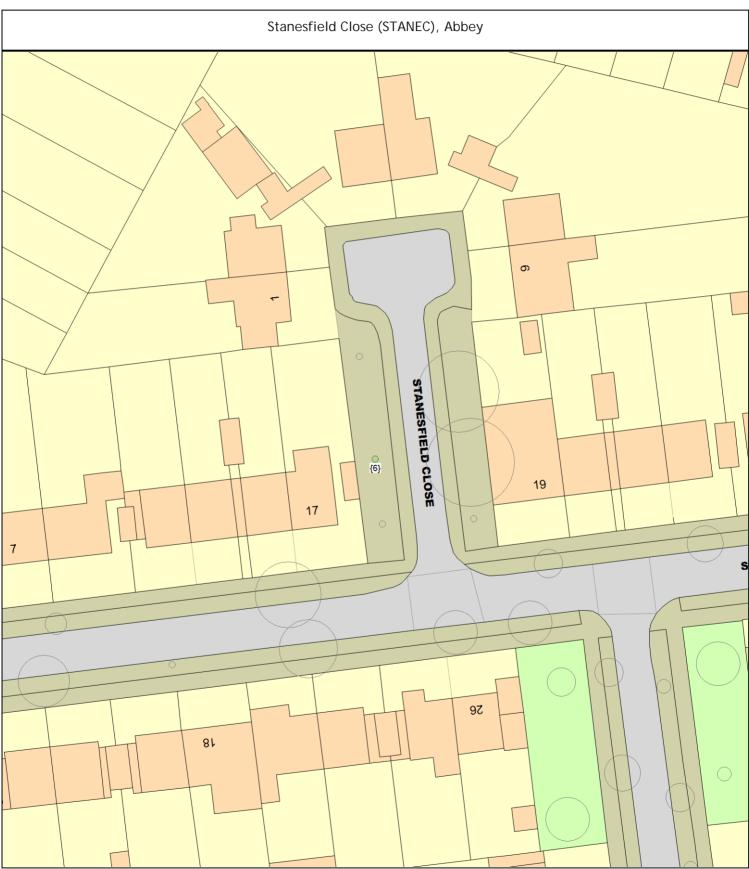
This map is reproduced from Ordnance Survey material with the permission of Her Majesty's Stationery Office (c) Crown copyright. Unauthorised reproduction infringes Crown copyright and may lead to prosecution or civil proceedings." Cambridge City Council (Licence No. 100019730) 2006.





This map is reproduced from Ordnance Survey material with the permission of Her Majesty's Stationery Office (c) Crown copyright. Unauthorised reproduction infringes Crown copyright and may lead to prosecution or civil proceedings." Cambridge City Council (Licence No. 100019730) 2006.





This map is reproduced from Ordnance Survey material with the permission of Her Majesty's Stationery Office (c) Crown copyright. Unauthorised reproduction infringes Crown copyright and may lead to prosecution or civil proceedings." Cambridge City Council (Licence No. 100019730) 2006.





This map is reproduced from Ordnance Survey material with the permission of Her Majesty's Stationery Office (c) Crown copyright. Unauthorised reproduction infringes Crown copyright and may lead to prosecution or civil proceedings." Cambridge City Council (Licence No. 100019730) 2006.





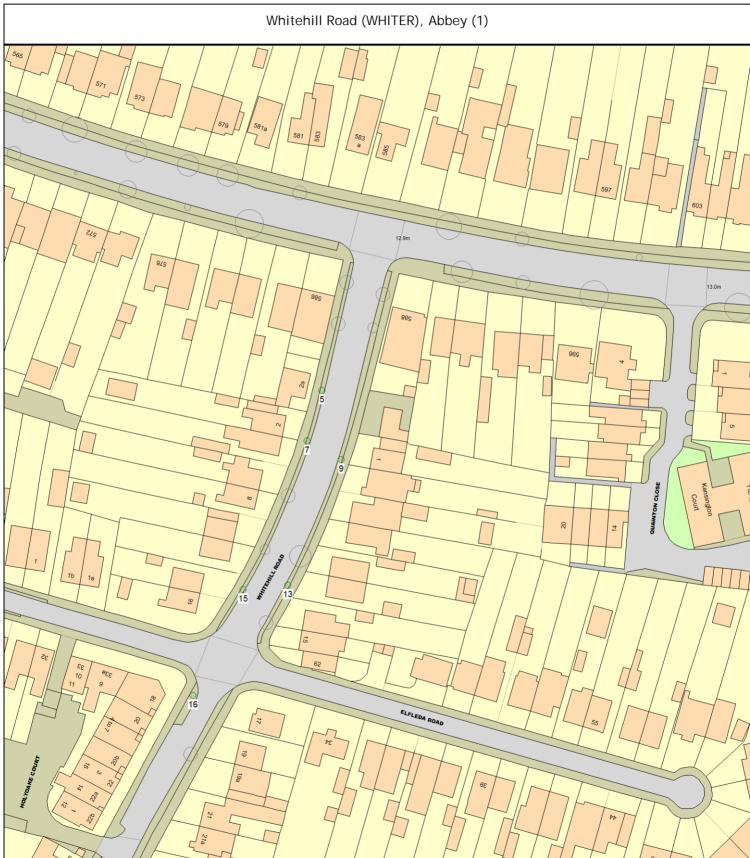
This map is reproduced from Ordnance Survey material with the permission of Her Majesty's Stationery Office (c) Crown copyright. Unauthorised reproduction infringes Crown copyright and may lead to prosecution or civil proceedings." Cambridge City Council (Licence No. 100019730) 2006.





This map is reproduced from Ordnance Survey material with the permission of Her Majesty's Stationery Office (c) Crown copyright. Unauthorised reproduction infringes Crown copyright and may lead to prosecution or civil proceedings." Cambridge City Council (Licence No. 100019730) 2006.





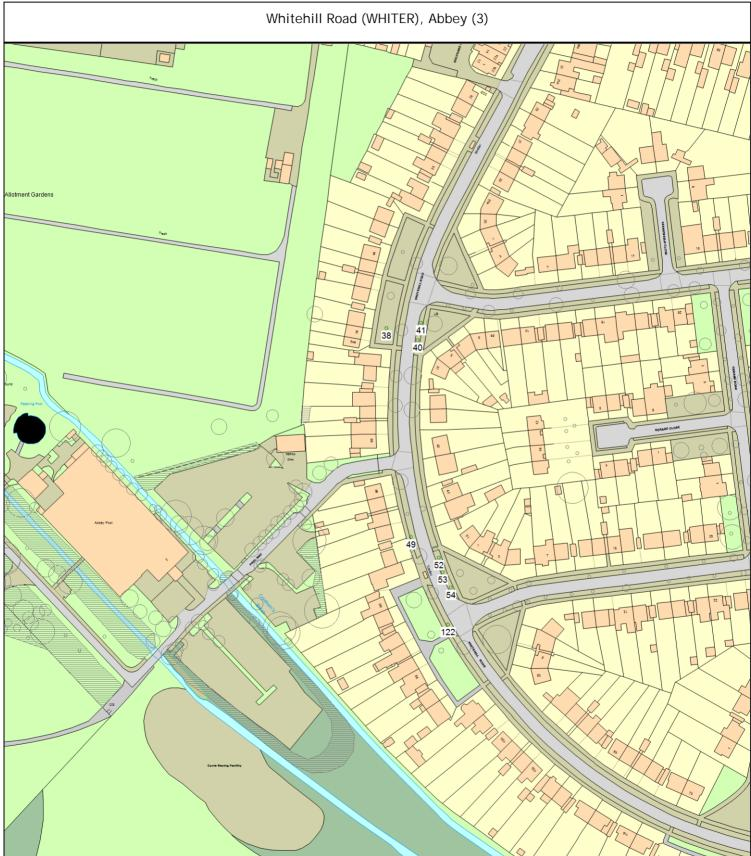
This map is reproduced from Ordnance Survey material with the permission of Her Majesty's Stationery Office (c) Crown copyright. Unauthorised reproduction infringes Crown copyright and may lead to prosecution or civil proceedings." Cambridge City Council (Licence No. 100019730) 2006.





This map is reproduced from Ordnance Survey material with the permission of Her Majesty's Stationery Office (c) Crown copyright. Unauthorised reproduction infringes Crown copyright and may lead to prosecution or civil proceedings." Cambridge City Council (Licence No. 100019730) 2006.





This map is reproduced from Ordnance Survey material with the permission of Her Majesty's Stationery Office (c) Crown copyright. Unauthorised reproduction infringes Crown copyright and may lead to prosecution or civil proceedings." Cambridge City Council (Licence No. 100019730) 2006.



Item Ref: 01872



This map is reproduced from Ordnance Survey material with the permission of Her Majesty's Stationery Office (c) Crown copyright. Unauthorised reproduction infringes Crown copyright and may lead to prosecution or civil proceedings." Cambridge City Council (Licence No. 100019730) 2006.





This map is reproduced from Ordnance Survey material with the permission of Her Majesty's Stationery Office (c) Crown copyright. Unauthorised reproduction infringes Crown copyright and may lead to prosecution or civil proceedings." Cambridge City Council (Licence No. 100019730) 2006.