TREE WORKS NOTIFICATION - PLANNED TREE WORKS

1892 / Subsidence Risk Abatement works, Kings Hedges Road

A brief outline of the planned work can be found in the table below; however, full details can be found in the attached schedules and maps. I refer you to Policy GM3 of the Cambridge City Council Citywide Tree Strategy 2016-2026 Part 2:

"All planned tree works will be published on the Council website and through site notices for the community to access at least 20 working days before implementation. The council sees this as an important tool for communicating to the local community about tree work planned for their area and the reasons why the works are necessary."

https://www.cambridge.gov.uk/tree-strategy

The notification period will run for **20 days** from the date of publication of the schedule.

The in this schedule is to remove an early mature alder growing on County Highway land.

Ref:	1892 / SRA Kings Hedges Road				
Wards included	with	in planned works:			
Abbey		East Chesterton		Queen Ediths	
Arbury		Kings Hedges	Х	Romsey	
Castle		Market		Trumpington	
Cherry Hinton		Newnham		West Chesterton	
Coleridge		Petersfield			
Within the follow	wing	Council service ar	eas:		_
Highways	X	Housing		Parks	

Brief description of the works and approximate number of trees involved

The work involves removing 1x alder tree on a precautionary basis to mitigate subsidence of a neighbouring property. The tree grows amongst a belt of other early mature trees and its removal will have limited impact on visual amenity.

For a street view from Kings Hedges Road -

https://goo.gl/maps/U3NpT55VPAhxnz9S6

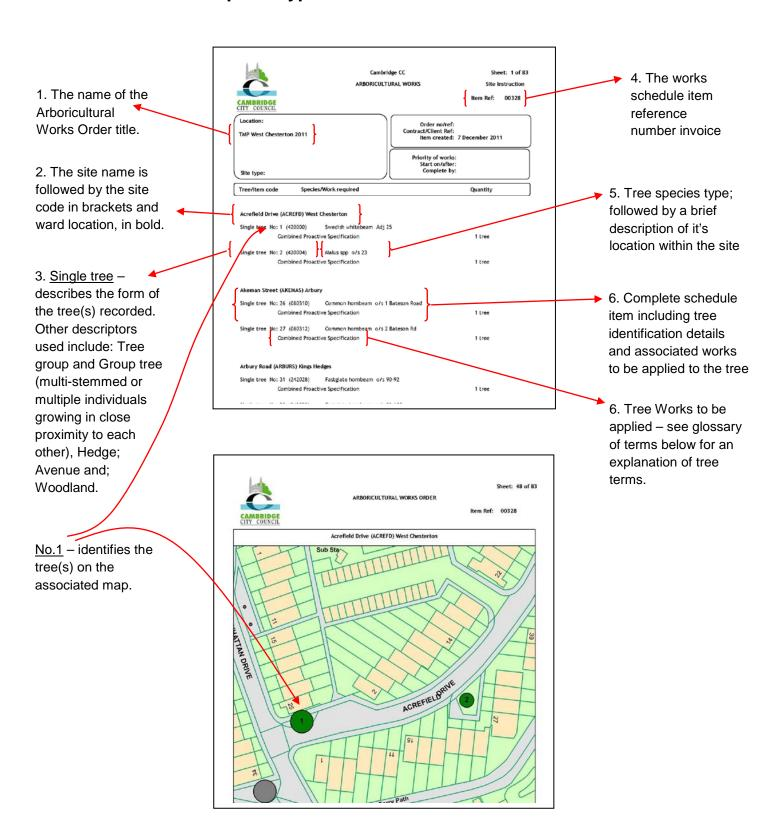
Please note: where trees are due to be felled, these are marked on-site with green tape.

Arboricultural Works Order – EXPLANATORY NOTE

(21 June 2016)

Arboricultural Works Orders are ordered by alphabetically by ward name and by site name e.g. road, street, park.

Example of typical Arboricultural Works Order





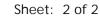
Cambridge CC ARBORICULTURAL WORKS ORDER

Sheet: 1 of 2
Site Instruction

Matthew Magrath

Item Ref: 01892

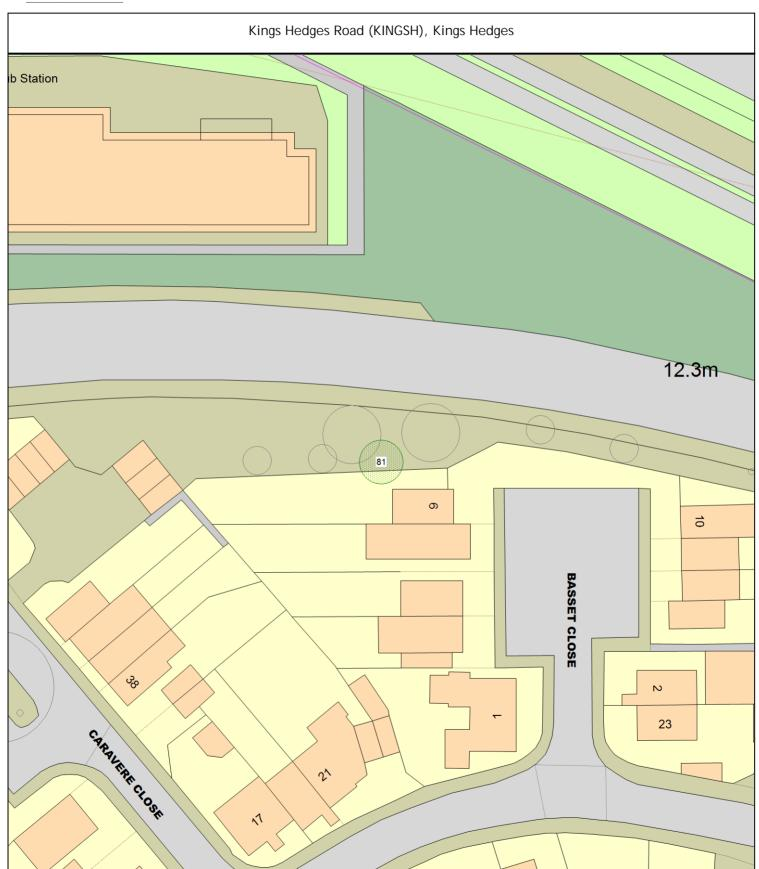
CAMBRIDGE CITY COUNCIL	
Location: SRA Kings Hedges Road	Order no/ref: Contract/Client Ref: Item created: 27 June 2022
Site type:	Priority of works: Start on/after: 20 July 2022 Complete by: 30 September 2022
Tree/Item code Species/Work required	Quantity
ings Hedges Road (KINGSH), Kings Hedges	
SgI/81 (227420) Alder (Italian) (Alnus cordata) see plan RKR Rem - tree and kill root	1 tree
Schedule item analysis :-	
RKR Rem - tree and kill root	1 tree
Contractor:	
	Issued by:





CAMBRIDGE CITY COUNCIL

Item Ref: 01892



This map is reproduced from Ordnance Survey material with the permission of Her Majesty's Stationery Office (c) Crown copyright.

Unauthorised reproduction infringes Crown copyright and may lead to prosecution or civil proceedings." Cambridge City Council (Licence No. 100019730) 2006.