TREE WORKS NOTIFICATION - PLANNED TREE PLANTING

Schedule reference: 1885

A brief outline of the planned planting can be found in the table below; however, full details can be found in the attached schedules and maps. I refer you to Policy GM3 of the Cambridge City Council Citywide Tree Strategy 2016-2026 Part 2:

"All planned tree works will be published on the Council website and through site notices for the community to access at least 20 working days before implementation. The council sees this as an important tool for communicating to the local community about tree work planned for their area and the reasons why the works are necessary."

https://www.cambridge.gov.uk/tree-strategy

The notification period will run for **20 days** from the date of publication of the schedule.

The the works within this schedule consists of replacement planting for trees that have been removed.

Ref:	188	1885 / Tree planting citywide				
Wards included	l withi	n planned works:				
Abbey	Х	East Chesterton	Х	Queen Ediths	X	
Arbury	Х	Kings Hedges	Χ	Romsey	Х	
Castle	Х	Market	Χ	Trumpington	Х	
Cherry Hinton	Х	Newnham		West Chesterton	Х	
Coleridge	Х	Petersfield	Χ			
Within the following Council service areas:						
Highways	Х	Housing	Х	Parks	Х	

and sites can be found in the index pages that follow this cover sheet.

INDEX

Site index		Howard Road	2
	Count	Hulatt Road	1
Akeman Street	1	Huntingdon Road	1
Ancaster Way	1	Keates Road	1
Anns Road	2	Kelsey Crescent	1
Apthorpe Way	6	Keynes Road	1
Ashbury Close	2	Kings Hedges Road	1
Ashfield Road	1	Kirkby Close	1
Augustus Close	1	Leete Road	4
Bancroft Close	4	Lichfield Road	1
Barnwell Road	1	Maltsters Way	1
Borrowdale	1	Metcalfe Road	3
Bramblefields Nature		Mill End Road	2
Reserve	1	Moyne Close	1
Brampton Road	1	New Street	1
Brierly Road Play Area	1	Newmarket Road	3
Brimley Road	2	Northampton Street	3
Britten Place	1	Nuffield Road	2
Brooklands Avenue	1	Nuns Way	1
Brookside	1	Oak Tree Avenue	1
Campkin Road	5	Paget Road	1
Chalfont Close	1	Peverel Close	2
Cheddars Lane	3	Peverel Road	4
Coldhams Lane	3	Queens Road	1
Colville Road	2	Rawlyn Close	2
Dennis Road	2	Rayleigh Close	1
Ditton Fields	3	Scotland Road	1
Ditton Lane	2		1
Ditton Walk	1	Shepherds Close	1
Drayton Close	1	Shirley Grove	1
Drayton Road	1	Sidney Farm Road	-
Dudley Road Play Area	1	Silverwood Close	1
Dundee Close	1	Spalding Way	2
-	· ·	St Thomas's Road	1
East Road Flats	5 3	Teversham Drift	3
East Road Flats		Thorleye Road	1
Ekin Road	1	Tilyard Way	1
Fairfax Road	1	Turpyn Court	1
Fallowfield	1	Wadloes Road	1
Fishers Lane	2	Walpole Road	3
Gisborne Road	1	Warwick Road	1
Godwin Close	1	Whitehill Road	1
Golding Road	5	Windsor Road	2
Greystoke Court	1	Woodlark Road	1
Greystoke Road	1	Wulfstan Way	1
Gunhild Close	1	Wycliffe Road	2
Gunhild Way	1	Grand Total	154
Hauxton Road	1		
Haviland Way	2		
Hawthorn Way	1		
Helen Close	1		
High Street, Cherry Hinton	1		
Hinton Avenue	1		

Species by site index		Betula albosinensis	
	Count	'Fascination' Cheddars Lane	1 3
Akeman Street	1	Platanus orientalis 'Minaret'	3
Alnus incana 'Aurea'	1	Coldhams Lane	3
Ancaster Way	1	Hippophae salicifolia	<u> </u>
Corylus colurna Anns Road	1 2	'Streetwise'	1
	1	Tilia cordata 'Roelvo'	2
Acer campestre 'Lienco' Koelreuteria paniculata	1	Colville Road	2
Apthorpe Way	6	Acer buergerianum	1
Euonymus europaeus 'Red	<u> </u>	Malus baccata 'Street	
Cascade'	3	Parade'	1
Malus toringo 'Brouwers	-	Dennis Road	2
Beauty'	2	Cercis siliquastrum	1
Sorbus aria 'Majestica'	1	Euonymus europaeus 'Red	4
Ashbury Close	2	Cascade' Ditton Fields	1
Cercis siliquastrum	1		3
Crataegus x prunifolia	1	Crataegus x lavallei	1
Ashfield Road	1	Metasequoia —_glyptostroboides	2
Hippophae salicifolia		Ditton Lane	2
'Streetwise'	1	Liriodendron tulipifera	2
Augustus Close	1	Ditton Walk	1
Parrotia persica	1	Malus toringo 'Brouwers	•
Bancroft Close	4	—Beauty'	1
Betula albosinensis 'Fascination'	3	Drayton Close	1
Malus toringo 'Brouwers	3	Parrotia persica 'Vanessa'	1
Beauty'	1	Drayton Road	1
Barnwell Road	1	Sorbus x intermedia	
Prunus 'Tai Haku'	1	'Brouwers'	1
Borrowdale	1	Dudley Road Play Area	1
Euonymus europaeus 'Red		Fagus sylvatica	4
Cascade'	1	'Aspleniifolia'	1
Bramblefields Nature	_	Dundee Close	1
Reserve	1	Euonymus europaeus 'Red Cascade'	1
Tilia platyphyllos	1	East Road	5
Brampton Road	1	Alnus glutinosa 'Imperialis'	1
Betula pendula 'Dalecarlica'	1	Cercis siliquastrum	2
Brierly Road Play Area	1	Platanus orientalis	2
Liriodendron tulipifera	1	East Road Flats	3
Brimley Road	2	Cercis siliquastrum	2
Sorbus torminalis	2	Liriodendron tulipifera	_ 1
Britten Place	1	Ekin Road	1
Corylus colurna	1	Koelreuteria paniculata	1
Brooklands Avenue	<u> </u>	Fairfax Road	1
Fagus orientalis 'Iskander'	1	Tilia cordata 'Roelvo'	1
Corpus kouse	<u> </u>	Fallowfield	1
Cornus kousa	1 5	Juglans nigra	1
Campkin Road Malus 'Evereste'	5 	Fishers Lane	2
Paulownia tomentosa	∠ 1	Betula nigra	2
Pinus pinea	1 1	Gisborne Road	1
Pyrus calleryana	ı	Sorbus x thuringiaca	
'Chanticleer'	1	'Fastigiata'	1
	•	Godwin Close	1

Golding Road	5	Metcalfe Road	3
Cercis siliquastrum	1	Betula albosinensis	
Crataegus monogyna	1	'Fascination'	3
Crataegus x prunifolia	2	Mill End Road	2
Sorbus x thuringiaca		Cornus mas	1
'Fastigiata'	1	Sorbus aria 'Majestica'	1
Greystoke Court	1	Moyne Close	1
Euodia hupehensis	1	Nothofagus procera	1
Greystoke Road	1	New Street	1
Euodia hupehensis	1	Tilia cordata 'Roelvo'	<u>-</u> 1
Gunhild Close	1	Newmarket Road	3
Alnus spaethii	1	Tilia tomentosa 'Brabant'	3
•	1		
Gunhild Way	1	Northampton Street	3
Alnus incana 'Aurea'	1	Cercis siliquastrum	2
Hauxton Road	1	Metasequoia	4
Metasequoia		glyptostroboides	1
glyptostroboides	1	Nuffield Road	2
Haviland Way	2	Acer cappadocicum	2
Magnolia kobus	2	Nuns Way	1
Hawthorn Way	11	Euonymus europaeus 'Red	
Crataegus x prunifolia	1	Cascade'	1
Helen Close	1	Oak Tree Avenue	1
Koelreuteria paniculata	1	Acer platanoides	
High Street, Cherry Hinton	1	'Columnare'	1
Cercis siliquastrum	1	Paget Road	1
Hinton Avenue	1	Sorbus torminalis	1
Betula albosinensis	•	Peverel Close	2
'Fascination'	1	Juglans nigra	1
Howard Road	2	Prunus domestica ins	
Acer platanoides		'Cambridge Gage'	1
'Columnare'	1	Peverel Road	4
Betula ermanii	1	Euonymus europaeus 'Red	
	1	Cascade'	1
Hulatt Road	<u> </u>	Malus 'Evereste'	1
Mespilus germanica	1	Sorbus x thuringiaca	
Huntingdon Road	1	——'Fastigiata'	1
Gleditsia triacanthos	4	Tilia cordata 'Roelvo'	1
'Skyline'	1	Queens Road	1
Keates Road	1	Tilia x euchlora	<u>.</u> 1
Betula albosinensis	4	Rawlyn Close	2
'Fascination'	1	Betula utilis var.	
Kelsey Crescent	1	jacquemontii	1
Prunus 'Pandora'	1	Gleditsia triacanthos	ı
Keynes Road	11	'Skyline'	1
Betula nigra	1	Rayleigh Close	1
Kings Hedges Road	1	Metasequoia	<u> </u>
Acer x freemanii 'Autumn		glyptostroboides	1
Blaze'	1	Scotland Road	4
Kirkby Close	1	Platanus orientalis 'Minaret'	<u> </u>
Mespilus germanica	1		1
Leete Road	4	Shepherds Close	1
Alnus incana 'Aurea'	4	Betula albosinensis	4
	_	'Fascination'	1
Lichfield Road	1	Shirley Grove	1
Davidia involucrata	1	Acer x freemanii 'Armstrong'	1
Maltsters Way	1	Sidney Farm Road	1
Pyrus calleryana	_	Tilia tomentosa 'Brabant'	1
'Chanticleer'	1		

Silverwood Close	1	Alnus incana 'Aurea'	8
Malus trilobata	1	Alnus spaethii	1
Spalding Way	2	Amelanchier laevis 'Robin Hill'	1
Alnus incana 'Aurea'	2	Betula albosinensis 'Fascination'	10
St Thomas's Road	1	Betula ermanii	1
Pinus nigra ssp. nigra	1	Betula nigra	3
Teversham Drift	3	Betula pendula 'Dalecarlica'	1
Crataegus x lavallei	1	Betula utilis var. jacquemontii	1
Magnolia kobus	1	Cercis siliquastrum	10
Tilia tomentosa 'Brabant'	1	Cornus kousa	1
Thorleye Road	1	Cornus mas	1
Lagerstroemia indica		Corylus colurna	3
'Rosea'	1	Crataegus monogyna	1
Tilyard Way	1	Crataegus x lavallei	2
Corylus colurna	1	Crataegus x prunifolia	4
Turpyn Court	1	Davidia involucrata	1
Euonymus europaeus 'Red		Euodia hupehensis	2
Cascade'	1	Euonymus europaeus 'Red	
Wadloes Road	1	Cascade'	9
Prunus serrulata 'Sunset		Fagus orientalis 'Iskander'	1
Boulevard'	1	Fagus sylvatica 'Aspleniifolia'	1
Walpole Road	3	Gleditsia triacanthos 'Skyline'	2
Malus toringo 'Brouwers	4	Hippophae salicifolia 'Streetwise'	3
Beauty'	1	Juglans nigra	2
Malus trilobata	1	Koelreuteria paniculata	4
Morus nigra	1	Lagerstroemia indica 'Rosea'	1
Warwick Road	1	Liriodendron tulipifera	4
Ostrya carpinifolia	1	Magnolia 'Galaxy'	1
Whitehill Road	1	Magnolia kobus	3
Koelreuteria paniculata	1	Malus baccata 'Street Parade'	1
Windsor Road	2	Malus 'Evereste'	3
Acer buergerianum	1	Malus toringo 'Brouwers Beauty'	5
Sorbus aria 'Majestica' Woodlark Road	1	Malus trilobata	2 2
Amelanchier laevis 'Robin	1	Mespilus germanica	5
Hill'	1	Metasequoia glyptostroboides	5 1
Wulfstan Way	1	Morus nigra	1
Tilia tomentosa 'Brabant'	<u> </u>	Nothofagus procera	1
Wycliffe Road	2	Ostrya carpinifolia	1
	1	Parrotia persica Parrotia persica 'Vanessa'	1
Acer cappadocicum Hippophae salicifolia	Į.	Paulownia tomentosa	1
'Streetwise'	1		1
Grand Total	154	Pinus nigra ssp. nigra	1
Orania rotai	134	Pinus pinea Platanus orientalis	1
		Platanus orientalis 'Minaret'	2 4
		Prunus domestica ins 'Cambridge	4
		Gage'	1
Species index		Prunus 'Pandora'	1
	Count	Prunus serrulata 'Sunset Boulevard'	1
Acer buergerianum	2	Prunus 'Tai Haku'	1
Acer campestre 'Lienco'	1	Pyrus calleryana 'Chanticleer'	2
Acer cappadocicum	3	Sorbus aria 'Majestica'	3
Acer platanoides 'Columnare'	2	Sorbus torminalis	3
Acer x freemanii 'Armstrong'	1	Sorbus x intermedia 'Brouwers'	1
Acer x freemanii 'Autumn Blaze'	1	Sorbus x thuringiaca 'Fastigiata'	3
Alnus glutinosa 'Imperialis'	1	Tilia cordata 'Roelvo'	5

Grand Total	154
Tilia x euchlora	1
Tilia tomentosa 'Brabant'	6
Tilia platyphyllos	1

Ward index

	%	Count
Abbey	24%	37
Arbury	3%	5
Castle	6%	9
Cherry Hinton	18%	28
Coleridge	11%	17
East Chesterton	6%	10
Kings Hedges	12%	18
Market	1%	2
Petersfield	3%	5
Queen Ediths	5%	8
Romsey	3%	5
Trumpington	3%	5
West Chesterton	3%	5
Grand Total	100%	154

Site type index

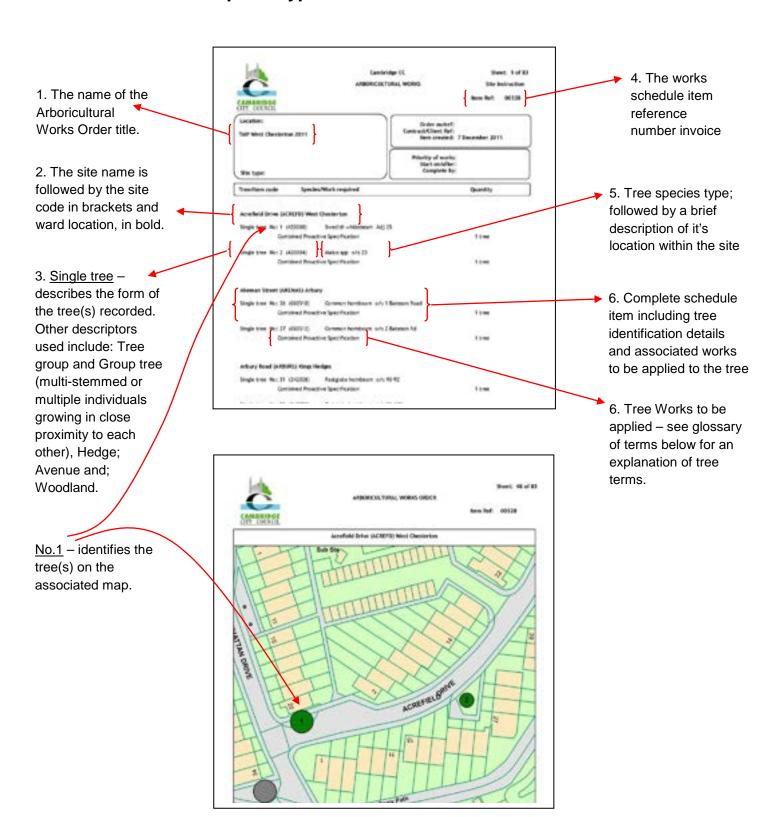
	Count
highways	100
housing	
communal	50
parks	4
Grand Total	154

Arboricultural Works Order – EXPLANATORY NOTE

(21 June 2016)

Arboricultural Works Orders are ordered by alphabetically by ward name and by site name e.g. road, street, park.

Example of typical Arboricultural Works Order





ARBORICULTURAL WORKS ORDER

Sheet: 1 of 113

Site Instruction

Item Ref: 01885

Location:

PLA Main batch 154 trees

Order no/ref: Contract/Client Ref:

Item created: 18 June 2022

Priority of works:

Start on/after: 28 November 2022 Complete by: 03 March 2023

Site type:

Tree/Item code Species/Work required

Quantity

Akeman Street (AKEMAS), Arbury

SqI/33 (541600) Alder (Golden) (Alnus incana 'Aurea') o/s 14 PLOT Planting specification - Other (See comments)

1 tree

Ancaster Way (ANCASW), Coleridge

SgI/6 (180024) Hazel (Turkish) (Corylus colurna) green space PLOT Planting specification - Other (See comments)

1 tree

Anns Road (ANNSRO), Abbey

SgI/1 (023608) Pride of India (Common) (Koelreuteria paniculata) s/o 1 Anns Rd PLOT Planting specification - Other (See comments)

1 tree

SgI/19 (028604) Maple (Field Cv.) (Acer campestre 'Lienco') car park o/s 24

PLOT Planting specification - Other (See comments)

1 tree

Apthorpe Way (APTHOW), Kings Hedges

SgI/14 (234848) Apple (Crab Cv.) (Malus toringo 'Brouwers Beauty') see plan

PLOT Planting specification - Other (See comments)

1 tree

SqI/40 (234952) Euonymus (Spindle Cv.) (Euonymus europaeus 'Red Cascade') s/o 32 Beales Way PLOT Planting specification - Other (See comments)

1 tree

SgI/41 (234956) Euonymus (Spindle Cv.) (Euonymus europaeus 'Red Cascade') s/o 32 Beales Way PLOT Planting specification - Other (See comments) 1 tree

Sorbus (Whitebeam Cv.) (Sorbus aria 'Majestica') s/o 32 Beales Way SqI/42 (234960) PLOT Planting specification - Other (See comments)

1 tree



ARBORICULTURAL WORKS ORDER

Sheet: 2 of 113

Site Instruction

Tree/Item code Species/Work required	Quantity
Sgl/47 (234972) Euonymus (Spindle Cv.) (Euonymus europaeus 'Red Cascade') PLOT Planting specification - Other (See comments)	s/o 18 1 tree
Sgl/62 (235028) Apple (Crab Cv.) (Malus toringo 'Brouwers Beauty') Front of 3 PLOT Planting specification - Other (See comments)	Apthorpe way 1 tree
Ashbury Close (ASHBUD), Coleridge	
Sgl/8 (189832) Thorn (Broad Leaved Cockspur) (Crataegus x prunifolia) o/s 14 PLOT Planting specification - Other (See comments)	1/17 1 tree
Sgl/39 (189932) Judas Tree (Common) (Cercis siliquastrum) o/s 29 PLOT Planting specification - Other (See comments)	1 tree
Ashfield Road (ASHFIR), East Chesterton	
Sgl/16 (051058) Sea Buckthorn (Willow Leaved) (Hippophae salicifolia 'Streetv PLOT Planting specification - Other (See comments)	vise') opp 17/19 1 tree
Augustus Close (AUGUSC), Kings Hedges	
SgI/18 (236040) Persian Ironwood (Common) (Parrotia persica) o/s 38 PLOT Planting specification - Other (See comments)	1 tree
Bancroft Close (BANCRC), Coleridge	
Sgl/3 (180208) Birch (Chinese Red Barked) (Betula albosinensis 'Fascination') PLOT Planting specification - Other (See comments)	o/s 5-6 1 tree
Sgl/9 (180232) Apple (Crab Cv.) (Malus toringo 'Brouwers Beauty') o/s 24 PLOT Planting specification - Other (See comments)	1 tree
SgI/15 (180256) Birch (Chinese Red Barked) (Betula albosinensis 'Fascination') PLOT Planting specification - Other (See comments)	o/s 7/9 1 tree
SgI/18 (180268) Birch (Chinese Red Barked) (Betula albosinensis 'Fascination') PLOT Planting specification - Other (See comments)	o/s 20 1 tree



ARBORICULTURAL WORKS ORDER

Sheet: 3 of 113

Site Instruction

Tree/Item code Species/Work required	Quantity			
Barnwell Road (BARNWR), Abbey				
Sgl/279 (012360) Prunus (Flowering Cherry) (Prunus 'Tai Haku') PLOT Planting specification - Other (See comments)	1 tree			
Borrowdale (BORROW), Arbury				
SgI/13 (081848) Euonymus (Spindle Cv.) (Euonymus europaeus 'Red Cascade') o/s 6 PLOT Planting specification - Other (See comments)	1 tree			
Bramblefields Nature Reserve (BRAMBN), East Chesterton				
Sgl/88 (047424) Lime (Large Leaf) (Tilia platyphyllos) PLOT Planting specification - Other (See comments)	1 tree			
Brampton Road (BRAMPR), Romsey				
Sgl/49 (537260) Birch (Swedish) (Betula pendula 'Dalecarlica') PLOT Planting specification - Other (See comments)	1 tree			
Brierly Road Play Area (BRIERR), Arbury				
SgI/9 (503840) Tulip Tree (Common) (Liriodendron tulipifera) PLOT Planting specification - Other (See comments)	1 tree			
Brimley Road (BRIMLR), Arbury				
SgI/7 (082424) Sorbus (Wild Service Tree) (Sorbus torminalis) opp Montgomery Road PLOT Planting specification - Other (See comments)	1 tree			
Sgl/15 (082456) Sorbus (Wild Service Tree) (Sorbus torminalis) o/s 23 PLOT Planting specification - Other (See comments)	1 tree			



ARBORICULTURAL WORKS ORDER

Sheet: 4 of 113

Site Instruction

Item Ref: 01885

1 tree

Species/Work required Tree/Item code Quantity Britten Place (BRITTP), Coleridge SgI/14 (181052) Hazel (Turkish) (Corylus colurna) PLOT Planting specification - Other (See comments) 1 tree Brooklands Avenue (BROOKA), Trumpington SgI/34 (381732) Beech (Oriental Cv.) (Fagus orientalis 'Iskander') opp Lamp post No.10 PLOT Planting specification - Other (See comments) 1 tree Brookside (BROOKT), Trumpington SqI/10 (389652) Cornus (Flowering Dogwood) (Cornus kousa) Near foot bridge on conduit PLOT Planting specification - Other (See comments) 1 tree Campkin Road (CAMPKR), Kings Hedges SgI/87 (222940) Apple (Crab Cv.) (Malus 'Evereste') o/s 117 PLOT Planting specification - Other (See comments) 1 tree SgI/88 (222944) Apple (Crab Cv.) (Malus 'Evereste') o/s 121/123 PLOT Planting specification - Other (See comments) 1 tree Pear (Callery Cv.) (Pyrus calleryana 'Chanticleer') s/o Atkins Close flats Sql/164 (223236) PLOT Planting specification - Other (See comments) 1 tree Foxglove Tree (Common) (Paulownia tomentosa) Sql/230 (228012) PLOT Planting specification - Other (See comments) 1 tree SqI/233 (228024) Pine (Stone) (Pinus pinea) PLOT Planting specification - Other (See comments) 1 tree Chalfont Close (CHALFC), Cherry Hinton Birch (Chinese Red Barked) (Betula albosinensis 'Fascination') o/s 42/44 SgI/3 (140608)

PLOT Planting specification - Other (See comments)



ARBORICULTURAL WORKS ORDER

Sheet: 5 of 113

Site Instruction

Tree/Item code Species/Work required	Quantity
Cheddars Lane (CHEDDL), Abbey	
SgI/3 (011208) Plane (Oriental Cv.) (Platanus orientalis 'Minaret') OP MAZDA PLOT Planting specification - Other (See comments)	1 tree
SgI/4 (028400) Plane (Oriental Cv.) (Platanus orientalis 'Minaret') OP MAZDA PLOT Planting specification - Other (See comments)	1 tree
SgI/5 (028404) Plane (Oriental Cv.) (Platanus orientalis 'Minaret') PLOT Planting specification - Other (See comments)	1 tree
Coldhams Lane (COLDHM), Cherry Hinton	
Sgl/5 (012052) Sea Buckthorn (Willow Leaved) (Hippophae salicifolia 'Streetwi Shelter/Allotments	ise') Opposite Bus
PLOT Planting specification - Other (See comments)	1 tree
SgI/155 (141820) Lime (Small Leaved Cv.) (Tilia cordata 'Roelvo') adj Lamp po PLOT Planting specification - Other (See comments)	ost 91 1 tree
Sgl/169 (141876) Lime (Small Leaved Cv.) (Tilia cordata 'Roelvo') o/s 580/582 PLOT Planting specification - Other (See comments)	2 1 tree
Colville Road (COLVIR), Cherry Hinton	
SgI/71 (142212) Apple (Siberian Crab Cv.) (Malus baccata 'Street Parade') o/s PLOT Planting specification - Other (See comments)	18/20 1 tree
Sgl/72 (142216) Maple (Trident) (Acer buergerianum) ==> Malus baccata 'Stree PLOT Planting specification - Other (See comments)	et Parade' o/s 14 1 tree
Dennis Road (DENNIS), Abbey	
SgI/34 (024727) Euonymus (Spindle Cv.) (Euonymus europaeus 'Red Cascade') PLOT Planting specification - Other (See comments)	o/s 29 1 tree
SgI/79 (028800) Judas Tree (Common) (Cercis siliquastrum) opp. 55 PLOT Planting specification - Other (See comments)	1 tree



ARBORICULTURAL WORKS ORDER

Sheet: 6 of 113

Site Instruction

Tree/Item code	Species/Work required	Quantity		
Ditton Fields (DITTOF) Abbev			
Dittorrieds (Dirror), Abbey				
, ,	Thorn (Hybrid Cockspur) (Crataegus x lavallei) shubbery o/s 289 g specification - Other (See comments)	1 tree		
Sgl/113 (012088) PLOT Planting	Dawn Redwood (Common) (Metasequoia glyptostroboides) o/s 50- 52 g specification - Other (See comments)	1 tree		
SgI/122 (012836) PLOT Planting	Dawn Redwood (Common) (Metasequoia glyptostroboides) g specification - Other (See comments)	1 tree		
Ditton Lane (DITTOL),	Abbey			
Sgl/39 (012780) PLOT Planting	Tulip Tree (Common) (Liriodendron tulipifera) opp 60/62 g specification - Other (See comments)	1 tree		
SgI/40 (012784) PLOT Planting	Tulip Tree (Common) (Liriodendron tulipifera) g specification - Other (See comments)	1 tree		
Ditton Walk (DITTOW)	, Abbey			
SgI/22 (022456) PLOT Planting	Apple (Crab Cv.) (Malus toringo 'Brouwers Beauty') o/s 118 g specification - Other (See comments)	1 tree		
Drayton Close (DRAYT	C), Cherry Hinton			
•	Persian Ironwood (Cv.) (Parrotia persica 'Vanessa') o/s 18 g specification - Other (See comments)	1 tree		
Drayton Road (DRAYT	R), Cherry Hinton			
SgI/29 (143716) PLOT Planting	Sorbus (Swedish Whitebeam Cv.) (Sorbus x intermedia 'Brouwers') o/s 1 specification - Other (See comments)	1 1 tree		



ARBORICULTURAL WORKS ORDER

Sheet: 7 of 113

Site Instruction

Tree/Item code Species/Work required	Quantity
Dudley Road Play Area (DUDLET), Abbey	
Sgl/58 (514424) Beech (Fern Leaf) (Fagus sylvatica 'Aspleniifolia') PLOT Planting specification - Other (See comments)	1 tree
Dundee Close (DUNDEC), East Chesterton	
SgI/14 (041852) Euonymus (Spindle Cv.) (Euonymus europaeus 'Red Cascade') o/s 25 PLOT Planting specification - Other (See comments)	1 tree
East Road (EASTRP), Petersfield	
SgI/7 (300632) Judas Tree (Common) (Cercis siliquastrum) ROUNDABOUT PLOT Planting specification - Other (See comments)	1 tree
SgI/12 (300648) Judas Tree (Common) (Cercis siliquastrum) ROUNDABOUT PLOT Planting specification - Other (See comments)	1 tree
Sgl/26 (300696) Alder (Cut Leaved) (Alnus glutinosa 'Imperialis') o/s 120 PLOT Planting specification - Other (See comments)	1 tree
SgI/45 (300768) Plane (Oriental) (Platanus orientalis) PLOT Planting specification - Other (See comments)	1 tree
SgI/47 (300776) Plane (Oriental) (Platanus orientalis) PLOT Planting specification - Other (See comments)	1 tree
East Road Flats (EASTRO), Petersfield	
Sgl/8 (303416) Judas Tree (Common) (Cercis siliquastrum) SEE PLAN/Ashley Court PLOT Planting specification - Other (See comments)	1 tree
Sgl/21 (303468) Tulip Tree (Common) (Liriodendron tulipifera) GRASS AREA/Fazeley Ho PLOT Planting specification - Other (See comments)	use 1 tree
Sgl/51 (303588) Judas Tree (Common) (Cercis siliquastrum) PLAY AREA/Staffordshire G PLOT Planting specification - Other (See comments)	ardens 1 tree



ARBORICULTURAL WORKS ORDER

Sheet: 8 of 113

Site Instruction

Tree/Item code	Species/Work required	Quantity
Ekin Road (EKINRO)	, Abbey	
SgI/7 (013424) PLOT Planti	Pride of India (Common) (Koelreuteria paniculata) grass opp 12 ing specification - Other (See comments)	1 tree
Fairfax Road (FAIRF	R), Romsey	
SgI/26 (361952) PLOT Planti	Lime (Small Leaved Cv.) (Tilia cordata 'Roelvo') ing specification - Other (See comments)	1 tree
Fallowfield (FALLO)	N), East Chesterton	
SgI/7 (043828) PLOT Planti	Walnut (Black) (Juglans nigra) o/s 99 ing specification - Other (See comments)	1 tree
Fishers Lane (FISHE	L), Cherry Hinton	
SgI/1 (144000) PLOT Planti	Birch (River) (Betula nigra) o/s 93/95 ing specification - Other (See comments)	1 tree
SgI/11 (144036) PLOT Planti	Birch (River) (Betula nigra) o/s 101/103 ing specification - Other (See comments)	1 tree
Gisborne Road (GISE	BOR), Coleridge	
SgI/6 (183820) PLOT Planti	Sorbus (Bastard Service Tree) (Sorbus x thuringiaca 'Fastigiata') os 30 ing specification - Other (See comments)	1 tree
Godwin Close (GOD)	WIC), Queen Ediths	
SgI/6 (323816) PLOT Planti	Magnolia (Galaxy) (Magnolia 'Galaxy') o/s 4 ing specification - Other (See comments)	1 tree



ARBORICULTURAL WORKS ORDER

Sheet: 9 of 113

Site Instruction

Tree/Item code	Species/Work required	Quantity
Golding Road (GOLDI	R) Coleridge	
Golding Road (GOLDI	k), Colei luge	
SgI/3 (189946) PLOT Plantir	Judas Tree (Common) (Cercis siliquastrum) ng specification - Other (See comments)	1 tree
SgI/23 (190040) PLOT Plantir	Thorn (Broad Leaved Cockspur) (Crataegus x prunifolia) See plan ng specification - Other (See comments)	1 tree
SgI/25 (190048) PLOT Plantir	Thorn (Broad Leaved Cockspur) (Crataegus x prunifolia) See plan ng specification - Other (See comments)	1 tree
SgI/45 (190150) PLOT Plantir	Thorn (Hawthorn) (Crataegus monogyna) See plan ng specification - Other (See comments)	1 tree
SgI/57 (190200) PLOT Plantir	Sorbus (Bastard Service Tree) (Sorbus x thuringiaca 'Fastigiata') o/s 6 ng specification - Other (See comments)	1 tree
Greystoke Court (GR	EYSC), Cherry Hinton	
SgI/22 (148000) PLOT Plantir	Euodia (Bee Tree) (Euodia hupehensis) ng specification - Other (See comments)	1 tree
Greystoke Road (GRE	EYSR), Cherry Hinton	
SgI/4 (145412) PLOT Plantir	Euodia (Bee Tree) (Euodia hupehensis) opp 92 ng specification - Other (See comments)	1 tree
Gunhild Close (GUNH	IIC), Queen Ediths	
SgI/5 (324616) PLOT Plantir	Alder (Spaeth) (Alnus spaethii) opp 2 ng specification - Other (See comments)	1 tree
Gunhild Way (GUNHI	W), Queen Ediths	
SgI/18 (325268) PLOT Plantir	Alder (Golden) (Alnus incana 'Aurea') o/s 50/52 ng specification - Other (See comments)	1 tree



SgI/15 (326456)

Cambridge CC

ARBORICULTURAL WORKS ORDER

Sheet: 10 of 113

Site Instruction

Item Ref: 01885

1 tree

Species/Work required Tree/Item code Quantity Hauxton Road (HAUXTR), Trumpington SqI/22 (384600) Dawn Redwood (Common) (Metasequoia glyptostroboides) PLOT Planting specification - Other (See comments) 1 tree Haviland Way (HAVILW), Kings Hedges Magnolia (Northern Japanese) (Magnolia kobus) s/o 18 SgI/3 (225032) PLOT Planting specification - Other (See comments) 1 tree SqI/4 (225004) Magnolia (Northern Japanese) (Magnolia kobus) s/o 18 PLOT Planting specification - Other (See comments) 1 tree Hawthorn Way (HAWTHW), West Chesterton SqI/7 (424220) Thorn (Broad Leaved Cockspur) (Crataegus x prunifolia) Green PLOT Planting specification - Other (See comments) 1 tree Helen Close (HELENC), Abbey SgI/19 (023868) Pride of India (Common) (Koelreuteria paniculata) grass area adj Velos Walk PLOT Planting specification - Other (See comments) 1 tree High Street, Cherry Hinton (HIGHSV), Cherry Hinton Judas Tree (Common) (Cercis siliquastrum) o/s 114 SgI/21 (146456) PLOT Planting specification - Other (See comments) 1 tree Hinton Avenue (HINTOA), Queen Ediths

Birch (Chinese Red Barked) (Betula albosinensis 'Fascination') o/s 35

PLOT Planting specification - Other (See comments)



ARBORICULTURAL WORKS ORDER

Sheet: 11 of 113

Site Instruction

Item Ref: 01885

1 tree

Species/Work required Tree/Item code Quantity Howard Road (HOWARR), Abbey SgI/29 (015072) Maple (Norway Cv.) (Acer platanoides 'Columnare') grass o/s 44 - 54 PLOT Planting specification - Other (See comments) 1 tree Birch (Erman's) (Betula ermanii) o/s 112 SgI/50 (015188) PLOT Planting specification - Other (See comments) 1 tree Hulatt Road (HULATR), Queen Ediths SqI/6 (327220) Medlar (Common) (Mespilus germanica) o/s 77 PLOT Planting specification - Other (See comments) 1 tree Huntingdon Road (HUNTIR), Castle SqI/49 (122596) Gleditsia (Honey Locust Cv.) (Gleditsia triacanthos 'Skyline') opp 108 PLOT Planting specification - Other (See comments) 1 tree Keates Road (KEATER), Cherry Hinton SgI/8 (146828) Birch (Chinese Red Barked) (Betula albosinensis 'Fascination') o/s 11/13 PLOT Planting specification - Other (See comments) 1 tree Kelsey Crescent (KELSED), Cherry Hinton SgI/9 (147270) Prunus (Flowering Cherry) (Prunus 'Pandora') s/o 37 Kelsey Crsct PLOT Planting specification - Other (See comments) 1 tree Keynes Road (KEYNER), Abbey SqI/44 (016368) Birch (River) (Betula nigra) Outside 2

PLOT Planting specification - Other (See comments)



ARBORICULTURAL WORKS ORDER

Sheet: 12 of 113

Site Instruction

Tree/Item code Species/Work required	Quantity
Kings Hedges Road (KINGSH), Kings Hedges	
Sgl/144 (232004) Maple (Freeman Cv.) (Acer x freemanii 'Autumn Blaze') o/s 109/111 PLOT Planting specification - Other (See comments)	1 tree
Kirkby Close (KIRKBC), West Chesterton	
SgI/3 (420628) MedIar (Common) (Mespilus germanica) opp 2 PLOT Planting specification - Other (See comments)	1 tree
Leete Road (LEETER), Cherry Hinton	
SgI/2 (147804) Alder (Golden) (Alnus incana 'Aurea') o/s 50/52 PLOT Planting specification - Other (See comments)	1 tree
Sgl/19 (147852) Alder (Golden) (Alnus incana 'Aurea') grass 26/28 PLOT Planting specification - Other (See comments)	1 tree
Sgl/20 (147856) Alder (Golden) (Alnus incana 'Aurea') o/s 22/24 PLOT Planting specification - Other (See comments)	1 tree
Sgl/41 (147948) Alder (Golden) (Alnus incana 'Aurea') o/s 65 PLOT Planting specification - Other (See comments)	1 tree
Lichfield Road (LICHFS), Coleridge	
SgI/83 (184944) Davidia (Handkerchief Tree) (Davidia involucrata) o/s 223/229 PLOT Planting specification - Other (See comments)	1 tree
Maltsters Way (MALTSX), East Chesterton	
Sgl/13 (047644) Pear (Callery Cv.) (Pyrus calleryana 'Chanticleer') r/o 3 Chapel St PLOT Planting specification - Other (See comments)	1 tree



ARBORICULTURAL WORKS ORDER

Sheet: 13 of 113

Site Instruction

Tree/Item code Species/Work required	Quantity
Metcalfe Road (METCAR), West Chesterton	
Sgl/8 (426628) Birch (Chinese Red Barked) (Betula albosinensis 'Fascination') o/s 42/44 PLOT Planting specification - Other (See comments)	1 tree
SgI/19 (426672) Birch (Chinese Red Barked) (Betula albosinensis 'Fascination') opp 4/6 PLOT Planting specification - Other (See comments)	1 tree
Sgl/25 (426696) Birch (Chinese Red Barked) (Betula albosinensis 'Fascination') opp 2/4 PLOT Planting specification - Other (See comments)	1 tree
Mill End Road (MILLEO), Cherry Hinton	
Sgl/9 (148836) Sorbus (Whitebeam Cv.) (Sorbus aria 'Majestica') o/s 33 PLOT Planting specification - Other (See comments)	1 tree
Sgl/22 (148884) Cornus (Cornelian Cherry) (Cornus mas) verge opp. 108 PLOT Planting specification - Other (See comments)	1 tree
Moyne Close (MOYNEC), Kings Hedges	
SgI/3 (016412) Southern Beech (Rauli) (Nothofagus procera) PLOT Planting specification - Other (See comments)	1 tree
New Street (NEWSTR), Abbey	
Sgl/8 (017620) Lime (Small Leaved Cv.) (Tilia cordata 'Roelvo') o/s flats PLOT Planting specification - Other (See comments)	1 tree
Newmarket Road (NEWMAR), Abbey	
Sgl/21 (017080) Lime (Silver Cv.) (Tilia tomentosa 'Brabant') o/s 558/560 PLOT Planting specification - Other (See comments)	1 tree
Sgl/22 (017084) Lime (Silver Cv.) (Tilia tomentosa 'Brabant') o/s 562/564 PLOT Planting specification - Other (See comments)	1 tree
Sgl/32 (017124) Lime (Silver Cv.) (Tilia tomentosa 'Brabant') o/s 618 PLOT Planting specification - Other (See comments)	1 tree



ARBORICULTURAL WORKS ORDER

Sheet: 14 of 113

Site Instruction

Item Ref: 01885

1 tree

Tree/Item code Species/Work required Quantity

Northampton Street (NORTHU), Castle

Sgl/1 (123800) Dawn Redwood (Common) (Metasequoia glyptostroboides) adj Kettles Yard

PLOT Planting specification - Other (See comments)

Sql/3 (123808) Judas Tree (Common) (Cercis siliquastrum) adj Kettles Yard

PLOT Planting specification - Other (See comments) 1 tree

Sgl/4 (123812) Judas Tree (Common) (Cercis siliquastrum) adj Kettles Yard

PLOT Planting specification - Other (See comments) 1 tree

Nuffield Road (NUFFIR), East Chesterton

Sgl/3 (048608) Maple (Caucasian) (Acer cappadocicum) opp school

PLOT Planting specification - Other (See comments) 1 tree

Sgl/4 (048612) Maple (Caucasian) (Acer cappadocicum) opp school

PLOT Planting specification - Other (See comments) 1 tree

Nuns Way (NUNSWA), Kings Hedges

Sgl/30 (231436) Euonymus (Spindle Cv.) (Euonymus europaeus 'Red Cascade') coutyard adj

204-236

PLOT Planting specification - Other (See comments) 1 tree

Oak Tree Avenue (OAKTRE), East Chesterton

Sgl/8 (048828) Maple (Norway Cv.) (Acer platanoides 'Columnare') o/s 21

PLOT Planting specification - Other (See comments) 1 tree

Paget Road (PAGETR), Trumpington

Sgl/2 (386804) Sorbus (Wild Service Tree) (Sorbus torminalis) o/s 9/11

PLOT Planting specification - Other (See comments) 1 tree



ARBORICULTURAL WORKS ORDER

Sheet: 15 of 113

Site Instruction

Item Ref: 01885

Tree/Item code Species/Work required Quantity

Peverel Close (PEVERC), Abbey

Sgl/5 (004216) Walnut (Black) (Juglans nigra)

PLOT Planting specification - Other (See comments)

1 tree

Sgl/48 (004368) Prunus (Cambridge Gage) (Prunus domestica ins.. 'Cambridge Gage') inside

playground

PLOT Planting specification - Other (See comments)

1 tree

Peverel Road (PEVERR), Abbey

Sgl/24 (018284) Lime (Small Leaved Cv.) (Tilia cordata 'Roelvo') o/s 111

PLOT Planting specification - Other (See comments)

1 tree

SgI/28 (018300) Apple (Crab Cv.) (Malus 'Evereste') grass o/s 95

PLOT Planting specification - Other (See comments)

1 tree

SgI/96 (018560) Sorbus (Bastard Service Tree) (Sorbus x thuringiaca 'Fastigiata') os 113

PLOT Planting specification - Other (See comments)

1 tree

Sql/101 (018580) Euonymus (Spindle Cv.) (Euonymus europaeus 'Red Cascade') grass s/o 87

Barnwell Rd

PLOT Planting specification - Other (See comments)

1 tree

Queens Road (QUEENR), Newnham

SgI/16 (283260) Lime (Caucasian) (Tilia x euchlora)

PLOT Planting specification - Other (See comments)

1 tree

Rawlyn Close (RAWLYC), Abbey

Sgl/1 (019000) Gleditsia (Honey Locust Cv.) (Gleditsia triacanthos 'Skyline') opp 16

PLOT Planting specification - Other (See comments)

1 tree

Sql/14 (019052) Birch (Kashmir) (Betula utilis var. jacquemontii) o/s 16

PLOT Planting specification - Other (See comments)

1 tree



SgI/32 (329316)

Cambridge CC

ARBORICULTURAL WORKS ORDER

Sheet: 16 of 113

Site Instruction

Item Ref: 01885

1 tree

Tree/Item code Species/Work required Quantity Rayleigh Close (RAYLEC), Trumpington Sql/9 (387800) Dawn Redwood (Common) (Metasequoia glyptostroboides) o/s 2 PLOT Planting specification - Other (See comments) 1 tree Scotland Road (SCOTLR), East Chesterton SqI/1 (049600) Plane (Oriental Cv.) (Platanus orientalis 'Minaret') Verge opp Langdon Ho. PLOT Planting specification - Other (See comments) 1 tree Shepherds Close (SHEPHC), Cherry Hinton SgI/14 (151252) Birch (Chinese Red Barked) (Betula albosinensis 'Fascination') o/s 1 PLOT Planting specification - Other (See comments) 1 tree Shirley Grove (SHIRLG), East Chesterton Maple (Freeman Cv.) (Acer x freemanii 'Armstrong') adj 168 SgI/8 (051228) PLOT Planting specification - Other (See comments) 1 tree Sidney Farm Road (SIDNEF), Cherry Hinton Lime (Silver Cv.) (Tilia tomentosa 'Brabant') s/o 1 Daws CI SgI/1 (151400) PLOT Planting specification - Other (See comments) 1 tree Silverwood Close (SILVEC), Abbey SqI/32 (020996) Apple (Three Lobed Crab) (Malus trilobata) OS 59 PLOT Planting specification - Other (See comments) 1 tree Spalding Way (SPALDW), Queen Ediths Alder (Golden) (Alnus incana 'Aurea') s/o 161 Queen Edith's Way PLOT Planting specification - Other (See comments) 1 tree

Alder (Golden) (Alnus incana 'Aurea') o/s 55

PLOT Planting specification - Other (See comments)



ARBORICULTURAL WORKS ORDER

Sheet: 17 of 113

Site Instruction

Item Ref: 01885

Tree/Item code Species/Work required	Quantity
St Thomas's Road (STTHOM), Coleridge Sgl/10 (187636) Pine (Black) (Pinus nigra ssp. nigra) r/o Birdwood garages PLOT Planting specification - Other (See comments)	1 tree
Teversham Drift (TEVERE), Cherry Hinton	
Sgl/61 (152256) Magnolia (Northern Japanese) (Magnolia kobus) grass o/s 136 PLOT Planting specification - Other (See comments)	1 tree
Sgl/88 (152372) Thorn (Hybrid Cockspur) (Crataegus x lavallei) grass o/s 36 PLOT Planting specification - Other (See comments)	1 tree
Sgl/214 (152844) Lime (Silver Cv.) (Tilia tomentosa 'Brabant') PLOT Planting specification - Other (See comments)	1 tree
Thorleye Road (THORLR), Abbey	
SgI/15 (021856) Crape Myrtle (Pink) (Lagerstroemia indica 'Rosea') o/s 23 PLOT Planting specification - Other (See comments)	1 tree
Tilyard Way (TILYAW), Queen Ediths	
Sgl/18 (329668) Hazel (Turkish) (Corylus colurna) o/s 12 PLOT Planting specification - Other (See comments)	1 tree
Turpyn Court (TURPYC), Kings Hedges	
SgI/23 (240044) Euonymus (Spindle Cv.) (Euonymus europaeus 'Red Cascade') see plan PLOT Planting specification - Other (See comments)	1 tree
Wadloes Road (WADLOR), Abbey	
Sgl/33 (022412) Prunus (Japanese Cherry Cv.) (Prunus serrulata 'Sunset Boulevard') o/s 59 PLOT Planting specification - Other (See comments)	5 1 tree



SgI/21 (125888)

Cambridge CC

ARBORICULTURAL WORKS ORDER

Sheet: 18 of 113

Site Instruction

Item Ref: 01885

1 tree

Tree/Item code Sp	pecies/Work required	Quantity
Walpole Road (WALPOR)), Cherry Hinton	
	Morus nigra) s/o13-17 Heatherfield pecification - Other (See comments)	1 tree
•	Apple (Crab Cv.) (Malus toringo 'Brouwers Beauty') car park o/s 169 pecification - Other (See comments)	1 tree
_	Apple (Three Lobed Crab) (Malus trilobata) r/o 10-12 St Bede's Crescen pecification - Other (See comments)	t 1 tree
Warwick Road (WARWIR), Castle	
• • •	op Hornbeam (European) (Ostrya carpinifolia) o/s 24 pecification - Other (See comments)	1 tree
Whitehill Road (WHITER), Abbey	
	Pride of India (Common) (Koelreuteria paniculata) opp 126 pecification - Other (See comments)	1 tree
Windsor Road (WINDSR)	, Castle	
_	orbus (Whitebeam Cv.) (Sorbus aria 'Majestica') o/s 2 pecification - Other (See comments)	1 tree
	aple (Trident) (Acer buergerianum) o/s 9-11 pecification - Other (See comments)	1 tree
Woodlark Road (WOODL	R), Castle	

1 (125888) Amelanchier (Serviceberry Cv.) (Amelanchier laevis 'Robin Hill') o/s 61/63 PLOT Planting specification - Other (See comments)



Cambridge CC ARBORICULTURAL WORKS ORDER

Sheet: 19 of 113

Site Instruction

Tree/Item code	Species/Work required		Quantity
Vulfstan Way (WIII E	FSW), Queen Ediths		
vulistali way (wolf	SW), Queen Eurns		
SgI/14 (330228) PLOT Plantin	Lime (Silver Cv.) (Tilia tomentosa 'Brabant') s/o 354 Chang specification - Other (See comments)	erry Hinto	on Road 1 tree
Vycliffe Road (WYCL	LIR), Romsey		
SgI/9 (366228) PLOT Plantin	Maple (Caucasian) (Acer cappadocicum) o/s 13 ng specification - Other (See comments)		1 tree
SgI/30 (366316) PLOT Plantin	Sea Buckthorn (Willow Leaved) (Hippophae salicifolia 'St ng specification - Other (See comments)	treetwise'	') o/s 27-30 1 tree
Contractor:			
			Issued by:
			Matthew Magrath



Sheet: 20 of 113



This map is reproduced from Ordnance Survey material with the permission of Her Majesty's Stationery Office (c) Crown copyright.
Unauthorised reproduction infringes Crown copyright and may lead to prosecution or civil proceedings." Cambridge City Council (Licence No. 100019730) 2006.



Sheet: 21 of 113

Item Ref: 01885

Ancaster Way (ANCASW), Coleridge 5 6 15 16 St Thomas's Hall 81

This map is reproduced from Ordnance Survey material with the permission of Her Majesty's Stationery Office (c) Crown copyright.
Unauthorised reproduction infringes Crown copyright and may lead to prosecution or civil proceedings." Cambridge City Council (Licence No. 100019730) 2006.



Sheet: 22 of 113



This map is reproduced from Ordnance Survey material with the permission of Her Majesty's Stationery Office (c) Crown copyright.
Unauthorised reproduction infringes Crown copyright and may lead to prosecution or civil proceedings." Cambridge City Council (Licence No. 100019730) 2006.



Sheet: 23 of 113



This map is reproduced from Ordnance Survey material with the permission of Her Majesty's Stationery Office (c) Crown copyright.
Unauthorised reproduction infringes Crown copyright and may lead to prosecution or civil proceedings." Cambridge City Council (Licence No. 100019730) 2006.



Sheet: 24 of 113



This map is reproduced from Ordnance Survey material with the permission of Her Majesty's Stationery Office (c) Crown copyright.
Unauthorised reproduction infringes Crown copyright and may lead to prosecution or civil proceedings." Cambridge City Council (Licence No. 100019730) 2006.



Sheet: 25 of 113



This map is reproduced from Ordnance Survey material with the permission of Her Majesty's Stationery Office (c) Crown copyright.
Unauthorised reproduction infringes Crown copyright and may lead to prosecution or civil proceedings." Cambridge City Council (Licence No. 100019730) 2006.



Sheet: 26 of 113

Item Ref: 01885

Augustus Close (AUGUSC), Kings Hedges El Sub Sta H18H

This map is reproduced from Ordnance Survey material with the permission of Her Majesty's Stationery Office (c) Crown copyright.
Unauthorised reproduction infringes Crown copyright and may lead to prosecution or civil proceedings." Cambridge City Council (Licence No. 100019730) 2006.



Sheet: 27 of 113



This map is reproduced from Ordnance Survey material with the permission of Her Majesty's Stationery Office (c) Crown copyright.
Unauthorised reproduction infringes Crown copyright and may lead to prosecution or civil proceedings." Cambridge City Council (Licence No. 100019730) 2006.



Sheet: 28 of 113



This map is reproduced from Ordnance Survey material with the permission of Her Majesty's Stationery Office (c) Crown copyright.
Unauthorised reproduction infringes Crown copyright and may lead to prosecution or civil proceedings." Cambridge City Council (Licence No. 100019730) 2006.



Sheet: 29 of 113



This map is reproduced from Ordnance Survey material with the permission of Her Majesty's Stationery Office (c) Crown copyright.
Unauthorised reproduction infringes Crown copyright and may lead to prosecution or civil proceedings." Cambridge City Council (Licence No. 100019730) 2006.



Sheet: 30 of 113



This map is reproduced from Ordnance Survey material with the permission of Her Majesty's Stationery Office (c) Crown copyright.
Unauthorised reproduction infringes Crown copyright and may lead to prosecution or civil proceedings." Cambridge City Council (Licence No. 100019730) 2006.



Sheet: 31 of 113



This map is reproduced from Ordnance Survey material with the permission of Her Majesty's Stationery Office (c) Crown copyright.
Unauthorised reproduction infringes Crown copyright and may lead to prosecution or civil proceedings." Cambridge City Council (Licence No. 100019730) 2006.



Sheet: 32 of 113



This map is reproduced from Ordnance Survey material with the permission of Her Majesty's Stationery Office (c) Crown copyright.

Unauthorised reproduction infringes Crown copyright and may lead to prosecution or civil proceedings." Cambridge City Council (Licence No. 100019730) 2006.



Sheet: 33 of 113

Item Ref: 01885

Brimley Road (BRIMLR), Arbury [(15)] 28

This map is reproduced from Ordnance Survey material with the permission of Her Majesty's Stationery Office (c) Crown copyright.
Unauthorised reproduction infringes Crown copyright and may lead to prosecution or civil proceedings." Cambridge City Council (Licence No. 100019730) 2006.



Sheet: 34 of 113

Item Ref: 01885

Britten Place (BRITTP), Coleridge 91 55 Zetland Walk 1 27 SI 14 16 15 17 [[14]] BRITTEN PLACE 15 11 12 17 18

This map is reproduced from Ordnance Survey material with the permission of Her Majesty's Stationery Office (c) Crown copyright.
Unauthorised reproduction infringes Crown copyright and may lead to prosecution or civil proceedings." Cambridge City Council (Licence No. 100019730) 2006.



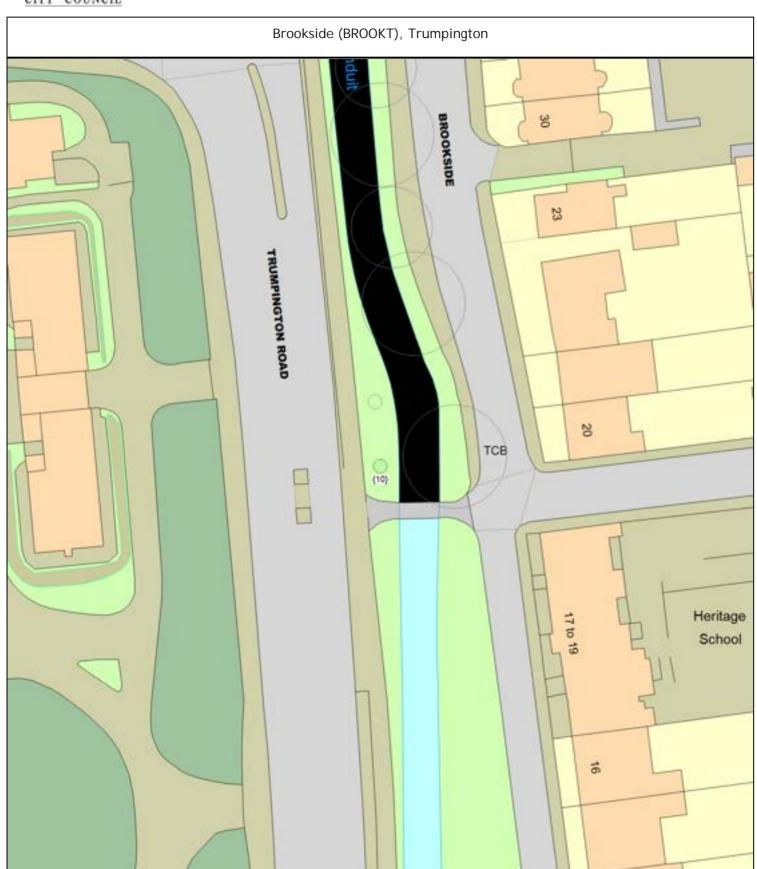
Sheet: 35 of 113



This map is reproduced from Ordnance Survey material with the permission of Her Majesty's Stationery Office (c) Crown copyright.
Unauthorised reproduction infringes Crown copyright and may lead to prosecution or civil proceedings." Cambridge City Council (Licence No. 100019730) 2006.



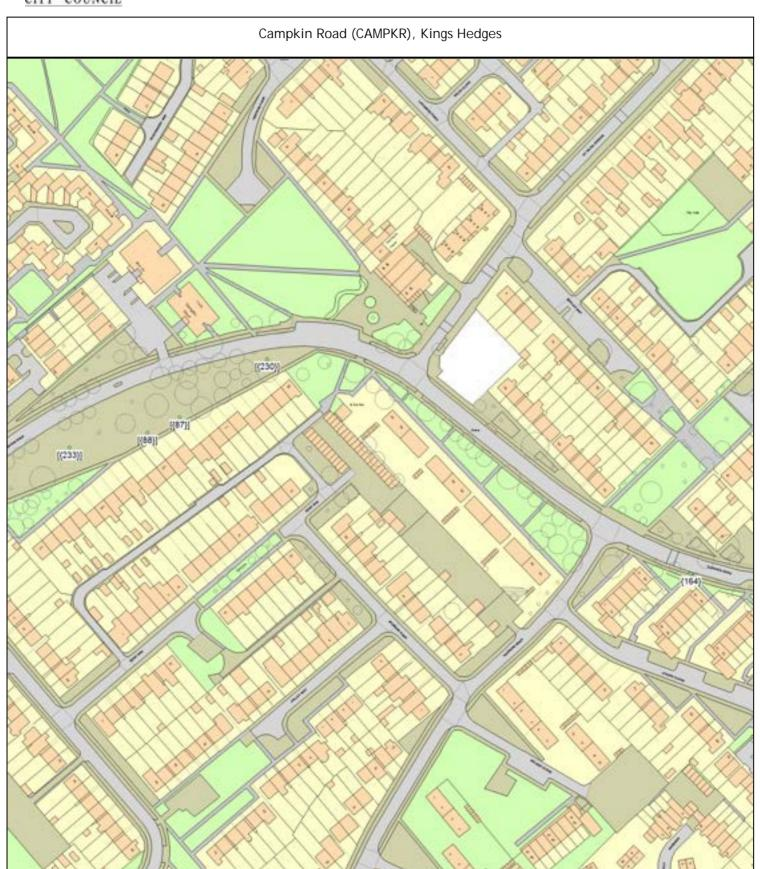
Sheet: 36 of 113



This map is reproduced from Ordnance Survey material with the permission of Her Majesty's Stationery Office (c) Crown copyright.
Unauthorised reproduction infringes Crown copyright and may lead to prosecution or civil proceedings." Cambridge City Council (Licence No. 100019730) 2006.



Sheet: 37 of 113



This map is reproduced from Ordnance Survey material with the permission of Her Majesty's Stationery Office (c) Crown copyright.
Unauthorised reproduction infringes Crown copyright and may lead to prosecution or civil proceedings." Cambridge City Council (Licence No. 100019730) 2006.



Sheet: 38 of 113



This map is reproduced from Ordnance Survey material with the permission of Her Majesty's Stationery Office (c) Crown copyright.
Unauthorised reproduction infringes Crown copyright and may lead to prosecution or civil proceedings." Cambridge City Council (Licence No. 100019730) 2006.



Sheet: 39 of 113



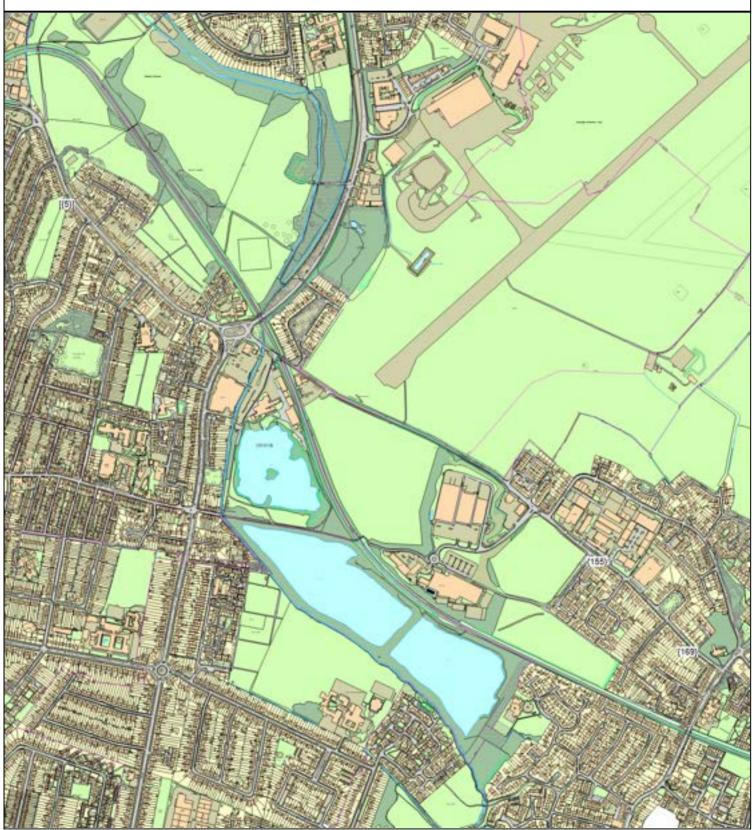
This map is reproduced from Ordnance Survey material with the permission of Her Majesty's Stationery Office (c) Crown copyright.
Unauthorised reproduction infringes Crown copyright and may lead to prosecution or civil proceedings." Cambridge City Council (Licence No. 100019730) 2006.



Sheet: 40 of 113

Item Ref: 01885

Coldhams Lane (COLDHM), Cherry Hinton



This map is reproduced from Ordnance Survey material with the permission of Her Majesty's Stationery Office (c) Crown copyright.
Unauthorised reproduction infringes Crown copyright and may lead to prosecution or civil proceedings." Cambridge City Council (Licence No. 100019730) 2006.



Sheet: 41 of 113



This map is reproduced from Ordnance Survey material with the permission of Her Majesty's Stationery Office (c) Crown copyright.
Unauthorised reproduction infringes Crown copyright and may lead to prosecution or civil proceedings." Cambridge City Council (Licence No. 100019730) 2006.



Sheet: 42 of 113



This map is reproduced from Ordnance Survey material with the permission of Her Majesty's Stationery Office (c) Crown copyright.
Unauthorised reproduction infringes Crown copyright and may lead to prosecution or civil proceedings." Cambridge City Council (Licence No. 100019730) 2006.



Sheet: 43 of 113



This map is reproduced from Ordnance Survey material with the permission of Her Majesty's Stationery Office (c) Crown copyright.
Unauthorised reproduction infringes Crown copyright and may lead to prosecution or civil proceedings." Cambridge City Council (Licence No. 100019730) 2006.



Sheet: 44 of 113



This map is reproduced from Ordnance Survey material with the permission of Her Majesty's Stationery Office (c) Crown copyright.
Unauthorised reproduction infringes Crown copyright and may lead to prosecution or civil proceedings." Cambridge City Council (Licence No. 100019730) 2006.



Sheet: 45 of 113



This map is reproduced from Ordnance Survey material with the permission of Her Majesty's Stationery Office (c) Crown copyright.
Unauthorised reproduction infringes Crown copyright and may lead to prosecution or civil proceedings." Cambridge City Council (Licence No. 100019730) 2006.



Sheet: 46 of 113

Item Ref: 01885



This map is reproduced from Ordnance Survey material with the permission of Her Majesty's Stationery Office (c) Crown copyright.
Unauthorised reproduction infringes Crown copyright and may lead to prosecution or civil proceedings." Cambridge City Council (Licence No. 100019730) 2006.



Sheet: 47 of 113

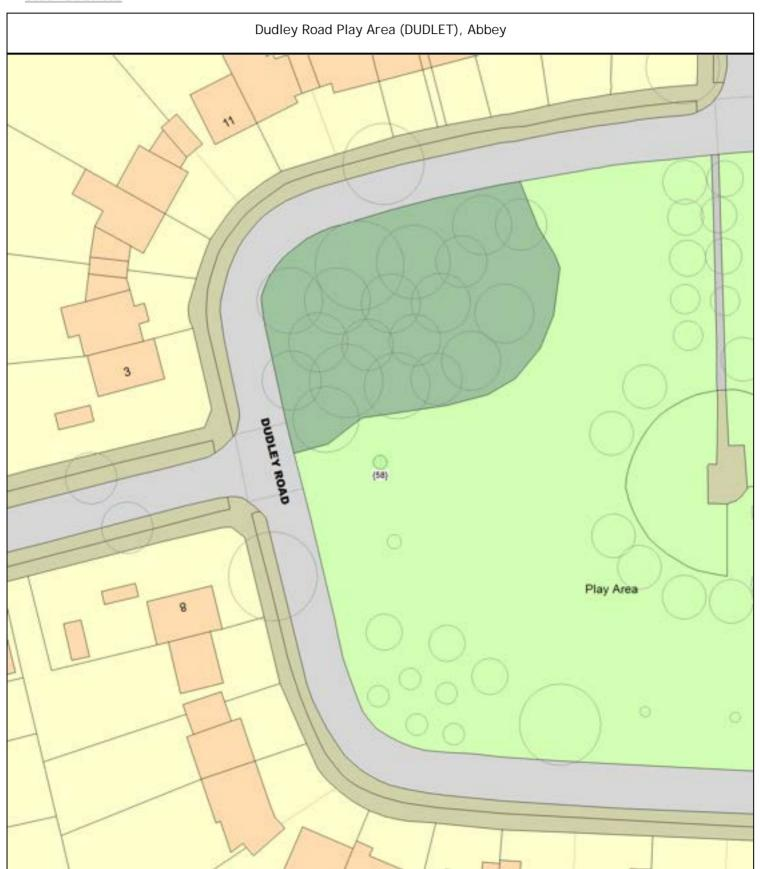
Item Ref: 01885



This map is reproduced from Ordnance Survey material with the permission of Her Majesty's Stationery Office (c) Crown copyright.
Unauthorised reproduction infringes Crown copyright and may lead to prosecution or civil proceedings." Cambridge City Council (Licence No. 100019730) 2006.



Sheet: 48 of 113



This map is reproduced from Ordnance Survey material with the permission of Her Majesty's Stationery Office (c) Crown copyright.
Unauthorised reproduction infringes Crown copyright and may lead to prosecution or civil proceedings." Cambridge City Council (Licence No. 100019730) 2006.



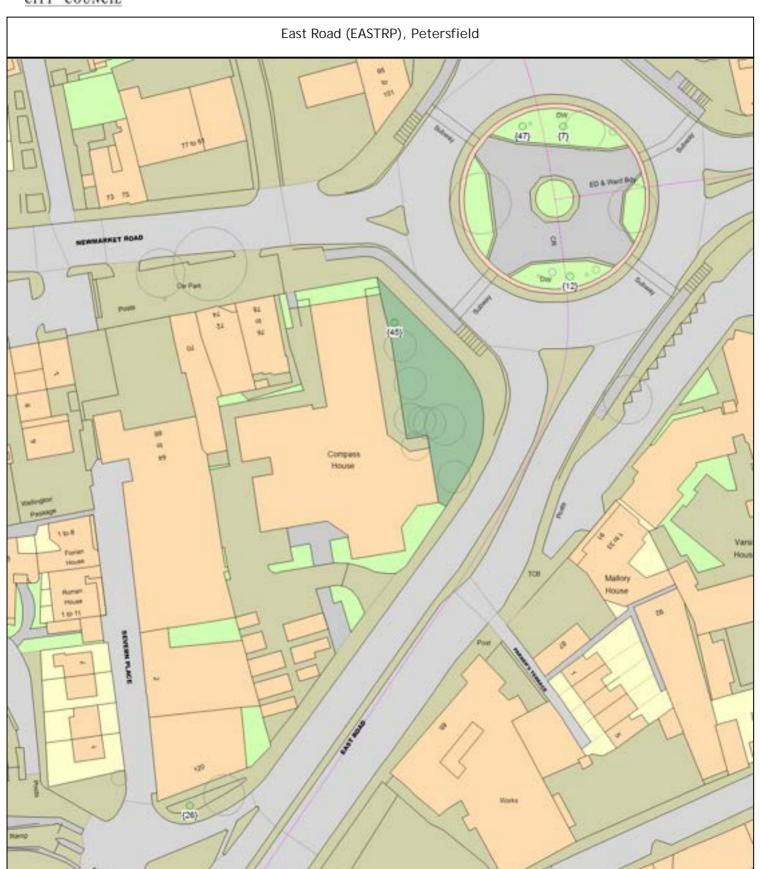
Sheet: 49 of 113



This map is reproduced from Ordnance Survey material with the permission of Her Majesty's Stationery Office (c) Crown copyright.
Unauthorised reproduction infringes Crown copyright and may lead to prosecution or civil proceedings." Cambridge City Council (Licence No. 100019730) 2006.



Sheet: 50 of 113



This map is reproduced from Ordnance Survey material with the permission of Her Majesty's Stationery Office (c) Crown copyright.
Unauthorised reproduction infringes Crown copyright and may lead to prosecution or civil proceedings." Cambridge City Council (Licence No. 100019730) 2006.



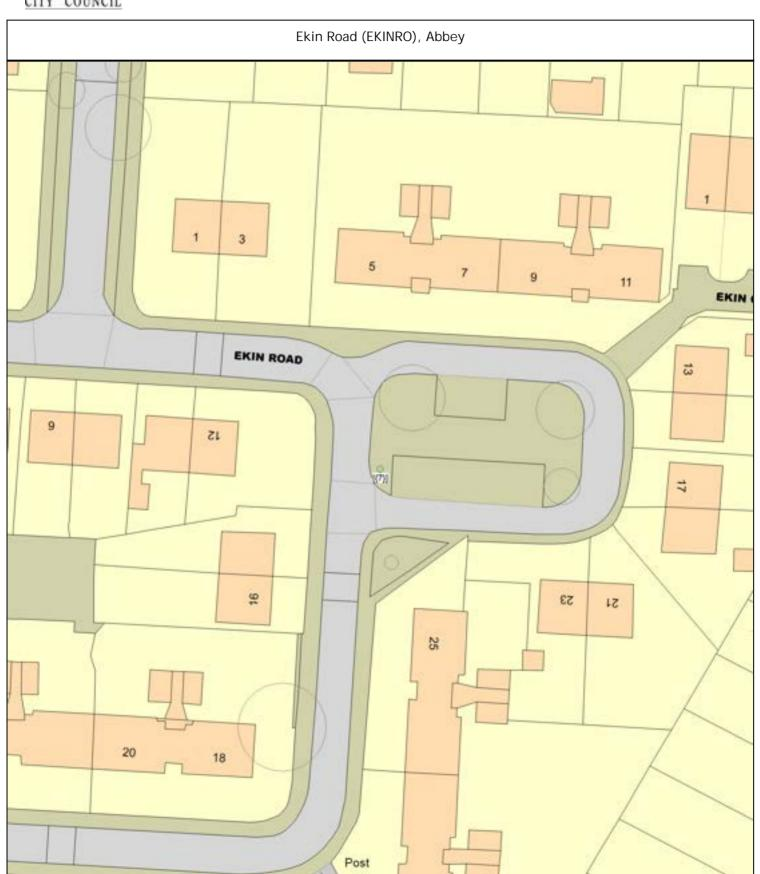
Sheet: 51 of 113



This map is reproduced from Ordnance Survey material with the permission of Her Majesty's Stationery Office (c) Crown copyright.
Unauthorised reproduction infringes Crown copyright and may lead to prosecution or civil proceedings." Cambridge City Council (Licence No. 100019730) 2006.



Sheet: 52 of 113

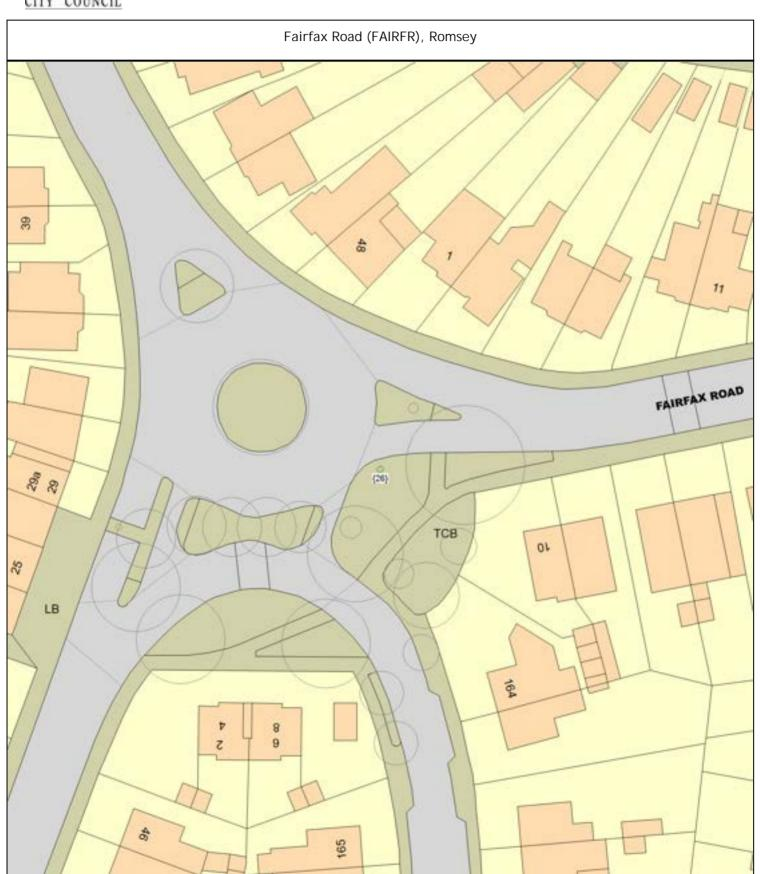


This map is reproduced from Ordnance Survey material with the permission of Her Majesty's Stationery Office (c) Crown copyright.

Unauthorised reproduction infringes Crown copyright and may lead to prosecution or civil proceedings." Cambridge City Council (Licence No. 100019730) 2006.



Sheet: 53 of 113



This map is reproduced from Ordnance Survey material with the permission of Her Majesty's Stationery Office (c) Crown copyright.
Unauthorised reproduction infringes Crown copyright and may lead to prosecution or civil proceedings." Cambridge City Council (Licence No. 100019730) 2006.



Sheet: 54 of 113



This map is reproduced from Ordnance Survey material with the permission of Her Majesty's Stationery Office (c) Crown copyright.
Unauthorised reproduction infringes Crown copyright and may lead to prosecution or civil proceedings." Cambridge City Council (Licence No. 100019730) 2006.



Sheet: 55 of 113

Item Ref: 01885

Fishers Lane (FISHEL), Cherry Hinton 95 FISHER'S LANE [(11)]-104 36

This map is reproduced from Ordnance Survey material with the permission of Her Majesty's Stationery Office (c) Crown copyright.
Unauthorised reproduction infringes Crown copyright and may lead to prosecution or civil proceedings." Cambridge City Council (Licence No. 100019730) 2006.



Sheet: 56 of 113



This map is reproduced from Ordnance Survey material with the permission of Her Majesty's Stationery Office (c) Crown copyright.
Unauthorised reproduction infringes Crown copyright and may lead to prosecution or civil proceedings." Cambridge City Council (Licence No. 100019730) 2006.



Sheet: 57 of 113



This map is reproduced from Ordnance Survey material with the permission of Her Majesty's Stationery Office (c) Crown copyright.
Unauthorised reproduction infringes Crown copyright and may lead to prosecution or civil proceedings." Cambridge City Council (Licence No. 100019730) 2006.



Sheet: 58 of 113



This map is reproduced from Ordnance Survey material with the permission of Her Majesty's Stationery Office (c) Crown copyright.
Unauthorised reproduction infringes Crown copyright and may lead to prosecution or civil proceedings." Cambridge City Council (Licence No. 100019730) 2006.



Sheet: 59 of 113

Item Ref: 01885

Greystoke Court (GREYSC), Cherry Hinton



This map is reproduced from Ordnance Survey material with the permission of Her Majesty's Stationery Office (c) Crown copyright.

Unauthorised reproduction infringes Crown copyright and may lead to prosecution or civil proceedings." Cambridge City Council (Licence No. 100019730) 2006.



Sheet: 60 of 113

Item Ref: 01885

Greystoke Road (GREYSR), Cherry Hinton GLENACRE CLOSE Sub Sta 16

This map is reproduced from Ordnance Survey material with the permission of Her Majesty's Stationery Office (c) Crown copyright.
Unauthorised reproduction infringes Crown copyright and may lead to prosecution or civil proceedings." Cambridge City Council (Licence No. 100019730) 2006.



Sheet: 61 of 113



This map is reproduced from Ordnance Survey material with the permission of Her Majesty's Stationery Office (c) Crown copyright.
Unauthorised reproduction infringes Crown copyright and may lead to prosecution or civil proceedings." Cambridge City Council (Licence No. 100019730) 2006.



Sheet: 62 of 113

Item Ref: 01885

Gunhild Way (GUNHIW), Queen Ediths 39 43 (18) 56

This map is reproduced from Ordnance Survey material with the permission of Her Majesty's Stationery Office (c) Crown copyright.
Unauthorised reproduction infringes Crown copyright and may lead to prosecution or civil proceedings." Cambridge City Council (Licence No. 100019730) 2006.



Sheet: 63 of 113



This map is reproduced from Ordnance Survey material with the permission of Her Majesty's Stationery Office (c) Crown copyright.
Unauthorised reproduction infringes Crown copyright and may lead to prosecution or civil proceedings." Cambridge City Council (Licence No. 100019730) 2006.



Sheet: 64 of 113

Item Ref: 01885



This map is reproduced from Ordnance Survey material with the permission of Her Majesty's Stationery Office (c) Crown copyright.
Unauthorised reproduction infringes Crown copyright and may lead to prosecution or civil proceedings." Cambridge City Council (Licence No. 100019730) 2006.



Sheet: 65 of 113



This map is reproduced from Ordnance Survey material with the permission of Her Majesty's Stationery Office (c) Crown copyright.
Unauthorised reproduction infringes Crown copyright and may lead to prosecution or civil proceedings." Cambridge City Council (Licence No. 100019730) 2006.



Sheet: 66 of 113



This map is reproduced from Ordnance Survey material with the permission of Her Majesty's Stationery Office (c) Crown copyright.
Unauthorised reproduction infringes Crown copyright and may lead to prosecution or civil proceedings." Cambridge City Council (Licence No. 100019730) 2006.



Sheet: 67 of 113



This map is reproduced from Ordnance Survey material with the permission of Her Majesty's Stationery Office (c) Crown copyright.
Unauthorised reproduction infringes Crown copyright and may lead to prosecution or civil proceedings." Cambridge City Council (Licence No. 100019730) 2006.



Sheet: 68 of 113



This map is reproduced from Ordnance Survey material with the permission of Her Majesty's Stationery Office (c) Crown copyright.
Unauthorised reproduction infringes Crown copyright and may lead to prosecution or civil proceedings." Cambridge City Council (Licence No. 100019730) 2006.



Sheet: 69 of 113



This map is reproduced from Ordnance Survey material with the permission of Her Majesty's Stationery Office (c) Crown copyright.
Unauthorised reproduction infringes Crown copyright and may lead to prosecution or civil proceedings." Cambridge City Council (Licence No. 100019730) 2006.



Sheet: 70 of 113

Item Ref: 01885

Hulatt Road (HULATR), Queen Ediths (6)

This map is reproduced from Ordnance Survey material with the permission of Her Majesty's Stationery Office (c) Crown copyright.
Unauthorised reproduction infringes Crown copyright and may lead to prosecution or civil proceedings." Cambridge City Council (Licence No. 100019730) 2006.



Sheet: 71 of 113



This map is reproduced from Ordnance Survey material with the permission of Her Majesty's Stationery Office (c) Crown copyright.
Unauthorised reproduction infringes Crown copyright and may lead to prosecution or civil proceedings." Cambridge City Council (Licence No. 100019730) 2006.



Sheet: 72 of 113

Item Ref: 01885

Keates Road (KEATER), Cherry Hinton [{8}] ΕI Sub Sta 9 13

This map is reproduced from Ordnance Survey material with the permission of Her Majesty's Stationery Office (c) Crown copyright.
Unauthorised reproduction infringes Crown copyright and may lead to prosecution or civil proceedings." Cambridge City Council (Licence No. 100019730) 2006.



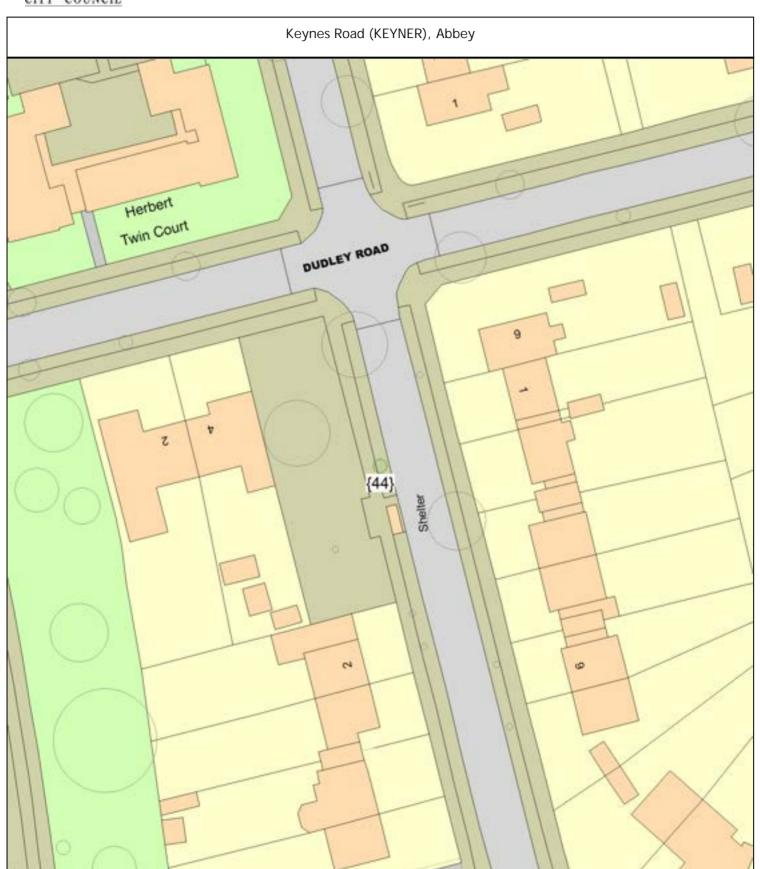
Sheet: 73 of 113



This map is reproduced from Ordnance Survey material with the permission of Her Majesty's Stationery Office (c) Crown copyright.
Unauthorised reproduction infringes Crown copyright and may lead to prosecution or civil proceedings." Cambridge City Council (Licence No. 100019730) 2006.



Sheet: 74 of 113



This map is reproduced from Ordnance Survey material with the permission of Her Majesty's Stationery Office (c) Crown copyright.
Unauthorised reproduction infringes Crown copyright and may lead to prosecution or civil proceedings." Cambridge City Council (Licence No. 100019730) 2006.



Sheet: 75 of 113



This map is reproduced from Ordnance Survey material with the permission of Her Majesty's Stationery Office (c) Crown copyright.
Unauthorised reproduction infringes Crown copyright and may lead to prosecution or civil proceedings." Cambridge City Council (Licence No. 100019730) 2006.



Sheet: 76 of 113

Item Ref: 01885



This map is reproduced from Ordnance Survey material with the permission of Her Majesty's Stationery Office (c) Crown copyright.

Unauthorised reproduction infringes Crown copyright and may lead to prosecution or civil proceedings." Cambridge City Council (Licence No. 100019730) 2006.



Sheet: 77 of 113

Item Ref: 01885

Leete Road (LEETER), Cherry Hinton {41} [{2}] [{19}] 2 [{20}]

This map is reproduced from Ordnance Survey material with the permission of Her Majesty's Stationery Office (c) Crown copyright.
Unauthorised reproduction infringes Crown copyright and may lead to prosecution or civil proceedings." Cambridge City Council (Licence No. 100019730) 2006.



Sheet: 78 of 113



This map is reproduced from Ordnance Survey material with the permission of Her Majesty's Stationery Office (c) Crown copyright.
Unauthorised reproduction infringes Crown copyright and may lead to prosecution or civil proceedings." Cambridge City Council (Licence No. 100019730) 2006.



Sheet: 79 of 113

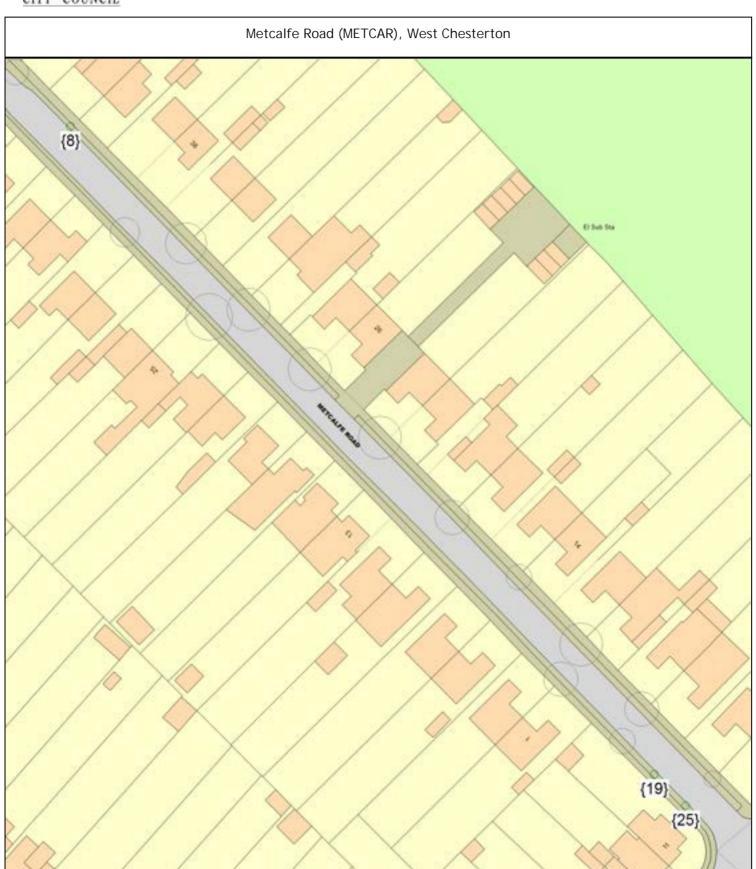


This map is reproduced from Ordnance Survey material with the permission of Her Majesty's Stationery Office (c) Crown copyright.
Unauthorised reproduction infringes Crown copyright and may lead to prosecution or civil proceedings." Cambridge City Council (Licence No. 100019730) 2006.



Sheet: 80 of 113

Item Ref: 01885



This map is reproduced from Ordnance Survey material with the permission of Her Majesty's Stationery Office (c) Crown copyright.
Unauthorised reproduction infringes Crown copyright and may lead to prosecution or civil proceedings." Cambridge City Council (Licence No. 100019730) 2006.



Sheet: 81 of 113

Item Ref: 01885

Mill End Road (MILLEO), Cherry Hinton [{22}]

This map is reproduced from Ordnance Survey material with the permission of Her Majesty's Stationery Office (c) Crown copyright.
Unauthorised reproduction infringes Crown copyright and may lead to prosecution or civil proceedings." Cambridge City Council (Licence No. 100019730) 2006.



Sheet: 82 of 113



This map is reproduced from Ordnance Survey material with the permission of Her Majesty's Stationery Office (c) Crown copyright.
Unauthorised reproduction infringes Crown copyright and may lead to prosecution or civil proceedings." Cambridge City Council (Licence No. 100019730) 2006.



Sheet: 83 of 113



This map is reproduced from Ordnance Survey material with the permission of Her Majesty's Stationery Office (c) Crown copyright.
Unauthorised reproduction infringes Crown copyright and may lead to prosecution or civil proceedings." Cambridge City Council (Licence No. 100019730) 2006.



Sheet: 84 of 113

Item Ref: 01885

Newmarket Road (NEWMAR), Abbey

This map is reproduced from Ordnance Survey material with the permission of Her Majesty's Stationery Office (c) Crown copyright.
Unauthorised reproduction infringes Crown copyright and may lead to prosecution or civil proceedings." Cambridge City Council (Licence No. 100019730) 2006.



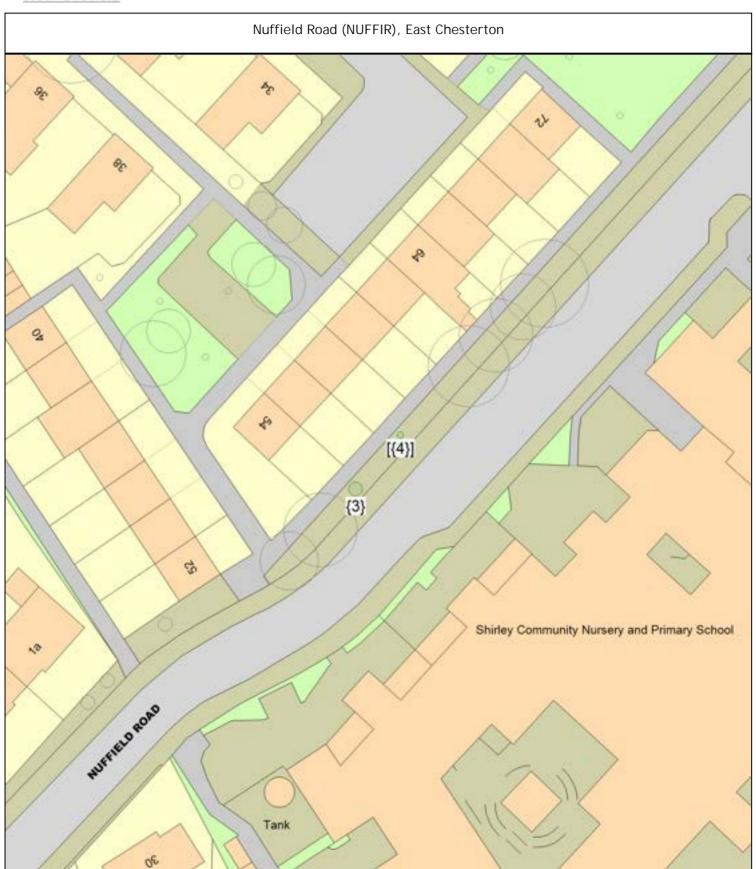
Sheet: 85 of 113



This map is reproduced from Ordnance Survey material with the permission of Her Majesty's Stationery Office (c) Crown copyright.
Unauthorised reproduction infringes Crown copyright and may lead to prosecution or civil proceedings." Cambridge City Council (Licence No. 100019730) 2006.



Sheet: 86 of 113



This map is reproduced from Ordnance Survey material with the permission of Her Majesty's Stationery Office (c) Crown copyright.
Unauthorised reproduction infringes Crown copyright and may lead to prosecution or civil proceedings." Cambridge City Council (Licence No. 100019730) 2006.



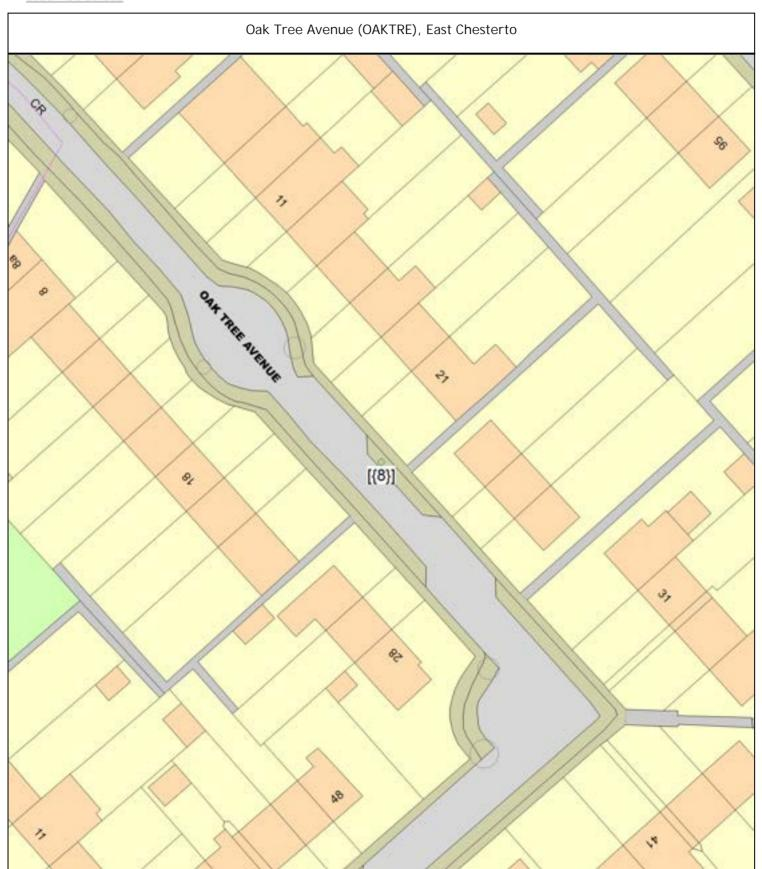
Sheet: 87 of 113



This map is reproduced from Ordnance Survey material with the permission of Her Majesty's Stationery Office (c) Crown copyright.
Unauthorised reproduction infringes Crown copyright and may lead to prosecution or civil proceedings." Cambridge City Council (Licence No. 100019730) 2006.



Sheet: 88 of 113



This map is reproduced from Ordnance Survey material with the permission of Her Majesty's Stationery Office (c) Crown copyright.
Unauthorised reproduction infringes Crown copyright and may lead to prosecution or civil proceedings." Cambridge City Council (Licence No. 100019730) 2006.



Sheet: 89 of 113



This map is reproduced from Ordnance Survey material with the permission of Her Majesty's Stationery Office (c) Crown copyright.
Unauthorised reproduction infringes Crown copyright and may lead to prosecution or civil proceedings." Cambridge City Council (Licence No. 100019730) 2006.



Sheet: 90 of 113



This map is reproduced from Ordnance Survey material with the permission of Her Majesty's Stationery Office (c) Crown copyright.
Unauthorised reproduction infringes Crown copyright and may lead to prosecution or civil proceedings." Cambridge City Council (Licence No. 100019730) 2006.



Sheet: 91 of 113

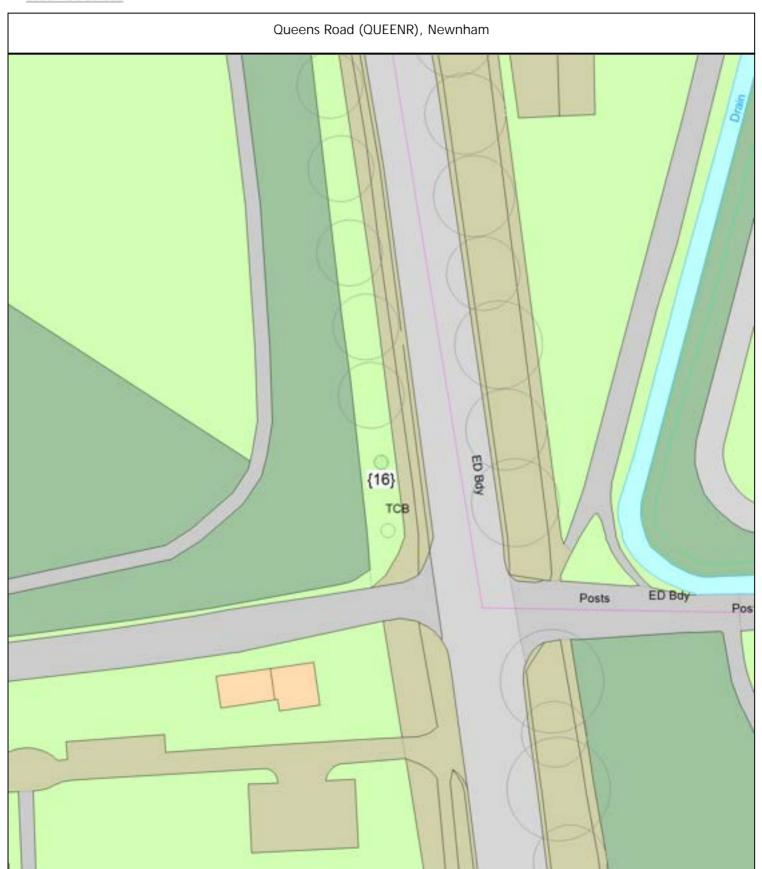
Item Ref: 01885

Peverel Road (PEVERR), Abbey {24} (96) {28} {101}

This map is reproduced from Ordnance Survey material with the permission of Her Majesty's Stationery Office (c) Crown copyright.
Unauthorised reproduction infringes Crown copyright and may lead to prosecution or civil proceedings." Cambridge City Council (Licence No. 100019730) 2006.



Sheet: 92 of 113



This map is reproduced from Ordnance Survey material with the permission of Her Majesty's Stationery Office (c) Crown copyright.
Unauthorised reproduction infringes Crown copyright and may lead to prosecution or civil proceedings." Cambridge City Council (Licence No. 100019730) 2006.



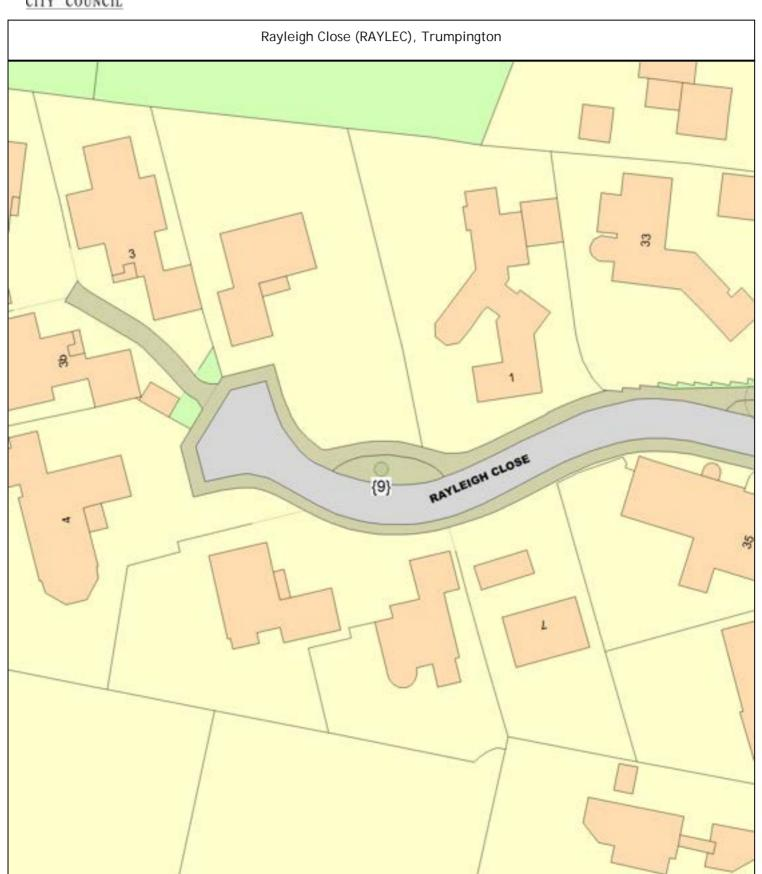
Sheet: 93 of 113



This map is reproduced from Ordnance Survey material with the permission of Her Majesty's Stationery Office (c) Crown copyright.
Unauthorised reproduction infringes Crown copyright and may lead to prosecution or civil proceedings." Cambridge City Council (Licence No. 100019730) 2006.



Sheet: 94 of 113



This map is reproduced from Ordnance Survey material with the permission of Her Majesty's Stationery Office (c) Crown copyright.
Unauthorised reproduction infringes Crown copyright and may lead to prosecution or civil proceedings." Cambridge City Council (Licence No. 100019730) 2006.



Sheet: 95 of 113



This map is reproduced from Ordnance Survey material with the permission of Her Majesty's Stationery Office (c) Crown copyright.
Unauthorised reproduction infringes Crown copyright and may lead to prosecution or civil proceedings." Cambridge City Council (Licence No. 100019730) 2006.



Sheet: 96 of 113

Item Ref: 01885

Shepherds Close (SHEPHC), Cherry Hinton 12 103 {14} SHER'S LANE 105 109 107 128 126

This map is reproduced from Ordnance Survey material with the permission of Her Majesty's Stationery Office (c) Crown copyright.
Unauthorised reproduction infringes Crown copyright and may lead to prosecution or civil proceedings." Cambridge City Council (Licence No. 100019730) 2006.



Sheet: 97 of 113

Item Ref: 01885



This map is reproduced from Ordnance Survey material with the permission of Her Majesty's Stationery Office (c) Crown copyright.
Unauthorised reproduction infringes Crown copyright and may lead to prosecution or civil proceedings." Cambridge City Council (Licence No. 100019730) 2006.



Sheet: 98 of 113



This map is reproduced from Ordnance Survey material with the permission of Her Majesty's Stationery Office (c) Crown copyright.
Unauthorised reproduction infringes Crown copyright and may lead to prosecution or civil proceedings." Cambridge City Council (Licence No. 100019730) 2006.



Sheet: 99 of 113



This map is reproduced from Ordnance Survey material with the permission of Her Majesty's Stationery Office (c) Crown copyright.
Unauthorised reproduction infringes Crown copyright and may lead to prosecution or civil proceedings." Cambridge City Council (Licence No. 100019730) 2006.



Sheet: 100 of 113

Item Ref: 01885

Spalding Way (SPALDW), Queen Ediths

This map is reproduced from Ordnance Survey material with the permission of Her Majesty's Stationery Office (c) Crown copyright.
Unauthorised reproduction infringes Crown copyright and may lead to prosecution or civil proceedings." Cambridge City Council (Licence No. 100019730) 2006.



Sheet: 101 of 113



This map is reproduced from Ordnance Survey material with the permission of Her Majesty's Stationery Office (c) Crown copyright.
Unauthorised reproduction infringes Crown copyright and may lead to prosecution or civil proceedings." Cambridge City Council (Licence No. 100019730) 2006.



Sheet: 102 of 113

Item Ref: 01885

Teversham Drift (TEVERE), Cherry Hinton [{61}] [{214}] TEVERSHAM {88}

This map is reproduced from Ordnance Survey material with the permission of Her Majesty's Stationery Office (c) Crown copyright.
Unauthorised reproduction infringes Crown copyright and may lead to prosecution or civil proceedings." Cambridge City Council (Licence No. 100019730) 2006.



Sheet: 103 of 113



This map is reproduced from Ordnance Survey material with the permission of Her Majesty's Stationery Office (c) Crown copyright.
Unauthorised reproduction infringes Crown copyright and may lead to prosecution or civil proceedings." Cambridge City Council (Licence No. 100019730) 2006.



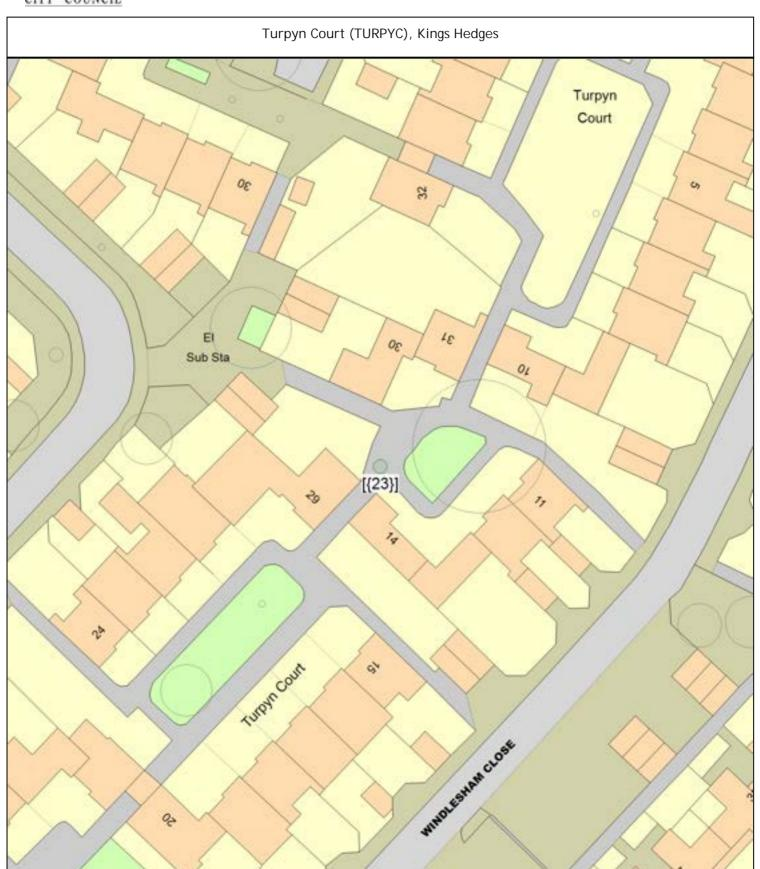
Sheet: 104 of 113



This map is reproduced from Ordnance Survey material with the permission of Her Majesty's Stationery Office (c) Crown copyright.
Unauthorised reproduction infringes Crown copyright and may lead to prosecution or civil proceedings." Cambridge City Council (Licence No. 100019730) 2006.



Sheet: 105 of 113



This map is reproduced from Ordnance Survey material with the permission of Her Majesty's Stationery Office (c) Crown copyright.
Unauthorised reproduction infringes Crown copyright and may lead to prosecution or civil proceedings." Cambridge City Council (Licence No. 100019730) 2006.



Sheet: 106 of 113



This map is reproduced from Ordnance Survey material with the permission of Her Majesty's Stationery Office (c) Crown copyright.
Unauthorised reproduction infringes Crown copyright and may lead to prosecution or civil proceedings." Cambridge City Council (Licence No. 100019730) 2006.



Sheet: 107 of 113

Item Ref: 01885

Walpole Road (WALPOR), Cherry Hinton {75} [{93}]

This map is reproduced from Ordnance Survey material with the permission of Her Majesty's Stationery Office (c) Crown copyright.
Unauthorised reproduction infringes Crown copyright and may lead to prosecution or civil proceedings." Cambridge City Council (Licence No. 100019730) 2006.



Sheet: 108 of 113



This map is reproduced from Ordnance Survey material with the permission of Her Majesty's Stationery Office (c) Crown copyright.
Unauthorised reproduction infringes Crown copyright and may lead to prosecution or civil proceedings." Cambridge City Council (Licence No. 100019730) 2006.



Sheet: 109 of 113



This map is reproduced from Ordnance Survey material with the permission of Her Majesty's Stationery Office (c) Crown copyright.
Unauthorised reproduction infringes Crown copyright and may lead to prosecution or civil proceedings." Cambridge City Council (Licence No. 100019730) 2006.



Sheet: 110 of 113



This map is reproduced from Ordnance Survey material with the permission of Her Majesty's Stationery Office (c) Crown copyright.
Unauthorised reproduction infringes Crown copyright and may lead to prosecution or civil proceedings." Cambridge City Council (Licence No. 100019730) 2006.



Sheet: 111 of 113



This map is reproduced from Ordnance Survey material with the permission of Her Majesty's Stationery Office (c) Crown copyright.
Unauthorised reproduction infringes Crown copyright and may lead to prosecution or civil proceedings." Cambridge City Council (Licence No. 100019730) 2006.



Sheet: 112 of 113

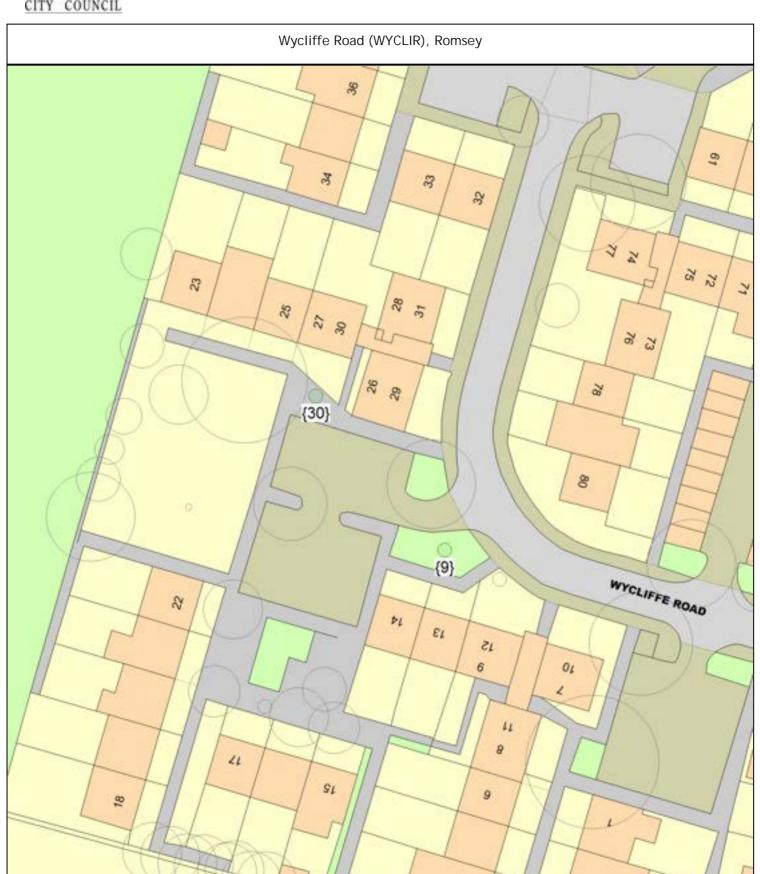
Item Ref: 01885

Wulfstan Way (WULFSW), Queen Ediths Shelter 924 Surgery 996 {14} CW Det CW Def 6 Lyndale Chesterfield SE House West View 30 Cherry Vale

This map is reproduced from Ordnance Survey material with the permission of Her Majesty's Stationery Office (c) Crown copyright.
Unauthorised reproduction infringes Crown copyright and may lead to prosecution or civil proceedings." Cambridge City Council (Licence No. 100019730) 2006.



Sheet: 113 of 113



This map is reproduced from Ordnance Survey material with the permission of Her Majesty's Stationery Office (c) Crown copyright.
Unauthorised reproduction infringes Crown copyright and may lead to prosecution or civil proceedings." Cambridge City Council (Licence No. 100019730) 2006.