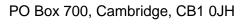


PLANNED TREE MAINTENANCE

Tree Works Notif	ication		Created	d By:		
Public Scrutiny			Date:			
Tree Works refer	ence nur	nber and sched	ule title			
Wards included v	within nla	anned works:				
	within pic					
Abbey		East Chestertor	า 📗		en Ediths	
Arbury		Kings Hedges		Rom		
Castle		Market			pington	
Cherry Hinton		Newnham		West	Chesterton	
Coleridge		Petersfield				
Within following Highways	Council	service areas: Housing	<u> </u>	Parks	S	
Size of schedule	- based		ees inclu			
Small		Medium		Large		
(< 10 trees)		(11 - 50 trees)			O trees)	
Brief description	of the w	orks				



www.cambridge.gov.uk • Switchboard: 01223 457000



Tree Works Notification

For tree works submitted under a 'Tree Works Notification' I refer you to Policy GM3 of the Cambridge City Council Citywide Tree Strategy 2016-2026 Part 2:

"All planned tree works will be published on the Council website and through site notices for the community to access at least 20 working days before implementation. The council sees this as an important tool for communicating to the local community about tree work planned for their area and the reasons why the works are necessary." https://www.cambridge.gov.uk/tree-strategy

The notification period will run for 20 days from the date of publication of the schedule.

The majority of the works contained within these schedules consists of minor pruning to address health and safety issues, or more significant works to remove trees that are obviously dead, dying or diseased, or replacement planting for trees that have been removed.

A brief outline of the planned works can be found in the table shown above however; full details of the planned works can be found within the attached schedules and maps.

Please note: where trees are due to be felled, these are marked on site with green tape.

Public Scrutiny

For tree works submitted for 'Public Scrutiny' A brief outline of the planned works which we wish to be publicly scrutinised can be found within the attached schedules and maps which will be available for ten working days following the date of publication.

The planned works could involve either removing healthy trees over 75mm in diameter as measured at 1.5m above ground level and/or any tree work or batch of works that will have a significant impact on the landscape character of an area as assessed by an arboricultural officer. This will include crown reductions of over 30% in branch length on trees that have not previously been reduced.

The table above provides details of the works which are open for public scrutiny, please note that some tree works schedules may contain other works in other service areas than those open to this level of scrutiny. The following details only relate to the significant works considered for scrutiny. Please note: where trees are

due to be felled, these are clearly marked on site with green tape.

I refer you to Policy GM5 of the Cambridge City Council <u>Citywide Tree Strategy</u> 2016-2026 Part 2:

"When considering tree works on City Council land, the Council will invite resident and stakeholder comment regarding the following kinds of work:

- a) Any tree work which will have a significant impact on the character of an area.
- b) Felling healthy trees of over 75mm diameter"

If you wish to make a comment about any of the works proposed, please submit them via this link: <u>Comment on a tree work schedule</u>. All unresolved objections to tree work subject to public scrutiny will be determined by the relevant Executive Councillor.



ARBORICULTURAL WORKS ORDER

Sheet: 1 of 109 Works Order

Item Ref: 01884

Location:

TMP Kings Hedges

Order no/ref:

Contract/Client Ref:

Item created: 16 June 2022

Priority of works: Start on/after: Complete by:

Site type:

Tree/Item code	Species/Work required	Rate	Quantity	Cost
Abbots Close (ABBC	DTC), Kings Hedges			
SgI/2.1 (220008) COC C/OI	Sorbus (Rowan) (Sorbus aucuparia) Abbots close on gre Remove major deadwood in the top of the crown.	een opposite n	o.6 1 tree	0.00
Abercorn Place (AB	ERCP), Kings Hedges			
SgI/10 (234636) RDW Rem	Gleditsia (Honey Locust) (Gleditsia triacanthos) o/s 7 - deadwood		1 tree	0.00
Albemarle Way (AL	BEMW), Kings Hedges			
	Prunus (Wild Cherry) (Prunus avium) o/s 31-36 over footpath to 2.4m to clear building by 3m		1 tree 1 tree	0.00 0.00
Alex Wood Road (A	LEXWO), Arbury			
SgI/43 (080780) RDW Rem	Prunus (Purple-leaf Plum) (Prunus cerasifera 'Nigra') opp - deadwood	79	1 tree	0.00
SgI/47 (080796) RDW Rem	Prunus (Purple-leaf Plum) (Prunus cerasifera 'Nigra') opp - deadwood	73	1 tree	0.00
Apthorpe Way (APT	THOW), Kings Hedges			
SgI/1 (234800) RDW Rem	Maple (Norway) (Acer platanoides) s/o 79 K. H. Rd - deadwood		1 tree	0.00



ARBORICULTURAL WORKS ORDER

Sheet: 2 of 109 Works Order

Tree/Item code Species/Work required	Rate	Quantity	Cost
Sgl/5 (234816) Maple (Norway) (Acer platanoides) o/s 1			
RHG Remove - lodging branch		1 tree	0.00
RDW Rem - deadwood		1 tree	0.00
Sgl/26 (234896) Maple (Norway) (Acer platanoides) o/s 23			
RLB Rem - lower branch over front garden of 23.		1 tree	0.00
CRC C/R - to clear height by 6m on house side.		1 tree	0.00
SgI/27 (234900) Maple (Norway) (Acer platanoides) o/s 25			
RLB Rem - lower branch over front garden of 25.		1 tree	0.00
SgI/28 (234904) Maple (Norway) (Acer platanoides) o/s 27			
CL5 Crown lift to 5m in area between houses 25 and 27.		1 tree	
Aragon Close (ARAGOC), Kings Hedges			
Sgl/9 (235240) Maple (Norway) (Acer platanoides) car park			
RDW Rem - deadwood		1 tree	0.00
Sgl/13 (235252) Maple (Norway) (Acer platanoides) adj turning head			
CRB C/R - to clear building by 4-5 m. remove branches into main stem if needed.		1 tree	0.00
SgI/33 (235336) Prunus (Unspecified) (Prunus species) o/s 1			
CRB C/R - to clear building by 2m		1 tree	0.00
Arbury Court (ARBURC), Kings Hedges			
Sgl/2 (234204) Maple (Norway) (Acer platanoides) o/s 171			
CRB C/R - to clear building by 3m		1 tree	0.00
RDW Rem - deadwood		1 tree	0.00
Sgl/3 (234208) Maple (Caucasian) (Acer cappadocicum) o/s 171			
CRB C/R - to clear building by 3-4m		1 tree	0.00
Sgl/5 (234216) Maple (Field) (Acer campestre) s/o 171			
CRB C/R - to clear building by 3-4m		1 tree	0.00
Sgl/12 (234244) Maple (Caucasian) (Acer cappadocicum) o/s The Snowcat			
CRB C/R - to clear building by 2-3m. to clear window and CCTV.		1 tree	0.00



RBR Rem - tree by root

Cambridge CC

ARBORICULTURAL WORKS ORDER

Sheet: 3 of 109

Works Order

01884

0.00

1 tree

Tree/Item code Species/Work required	Rate	Quantity	Cost
Arbury Road (ARBURS), Kings Hedges			
Sgl/35 (238000) Maple (Norway) (Acer platanoides) Arbury Road bank RSK REM - stake		1 tree	0.00
Sgl/47 (242064) Maple (Freeman Cv.) (Acer x freemanii 'Autumn Blaze') RSK REM - stake		1 tree	0.00
Ashcroft Court (ASHCRC), Kings Hedges			
SgI/3 (235808) Prunus (Unspecified) (Prunus species) o/s 2			
CRG C/R - gardenside by 2m.		1 tree	0.00
CRL C/R - to clear lamp by 0.5-1m		1 tree	0.00
SgI/6 (235820) Maple (Norway) (Acer platanoides) r/o 4-8 RDW Rem - deadwood		1 tree	0.00
SgI/7 (235824) Maple (Norway) (Acer platanoides) r/o 4-8 RDW Rem - deadwood		1 tree	0.00
Sgl/8 (235828) Maple (Norway) (Acer platanoides) r/o 4-8 RBR Rem - tree by root		1 tree	0.00
Atkins Close (ATKINC), Kings Hedges			
SgI/3 (241408) Prunus (Unspecified) (Prunus species) r/o 7 RFR Rem - tree for replant		1 tree	0.00
Sgl/20 (241476) Maple (Norway) (Acer platanoides) o/s 22 RDW Rem - deadwood		1 tree	0.00
Sgl/24 (241492) Prunus (Japanese Cherry Cv.) (Prunus serrulata 'Kanzan') r/o 5 RDW Rem - deadwood	53	1 tree	0.00
Sgl/28 (241508) Prunus (Wild Cherry) (Prunus avium) r/o 77 RBR Rem - tree by root		1 tree	0.00
SgI/29 (241512) Prunus (Unspecified) (Prunus species) r/o 85			



ARBORICULTURAL WORKS ORDER

Works Order

Sheet: 4 of 109

Tree/Item code Species/Work required	Rate	Quantity	Cost
Sgl/30 (241516) Apple (Flowering Crab) (Malus x purpurea) r/o 85 CRB C/R - to clear building by 2-3m.		1 tree	0.00
Sgl/31 (241524) Ash (Raywood / Claret) (Fraxinus angustifolia 'Raywood') play RDW Rem - deadwood	area	1 tree	0.00
Sgl/34 (241536) Prunus (Unspecified) (Prunus species) play area RBR Rem - tree by root		1 tree	0.00
SgI/227.1 (242204) Prunus (Plum) (Prunus domestica) Atkins Close in fence n CRHG C/R - height by 3-4m CRB C/R - to clear building by 3m	ext to no	o. 61 1 tree 1 tree	0.00
Augustus Close (AUGUSC), Kings Hedges			
SgI/21 (236052) Gleditsia (Honey Locust) (Gleditsia triacanthos) o/s 16 CRB C/R - to clear building by 2-3m. CRL C/R - to clear lamp by 0.5-1m		1 tree 1 tree	0.00 0.00
Bayford Place (BAYFOP), Kings Hedges			
Sgl/1 (220800) Sorbus (Rowan Cv.) (Sorbus aucuparia Cv.) opp 43 RDW Rem - deadwood		1 tree	0.00
Sgl/2 (220804) Ailanthus (Tree of Heaven) (Ailanthus altissima) island o/s 15 RDW Rem - deadwood		1 tree	0.00
Beales Way (BEALEW), Kings Hedges			
Sgl/2 (221004) Maple (Norway) (Acer platanoides) o/s 16 RDW Rem - deadwood		1 tree	0.00
Buchan Street (BUCHAS), Kings Hedges			
SgI/28 (221316) Pine (Bhutan) (Pinus wallichiana) r/o shops RBR Rem - tree by root		1 tree	0.00



ARBORICULTURAL WORKS ORDER

Sheet: 5 of 109 Works Order

Tree/Item code Species/Work required	Rate	Quantity	Cost
Caithness Court (CAITHC), Kings Hedges			
SgI/20.1 (236212) Unidentified (**Unidentified**) caith	noss court in raised brick plant	or	
RFR Rem - tree for replant	ness court in raised brick plant	1 tree	0.00
Caledon Way (CALEDW), Kings Hedges			
SgI/4 (221612) Ash (Common) (Fraxinus excelsior) s/o 3 CL5 Crown lift to 5m	7	1 tree	
Callander Close (CALLAC), Kings Hedges			
SgI/2 (221804) Sorbus (Rowan) (Sorbus aucuparia) o/s C RDW Rem - deadwood	Centre	1 tree	0.00
SgI/4 (221812) Birch (Silver) (Betula pendula) o/s 43 RDW Rem - deadwood		1 tree	0.00
Cameron Road (CAMERR), Kings Hedges			
SgI/6 (222028) Maple (Norway) (Acer platanoides) s/o 1 RDW Rem - deadwood	4	1 tree	0.00
Campkin Road (CAMPKR), Kings Hedges			
SgI/1 (222400) Maple (Norway) (Acer platanoides) opp 2 RDW Rem - deadwood	293	1 tree	0.00
Sgl/2 (222404) Maple (Norway) (Acer platanoides) opp 2	291		
CRT C/R - by 6-7m. due to basal decay. RDW Rem - deadwood		1 tree 1 tree	0.00 0.00
Sal/12 (222412) Monto (Marway) (Asar platapoides) see	nlan		
Sgl/13 (222412) Maple (Norway) (Acer platanoides) see RHG Remove - lodging branch	pian	1 tree	0.00
RDW Rem - deadwood remove larger pieces.		1 tree	0.00
Sgl/30 (222452) Maple (Norway) (Acer platanoides) o/s	170/172		
RDW Rem - deadwood		1 tree	0.00



ARBORICULTURAL WORKS ORDER

Sheet: 6 of 109 Works Order

Tree/Item code Species/Work required Rate	e Quantity	Cost
Sgl/32 (223116) Ash (Common) (Fraxinus excelsior) s/o 149 CRB C/R - to clear building by clear to 3m. removing branches into main stem where necessary.	1 tree	0.00
SgI/53 (222516) Maple (Norway) (Acer platanoides) adj lamp post no.25 RHG Remove - lodging branch RDW Rem - deadwood	1 tree 1 tree	0.00
SgI/70 (222972) Maple (Norway) (Acer platanoides) o/s 103 RHG Remove - lodging branch facing NW.	1 tree	0.00
SgI/78 (222984) Maple (Norway) (Acer platanoides) o/s 109 RBR Rem - tree by root	1 tree	0.00
SgI/91 (223052) Maple (Norway) (Acer platanoides) o/s 133 RDW Rem - deadwood	1 tree	0.00
SgI/101 (223020) Maple (Norway) (Acer platanoides) o/s 147 RDW Rem - deadwood	1 tree	0.00
Sgl/104 (223040) Maple (Norway) (Acer platanoides) o/s 139/141 RBR Rem - tree by root	1 tree	0.00
SgI/128 (222884) Maple (Norway) (Acer platanoides) o/s 89 RDW Rem - deadwood	1 tree	0.00
SgI/135 (222848) Maple (Norway) (Acer platanoides) o/s 71 RDW Rem - deadwood	1 tree	0.00
SgI/144 (222656) Ailanthus (Tree of Heaven) (Ailanthus altissima) o/s 68 CRB C/R - to clear building by lift to 5m. prune back main stem if necessary.	1 tree	0.00
RDW Rem - deadwood	1 tree	0.00
Sgl/150 (222636) Prunus (Wild Cherry) (Prunus avium) o/s shops RBR Rem - tree by root	1 tree	0.00
Sgl/161 (222820) Prunus (Purple-leaf Plum) (Prunus cerasifera 'Nigra') adj Atkins Clo CRB C/R - to clear building by 3m. encroaching on balcony.	ose 1 tree	0.00
Sgl/164 (223236) Pear (Callery Cv.) (Pyrus calleryana 'Chanticleer') s/o Atkins Close RFR Rem - tree for replant	flats 1 tree	0.00



ARBORICULTURAL WORKS ORDER

Sheet: 7 of 109

Works Order

Tree/Item code Species/Work required Rate	Quantity	Cost
SgI/166 (222672) Sorbus (Rowan) (Sorbus aucuparia) o/s 50 RDW Rem - deadwood	1 tree	0.00
Sgl/170 (222680) Maple (Norway) (Acer platanoides) o/s 46 CL4 Crown lift to 4m prune off phone wire going to house no.44 CRB C/R - to clear building by prune back from over roof by 3m.	1 tree 1 tree	0.00
Sgl/173 (222808) Prunus (Purple-leaf Plum) (Prunus cerasifera 'Nigra') adj Atkins Close CRT C/R - by 3-4m. RDW Rem - deadwood	1 tree 1 tree	0.00 0.00
SgI/212 (222720) Prunus (Wild Cherry) (Prunus avium) s/o 57 K.H. Rd RHG Remove - lodging branch RDW Rem - deadwood	1 tree 1 tree	0.00 0.00
Caravere Close (CARAVC), Kings Hedges		
SgI/2 (223404) Ailanthus (Tree of Heaven) (Ailanthus altissima) island RDW Rem - deadwood	1 tree	0.00
Consul Court (CONSUC), Kings Hedges		
SgI/2 (236608) Apple (Pillar Crab) (Malus tschonoskii) Adj Entrance CRB C/R - to clear building by 3-4m.	1 tree	0.00
SgI/5 (236620) Apple (Pillar Crab) (Malus tschonoskii) o/s 8 CRB C/R - to clear building by 2-3m	1 tree	0.00
Craister Court (CRAISC), Kings Hedges		
Sgl/6 (236820) Birch (Paper) (Betula papyrifera) o/s 6 RSK REM - stake	1 tree	0.00
Sgl/30 (236916) Maple (Norway) (Acer platanoides) Northfield Ave CRL C/R - to clear lamp by 0.5-1m RDW Rem - deadwood	1 tree 1 tree	0.00 0.00
Sgl/39 (236956) False Acacia (Common) (Robinia pseudoacacia) o/s 15 RSK REM - stake	1 tree	0.00



ARBORICULTURAL WORKS ORDER

Sheet: 8 of 109 Works Order

Tree/Item code	Species/Work required	Rate	Quantity	Cost
Crawford Close (CRA	NWFC), Kings Hedges			
SgI/1 (237200) RBR Rem -	Sorbus (Rowan Cv.) (Sorbus aucuparia Cv.) o/s 4 tree by root		1 tree	0.00
Crossfield Court (CR	OSSC), Kings Hedges			
CRB C/R -	Maple (Norway) (Acer platanoides) r/o 2 by bring in longer limbs to rebalance. to clear building by 3-4m. emove major deadwood.		1 tree 1 tree 1 tree	0.00 0.00 0.00
Crowland Way (CRO) Sgl/13 (224048) RDW Rem -	Birch (Silver) (Betula pendula) o/s 44		1 tree	0.00
Edgecombe (EDGECO SgI/37 (224300) RDW Rem -	Birch (Silver) (Betula pendula) o/s 8		1 tree	0.00
Emperor Court (EMP	ERC), Kings Hedges			
	Scholar's Tree (Common) (Styphnolobium japonica) opp 21 to clear building by 2-3m deadwood		1 tree 1 tree	0.00 0.00
SgI/8 (224640) CRB C/R - 17-20.	Scholar's Tree (Common) (Styphnolobium japonica) o/s 17-20 to clear building by 2-3m. clearing dense epi near windows of		1 tree	0.00



Sheet: 9 of 109

ARBORICULTURAL WORKS ORDER Works Order

Tree/Item code Species/Work required	Rate	Quantity	Cost
Forum Court (FORUMC), Kings Hedges			
SgI/3 (237608) Ash (Common) (Fraxinus excelsior) o/s RDW Rem - deadwood		1 tree	0.00
Hanson Court (HANSOC), Kings Hedges			
SgI/25 (237872) Maple (Norway) (Acer platanoides) o/s 10-15 RDW Rem - deadwood		1 tree	0.00
Sgl/30 (237916) Maple (Norway) (Acer platanoides) see plan RDW Rem - deadwood		1 tree	0.00
Sgl/31 (237920) Maple (Norway) (Acer platanoides) see plan RDW Rem - deadwood		1 tree	0.00
Haviland Way (HAVILW), Kings Hedges			
Sgl/1 (225000) Magnolia (Northern Japanese) (Magnolia kobus) s/o 26 RBR Rem - tree by root Newly planted 2019/2020		1 tree	0.00
SgI/2 (225002) Magnolia (Northern Japanese) (Magnolia kobus) RBR Rem - tree by root Newly planted 2019/2020		1 tree	0.00
Hawkins Road (HAWKIR), Kings Hedges			
SgI/7 (225220) Oak (English) (Quercus robur) opp lamp post no.20 CLR C/L - over road to remove hacked limbs on entrance to building site.		1 tree	0.00
SgI/15 (225236) Prunus (Unspecified) (Prunus species) s/o 101 CRT C/R - by 2-3m all round.		1 tree	0.00
Sgl/16 (225240) Prunus (Wild Cherry) (Prunus avium) o/s 101 RBR Rem - tree by root		1 tree	0.00



ARBORICULTURAL WORKS ORDER

Sheet: 10 of 109 Works Order

Tree/Item code Species/Work required	Rate	Quantity	Cost
Sgl/36 (225340) Maple (Norway) (Acer platanoides) o/s 116 CRB C/R - to clear building by 3-4m.		1 tree	0.00
Sgl/37 (225336) Maple (Norway) (Acer platanoides) o/s 116 CRB C/R - to clear building by 3-4m.		1 tree	0.00
SgI/48 (225400) Maple (Norway) (Acer platanoides) o/s flats CRB C/R - to clear building by 3-4m.		1 tree	0.00
SgI/56 (225572) Gleditsia (Honey Locust Cv.) (Gleditsia triacanthos 'Street Kee RST Rem - stump	eper') o/	s 62-64 1 tree	0.00
Sgl/61 (225448) Prunus (Wild Cherry) (Prunus avium) adj lamp post no.9 RDW Rem - deadwood		1 tree	0.00
SgI/70 (225468) Prunus (Wild Cherry) (Prunus avium) o/s 50 RDW Rem - deadwood		1 tree	0.00
SgI/72 (225476) Gleditsia (Honey Locust Cv.) (Gleditsia triacanthos 'Street Kee RFR Rem - tree for replant	eper') o/	s 31 1 tree	0.00
Sgl/76 (225484) Prunus (Wild Cherry) (Prunus avium) o/s 46 RBR Rem - tree by root		1 tree	0.00
SgI/79 (225496) Apple (Eating Cv.) (Malus domestica) s/o 40 Jolley Way CRB C/R - to clear building by 3m.		1 tree	0.00
SgI/82 (225508) Prunus (Wild Cherry) (Prunus avium) o/s 38 CLD C/L - over drive to 4m RDW Rem - deadwood		1 tree 1 tree	0.00 0.00
Sgl/106 (225520) Prunus (Wild Cherry) (Prunus avium) o/s 30 RBR Rem - tree by root		1 tree	0.00
Sgl/107 (225524) Prunus (Wild Cherry) (Prunus avium) o/s 28 RBR Rem - tree by root		1 tree	0.00
Sgl/108 (225528) Prunus (Wild Cherry) (Prunus avium) o/s 26 RFR Rem - tree for replant		1 tree	0.00
Sgl/111 (225548) Prunus (Wild Cherry) (Prunus avium) o/s 20 RBR Rem - tree by root		1 tree	0.00



ARBORICULTURAL WORKS ORDER

Sheet: 11 of 109 Works Order

Tree/Item code Species/Work required Rate	Quantity	Cost
SgI/114 (225564) Gleditsia (Honey Locust Cv.) (Gleditsia triacanthos 'Street Keeper') CLT C/L - to remove 3 lowest branches.	o/s 9-11 1 tree	0.00
Hercules Close (HERCUC), Kings Hedges		
SgI/3 (225808) Apple (Pillar Crab) (Malus tschonoskii) o/s 1 CRB C/R - to clear building by 3-4m.	1 tree	0.00
Hopkins Close (HOPKIC), Kings Hedges		
SgI/5.1 (226072) Ash (Common) (Fraxinus excelsior) hopkins close along wall on gree RKR Rem - tree and kill root	n 1 tree	0.00
Jackson Road (JACKSR), Kings Hedges		
Sgl/6 (226224) Prunus (Wild Cherry) (Prunus avium) opp 14 RBR Rem - tree by root	1 tree	0.00
Jolley Way (JOLLEW), Kings Hedges		
Sgl/7 (226624) Prunus (Wild Cherry) (Prunus avium) o/s 3/5 RDW Rem - deadwood	1 tree	0.00
Sgl/22 (226740) Birch (Kashmir) (Betula utilis var. jacquemontii) adj car park RDW Rem - deadwood	1 tree	0.00
SgI/34 (226688) Prunus (Wild Cherry Cv.) (Prunus avium 'Plena') o/s 21 BRANC Reduce specified branch by 2-3m. reduce entire limb growing towards lamp post.	1 tree	
Kent Way (KENTWA), Kings Hedges		
SgI/10 (227020) Ash (Raywood / Claret) (Fraxinus angustifolia 'Raywood') grass CLG C/L - gardenside to clear lowest branch that is hitting guttering and obscuring window.	1 tree	0.00
CRB C/R - to clear building by clear off roof and side by 2-3m. RHG Remove - lodging branch	1 tree 1 tree	0.00 0.00



ARBORICULTURAL WORKS ORDER

Sheet: 12 of 109 Works Order

Tree/Item code Species/Work required	Rate	Quantity	Cost
SgI/11 (227024) Prunus (Wild Cherry) (Prunus avium) grass CLG C/L - gardenside to prune back low branch byes by 3-4m CRB C/R - to clear building by 3-4m		1 tree 1 tree	0.00 0.00
Kings Hedges Road (KINGSH), Kings Hedges			
SgI/1 (227200) Apple (Japanese Crab) (Malus x floribunda) o/s 5 RBR Rem - tree by root		1 tree	0.00
Sgl/8 (227208) Apple (Japanese Crab) (Malus x floribunda) o/s 31/33 RBR Rem - tree by root		1 tree	0.00
SgI/16 (227596) Ash (Common) (Fraxinus excelsior) s/o 3 Campkin Rd CL4 Crown lift to 4m		1 tree	
Sgl/30 (227252) Maple (Norway) (Acer platanoides) o/s 87 RDW Rem - deadwood		1 tree	0.00
SgI/37 (227272) Maple (Norway) (Acer platanoides) o/s 103 RDW Rem - deadwood		1 tree	0.00
SgI/42 (227288) Maple (Norway) (Acer platanoides) opp 138 RDW Rem - deadwood		1 tree	0.00
SgI/49 (227308) Ash (Common) (Fraxinus excelsior) o/s 123 CL4 Crown lift to 4m		1 tree	
SgI/57 (227336) Ash (Raywood / Claret) (Fraxinus angustifolia 'Raywood') o/s CLT C/L - to 6m over drivaway.	137	1 tree	0.00
SgI/108 (227516) Thorn (Unspecified) (Crataegus species) see plan RDW Rem - deadwood		1 tree	0.00
Sgl/110 (227524) Hornbeam (Fastigiate) (Carpinus betulus 'Fastigiata') see pla CLG C/L - gardenside to 5-6m CRB C/R - to clear building by 3-4m	an	1 tree 1 tree	0.00
SgI/123 (227680) Poplar (Unspecified) (Populus species) RDV Conservation deadwood leave trunk at 4m high as monolith. feel free to leave sections of timber in scrub behind tree.		1 tree	0.00



ARBORICULTURAL WORKS ORDER

Sheet: 13 of 109 Works Order

Tree/Item code Species/	/Work required	Rate	Quantity	Cost
Larkin Close (LARKIC), Kings F	Hedges			
Hdg/1 (227960) Various	species (Various species)			
9 ,	ck to fence line. reduce height by 4-5m.		6 trees	0.00
-	(Unspecified) (Prunus species) o/s 5			
CRB C/R - to clear bu	uilding by 2-3m		1 tree	0.00
Sgl/19 (227924) Maple	(Norway) (Acer platanoides) o/s 25			
•	Il round due to crack in main union.		1 tree	0.00
SgI/26 (227980) Willow	(Corkscrew) (Salix babylonica 'Tortuosa') s/o flats			
BRANC Reduce specified fence line.	d branch by remove low branch protruding over		1 tree	
CRB C/R - to clear bu	uilding by 2-3m.		1 tree	0.00
SgI/27 (227968) Willow RBR Rem - tree by ro	(Corkscrew) (Salix babylonica 'Tortuosa') s/o flats pot		1 tree	0.00
Lauriston Place (LAURIP), King	gs Hedges			
SgI/3 (238424) Privet (CL3 Crown lift to 3m	Japanese) (Ligustrum japonicum) car park n above parking bay.		1 tree	
Lawrence Way (LAWREW), Kir	ngs Hedges			
Sgl/17 (228540) Maple RDW Rem - deadwood	(Norway) (Acer platanoides) adj Campkin Crt d		1 tree	0.00
SgI/20 (228504) Tulip T RSK REM - stake	ree (Common) (Liriodendron tulipifera) see plan		1 tree	0.00
Newly planted 2019/2020				
SgI/23 (228484) Maple	(Norway) (Acer platanoides) see plan			
CRR C/R - roadside b			1 tree	0.00
RDW Rem - deadwood	d		1 tree	0.00
Sgl/26 (228480) Maple	(Norway) (Acer platanoides) see plan			
RDW Rem - deadwood	d		1 tree	0.00



NO MAP

Cambridge CC

ARBORICULTURAL WORKS ORDER

Sheet: 14 of 109 Works Order

Tree/Item code Species/Work required	Rate	Quantity	Cost
SgI/27 (228468) Maple (Norway) (Acer platanoides) see plan RDW Rem - deadwood		1 tree	0.00
Sgl/29 (228460) Lime (Large Leaf) (Tilia platyphyllos) see plan RDW Rem - deadwood		1 tree	0.00
SgI/43 (228572) Maple (Norway) (Acer platanoides) o/s 8 CRL C/R - to clear lamp by 0.5-1m RDW Rem - deadwood		1 tree 1 tree	0.00 0.00
Legion Court (LEGIOC), Kings Hedges			
SgI/7 (238624) Sorbus (Whitebeam) (Sorbus aria) o/s 10 RDW Rem - deadwood		1 tree	0.00
Lovell Road (LOVELR), Kings Hedges			
Sgl/6 (229172) Pear (Callery Cv.) (Pyrus calleryana 'Chanticleer') RHG Remove - lodging branch on roadside.		1 tree	0.00
Sgl/21 (229232) Pear (Callery Cv.) (Pyrus calleryana 'Chanticleer') RHG Remove - lodging branch remove vehicle damaged branch on roadside into main stem.		1 tree	0.00
Sgl/24 (229244) Pear (Callery Cv.) (Pyrus calleryana 'Chanticleer') CLW C/L - over highway to 5m		1 tree	0.00
Sgl/39 (229304) Pear (Callery Cv.) (Pyrus calleryana 'Chanticleer') CRB C/R - to clear building by are least three metres.		1 tree	0.00
Mansel Court (MANSEC), Kings Hedges			
Sgl/1 (234400) Magnolia (Northern Japanese) (Magnolia kobus) See plan RBR Rem - tree by root		1 tree	0.00
Sgl/3 (234420) Maple (Field) (Acer campestre) See plan RBR Rem - tree by root		1 tree	0.00



ARBORICULTURAL WORKS ORDER

Sheet: 15 of 109 Works Order

Tree/Item code	Species/Work required	Rate	Quantity	Cost
Minerva Way (MINER\	W), Kings Hedges			
SgI/1 (230400) RDW Rem -	1 1 1 1		1 tree	0.00
	Maple (Norway) (Acer platanoides) Open space at start e - lodging branch deadwood		1 tree 1 tree	0.00 0.00
SgI/14 (230448) RDW Rem -	Maple (Norway) (Acer platanoides) Open space at start deadwood		1 tree	0.00
	Ash (Common) (Fraxinus excelsior) Open space at start over highway to 3.5-4.5m		1 tree	0.00
SgI/16 (230460) RDW Rem -	Maple (Norway) (Acer platanoides) Open space at start deadwood		1 tree	0.00
SgI/17 (230464) RDW Rem -	Maple (Norway) (Acer platanoides) Open space at start deadwood		1 tree	0.00
SgI/24 (230472) CRB C/R - t	Birch (Himalayan) (Betula utilis) o/s 76 o clear building by 2-3m		1 tree	0.00
SgI/26 (230516) IVY Sever i	Prunus (Wild Cherry) (Prunus avium) o/s 36 vy at 1.5m		1 tree	0.00
CLD C/L -	Gleditsia (Honey Locust) (Gleditsia triacanthos) o/s 107 lift to 4m all round. over drive to 5m and cut back branches growing towards by 3-4m.		1 tree 1 tree	0.00
SgI/40 (230580) SIB Sever i	Apple (Pillar Crab) (Malus tschonoskii) o/s 123 adj drying areavy at base of tree	a	1 tree	
SgI/45 (230552) RDW Rem -	Gleditsia (Honey Locust) (Gleditsia triacanthos) o/s 176 deadwood		1 tree	0.00



ARBORICULTURAL WORKS ORDER

Sheet: 16 of 109 Works Order

Tree/Item code	Species/Work required	Rate	Quantity	Cost
Moncrieff Close (MC	DNCRD), Kings Hedges			
SgI/4 (238812) RFR Rem Newly planted	Apple (Crab Cv.) (Malus toringo 'Brouwers Beauty') o/s 8 - tree for replant 2019/2020		1 tree	0.00
Northfield Avenue	(NORTHA), Kings Hedges			
Sql/7 (230804)	Maple (Norway) (Acer platanoides) See plan			
• • •	n lift to 5m		1 tree	
	to clear building by 5m. over building side. removing lower als into main stem.		1 tree	0.00
SgI/10 (230844)	Maple (Norway) (Acer platanoides) o/s 23		4 4	0.00
CRB C/R -	to clear building by 3-4m.		1 tree	0.00
SgI/20 (230924) RDW Rem	Maple (Norway) (Acer platanoides) o/s 31 - deadwood		1 tree	0.00
SgI/22 (230904) RDW Rem	Maple (Norway) (Acer platanoides) o/s 37 - deadwood		1 tree	0.00
SgI/24 (230956) RDW Rem	Maple (Norway) (Acer platanoides) see plan - deadwood		1 tree	0.00
	Indian Bean Tree (Common) (Catalpa bignonioides) see plance specified branch by Reduce low branch growing towards beam by 3m.		1 tree	
SgI/33 (230928) CRB C/R -	Ash (Common) (Fraxinus excelsior) o/s 41 1816 to clear building by 3-4m		1 tree	0.00
SgI/43 (231032) RDW Rem	Maple (Norway) (Acer platanoides) o/s 77 - deadwood		1 tree	0.00
SgI/55 (230848) CRB C/R -	Maple (Norway) (Acer platanoides) o/s 27 to clear building by 4-5m. prune away from roof.		1 tree	0.00
SgI/68 (227620)	Sorbus (Whitebeam Cv.) (Sorbus aria 'Lutescens') r/o bus stop	N'Field	Rd junction	
•	roadside by clear back from road to make way for buses.		1 tree	0.00



ARBORICULTURAL WORKS ORDER

Sheet: 17 of 109 Works Order

Tree/Item code	Species/Work required	Rate	Quantity	Cost
SgI/69 (227616) CRR C/R - for bu	Ash (Common) (Fraxinus excelsior) r/o bus stop N'Field Rd ju roadside by clear back from roadside by 2-3 metres. clear way uses.	nction	1 tree	0.00
Nuns Way (NUNSWA), Kings Hedges			
SgI/1 (189216) RBR Rem -	Apple (Flowering Crab) (Malus x purpurea) tree by root		1 tree	0.00
SgI/20 (231296) RVP Retie prope Newly planted	-		1 tree	0.00
SgI/21 (231416)	Amelanchier (Serviceberry) (Amelanchier canadensis) tree tie to prevent rubbing		1 tree	0.00
CL3 Crowi	Apple (Japanese Crab) (Malus x floribunda) s/o 260 n lift to 3m to clear building by 2-3m.		1 tree 1 tree	0.00
SgI/35 (231224) CL3 Crowi CRB C/R -	Apple (Japanese Crab) (Malus x floribunda) o/s 270 n lift to 3m to clear building by 2-3m		1 tree 1 tree	0.00
SgI/40 (231249) CRT C/R -	Thorn (Hawthorn) (Crataegus monogyna) by 3-4 m in height.		1 tree	0.00
SgI/68 (231372) CL3 Crowi	Apple (Japanese Crab) (Malus x floribunda) o/s 58 n lift to 3m lift to above head height.		1 tree	
SgI/69 (231376) CL3 Crowi	Apple (Flowering Crab) (Malus x purpurea) o/s 50-56 n lift to 3m lift to above head height.		1 tree	
SgI/72 (231420) CRL C/R -	Maple (Caucasian) (Acer cappadocicum) o/s 2/4 to clear lamp by 0.5-1m		1 tree	0.00



ARBORICULTURAL WORKS ORDER

Sheet: 18 of 109 Works Order

Tree/Item code	Species/Work required R	ate Quantity	Cost
Pavilion Court (PAV	II C) Kings Hedges		
Tavillon Court (1717)	izo), Kings Hoages		
SgI/5 (239016) RDW Rem -	Ash (Raywood / Claret) (Fraxinus angustifolia 'Raywood') Car Park deadwood	1 tree	0.00
Portico Walk (PORT	IW), Kings Hedges		
SgI/1 (239200)	Scholar's Tree (Common) (Styphnolobium japonica) o/s 5-8 Temple	e Court	
•	to clear building by lift off buildings by 2-3m.	1 tree	0.00
RDW Rem -	deadwood	1 tree	0.00
Ramsden Square (RA	AMSDS), Kings Hedges		
Cal /2 (221412)	Herel (Turkish) (Corylus columns), adi 31		
SgI/2 (231612) CLW C/L -	Hazel (Turkish) (Corylus colurna) adj 31 over highway to 5m	1 tree	0.00
	Hazel (Turkish) (Corylus colurna) adj 34		
CRB C/R -	to clear building by 3m.	1 tree	0.00
SgI/19 (231804)	Pear (Ornamental Cv.) (Pyrus communis 'Beech Hill') o/s 11		
CL5 Crowr	n lift to 5m	1 tree	
SgI/37 (231740)	Alder (Golden) (Alnus incana 'Aurea') o/s 75		
RFR Rem -	tree for replant	1 tree	0.00
Newly planted	2019/2020		
SgI/44 (231728)	Pear (Callery Cv.) (Pyrus calleryana 'Chanticleer') o/s 61		
CLD C/L -	over drive to 6m. resident complains about tree alot	1 tree	0.00
SgI/46 (231720)	Hazel (Turkish) (Corylus colurna) o/s 92		
CLH C/L - requir	over highway to 3.5-4.5m cutting into mainstream where red.	1 tree	0.00
SgI/49 (231712)	Pear (Ornamental Cv.) (Pyrus communis 'Beech Hill') o/s 57		
	to clear driveway by 5m in height. lifting as necessary.	1 tree	0.00
кпо кетто	ve - lodging branch	1 tree	0.00
SgI/62 (231664)	Sorbus (Whitebeam) (Sorbus aria) o/s 50		
RST Rem -	stump	1 tree	0.00



ARBORICULTURAL WORKS ORDER

Sheet: 19 of 109 Works Order

Tree/Item code	Species/Work required	Rate	Quantity	Cost
SgI/69 (231640) RFR Rem - tr	Alder (Golden) (Alnus incana 'Aurea') o/s 34 ee for replant		1 tree	0.00
Newly planted 20	19/2020			
SgI/72 (231828) CRB C/R - to	Hazel (Turkish) (Corylus colurna) adj 140 clear building by 3m		1 tree	0.00
SgI/76 (231836) RFR Rem - tr	Hazel (Turkish) (Corylus colurna) opp 2a ee for replant		1 tree	0.00
Newly planted 20	19/2020			
Sackville Close (SACKV	(C), Kings Hedges			
RDW Rem - de	Maple (Norway) (Acer platanoides) car park eadwood on primary central branches, leave 1m dead pegs tat value. remove all deadwood from rest of canopy.		1 tree	0.00
SgI/9 (232236) RDW Rem - de	Maple (Norway) (Acer platanoides) car park eadwood		1 tree	0.00
SgI/12 (232260) RDW Rem - de	Maple (Norway) (Acer platanoides) grass opp 13-18 eadwood		1 tree	0.00
SgI/16 (232272)	Maple (Norway) (Acer platanoides) grass opp 13-18			
	ove scaffold pole and cable ties.		1 tree	0.00
RDW Rem - de	eadwood		1 tree	0.00
SgI/17 (232280) RDW Rem - de	Prunus (Unspecified) (Prunus species) o/s 12		1 tree	0.00
SgI/18 (232284) RFR Rem - tr	Prunus (Unspecified) (Prunus species) s/o 12 ee for replant		1 tree	0.00
Sandwick Close (SAND)	WC), Kings Hedges			
_	Gleditsia (Honey Locust) (Gleditsia triacanthos) o/s 5		1 troo	
CLO CLOMU II	ft to 5m remove all trunk epi		1 tree	



ARBORICULTURAL WORKS ORDER

Sheet: 20 of 109 Works Order

Tree/Item code	Species/Work required	Rate	Quantity	Cost
0 110 15				
Somervell Court (SC	MERD), Kings Hedges			
	Various species (Various species) area: adj entrance to car parl rvation deadwood dead tree in hedgerow. please fell and deadwood pile in scrub. what 3 words - horses wipes rocky.	<	12 trees	0.00
SgI/3 (239604) RBR Rem -	Sorbus (Chinese Rowan) (Sorbus hupehensis) r/o 8 tree by root		1 tree	0.00
St Kilda Avenue (STI	KILD), Kings Hedges			
SgI/1 (232600)	Prunus (Unspecified) (Prunus species) s/o pub			
RBR Rem -	tree by root		1 tree	0.00
SgI/2 (232604)	Lime (Small Leaved) (Tilia cordata) s/o shops			
	ve - lodging branch deadwood		1 tree	0.00
RDW Rem -	deadwood		1 tree	0.00
SgI/29 (232716)	Prunus (Unspecified) (Prunus species) o/s 11			
RBR Rem -	tree by root		1 tree	0.00
SgI/35 (232736) RBR Rem -	Prunus (Unspecified) (Prunus species) o/s 2 tree by root		1 tree	0.00
Tredegar Close (TRE	DEC), Kings Hedges			
	Various species (Various species) see plan tree to ground level remove ash that green removal tape on. equence 20 oak.		8 trees	0.00
SgI/30 (233060) CRT C/R -	Apple (Siberian Crab) (Malus baccata) see plan by 2-3m all round.		1 tree	0.00
Tribune Court (TRIB	UC), Kings Hedges			
SgI/1 (240204)	Maple (Norway) (Acer platanoides) o/s 7			
CL5 Crowr	lift to 5m		1 tree	



ARBORICULTURAL WORKS ORDER

Sheet: 21 of 109 Works Order

Tree/Item code	Species/Work required	Rate	Quantity	Cost
SgI/2 (240228) RDW Rem -	Ash (Common) (Fraxinus excelsior) Ro/ 6 deadwood		1 tree	0.00
SgI/8 (240216) CRB C/R - 1	Maple (Norway) (Acer platanoides) o/s Entrance to clear building by 3-4m		1 tree	0.00
Turpyn Court (TURP	YC), Kings Hedges			
SgI/1 (240000)	Maple (Silver) (Acer saccharinum) see plan			
-	gardenside to 6m.		1 tree	0.00
CRG C/R - (gardenside by 3-4m		1 tree	0.00
SgI/18 (240028)	Aesculus (Horse Chestnut Cv.) (Aesculus hippocastanum 'Baur	oa l'iinem	o nlan	
RBR Rem -	• • • • • • • • • • • • • • • • • • • •	mariii) se	1 tree	0.00
SgI/2 (240404) CRB C/R - 1	FWEEDC), Kings Hedges Gleditsia (Honey Locust) (Gleditsia triacanthos) r/o 5 to clear building by 3m. remove branches on roof and hanging arden side.		1 tree	0.00
Villa Court (VILLAC),	Kings Hedges			
	Hornbeam (Fastigiate) (Carpinus betulus 'Fastigiata') o/s 8 lift to 5m over pathway between tree and no. 7 and 8. ring branches into main stem where appropriate.		1 tree	
SgI/10 (240604) RDW Rem -	Ailanthus (Tree of Heaven) (Ailanthus altissima) o/s 7 deadwood		1 tree	0.00
SgI/15 (240660) CRL C/R - 1	Maple (Norway) (Acer platanoides) s/o 10 to clear lamp by 0.5-1m		1 tree	0.00



ARBORICULTURAL WORKS ORDER

Sheet: 22 of 109 Works Order

Tree/Item code	Species/Work required	Rate	Quantity	Cost
Walker Court (WALk	CEC), Kings Hedges			
SgI/5 (240824) CL3 Crowr	Prunus (Unspecified) (Prunus species) r/o 21		1 tree	
	Maple (Norway) (Acer platanoides) r/o 29 gardenside to 4m over shed. Remove lowest branches growing ds house.		1 tree	0.00
Wilson Close (WILSC	OC), Kings Hedges			
SgI/3 (233208) RBR Rem -	Prunus (Flowering Cherry) (Prunus 'Pink Perfection') o/s 5/7 tree by root		1 tree	0.00
Windlesham Close (\	WINDLC), Kings Hedges			
SgI/9 (233672) RDW Rem -	Maple (Norway) (Acer platanoides) see plan deadwood		1 tree	0.00
SgI/11 (233680) RDW Rem -	Maple (Norway) (Acer platanoides) see plan deadwood remove deadwood over parking bays.		1 tree	0.00
SgI/26 (233624) RDW Rem -	Maple (Norway) (Acer platanoides) see plan deadwood		1 tree	0.00
Woburn Close (WOB	URC), Kings Hedges			
SgI/3 (220208) RDW Rem -	Prunus (Wild Cherry) (Prunus avium) r/o 37/42 deadwood		1 tree	0.00
SgI/9 (237816) CRT C/R - habita	Prunus (Wild Cherry) (Prunus avium) grass adj car park by 3-4m. reduce deadwood leaving a dead peg of 1m for at.		1 tree	0.00
BRANC Reduc	False Acacia (Common) (Robinia pseudoacacia) s/o rear of 4 in lift by remove two lowest limbs growing towards building. See specified branch by reduce codominant leader growing ds the building by 2-3m	6	1 tree 1 tree	



ARBORICULTURAL WORKS ORDER

Sheet: 23 of 109 Works Order

Item Ref: 01884

Tree/Item code Species/Work required	Rate	Quantity	Cost
Sgl/17.1 (241604) Maple (Norway) (Acer platanoides) woburn close on green RDW Rem - deadwood clean canopy of deadwood leave some dead pegs of 1m for habitat.		1 tree	0.00
Wynford Way (WYNFOW), Kings Hedges			
Sgl/3 (234016) False Acacia (Common) (Robinia pseudoacacia) o/s 3/4			
CRL C/R - to clear lamp by 0.5-1m		1 tree	0.00
RTB Remove epicormics to the first true branch		1 tree	

Expenditure code analysis :-

Expenditure code not specified

Schedule item analysis :-

CLD	C/L - over drive to	3 trees @ 0.00
CLF	C/L - over footpath to 2.4m	1 tree @ 0.00
CLG	C/L - gardenside to	5 trees @ 0.00
CLH	C/L - over highway to 3.5-4.5m	2 trees @ 0.00
CLR	C/L - over road to	1 tree @ 0.00
CLT	C/L - to	2 trees @ 0.00
CLW	C/L - over highway to 5m	2 trees @ 0.00
COC	C/O	3 trees @ 0.00
CRB	C/R - to clear building by	42 trees @ 0.00
CRC	C/R - to clear	2 trees @ 0.00
CRG	C/R - gardenside by	2 trees @ 0.00
CRHG	C/R - height by	1 tree @ 0.00
CRL	C/R - to clear lamp by 0.5-1m	7 trees @ 0.00
CRR	C/R - roadside by	3 trees @ 0.00
CRT	C/R - by	14 trees @ 0.00
IVY	Sever ivy at	1 tree @ 0.00
RBR	Rem - tree by root	29 trees @ 0.00
RDV	Conservation deadwood	13 trees @ 0.00
RDW	Rem - deadwood	81 trees @ 0.00
RFR	Rem - tree for replant	10 trees @ 0.00
RGL	Rem - tree to ground level	8 trees @ 0.00
RHG	Remove - lodging branch	11 trees @ 0.00
RKR	Rem - tree and kill root	1 tree @ 0.00
RLB	Rem - lower branch	2 trees @ 0.00
RSK	REM - stake	5 trees @ 0.00
RST	Rem - stump	2 trees @ 0.00
∖RVP	Retie tree tie to prevent rubbing	2 trees @ 0.00



Cambridge CC ARBORICULTURAL WORKS ORDER

Sheet: 24 of 109

01884

Works Order

Item Ref:

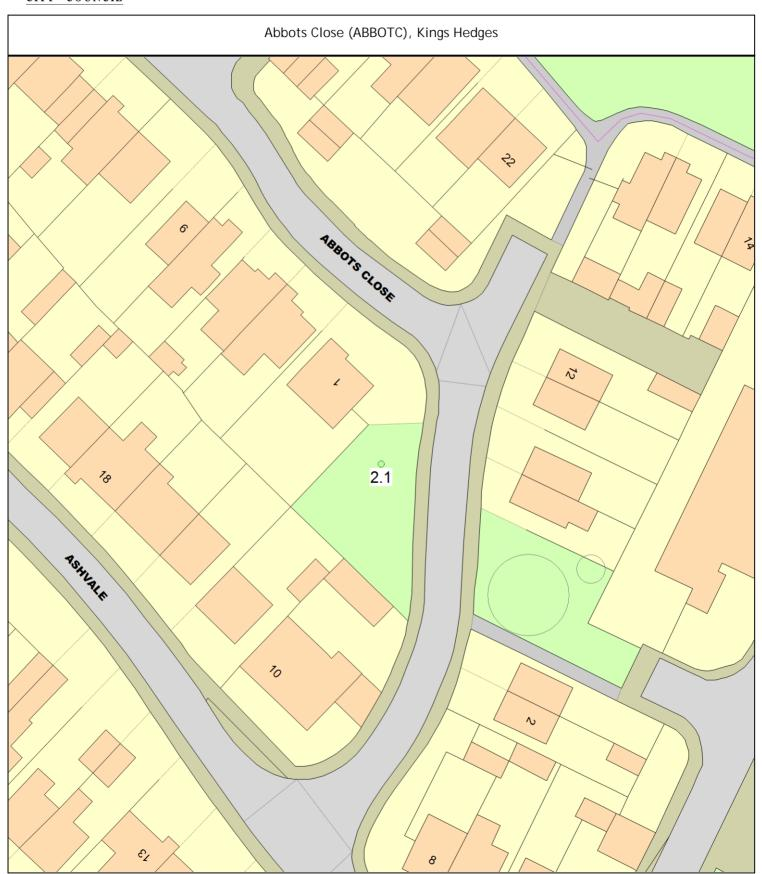
Contractor: Total cost: 0.00

Jake Camilleri

Issued by:



Sheet: 25 of 109



This map is reproduced from Ordnance Survey material with the permission of Her Majesty's Stationery Office (c) Crown copyright.

Unauthorised reproduction infringes Crown copyright and may lead to prosecution or civil proceedings." Cambridge City Council (Licence No. 100019730) 2006.



Sheet: 26 of 109



This map is reproduced from Ordnance Survey material with the permission of Her Majesty's Stationery Office (c) Crown copyright.

Unauthorised reproduction infringes Crown copyright and may lead to prosecution or civil proceedings." Cambridge City Council (Licence No. 100019730) 2006.



Sheet: 27 of 109



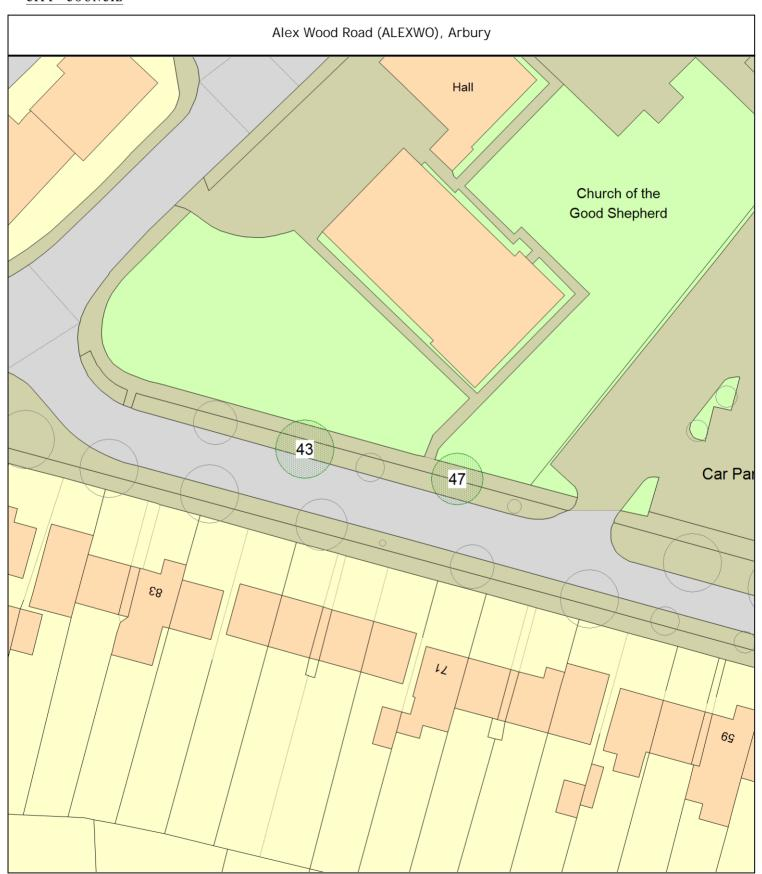
This map is reproduced from Ordnance Survey material with the permission of Her Majesty's Stationery Office (c) Crown copyright.

Unauthorised reproduction infringes Crown copyright and may lead to prosecution or civil proceedings." Cambridge City Council (Licence No. 100019730) 2006.



Sheet: 28 of 109

Item Ref: 01884



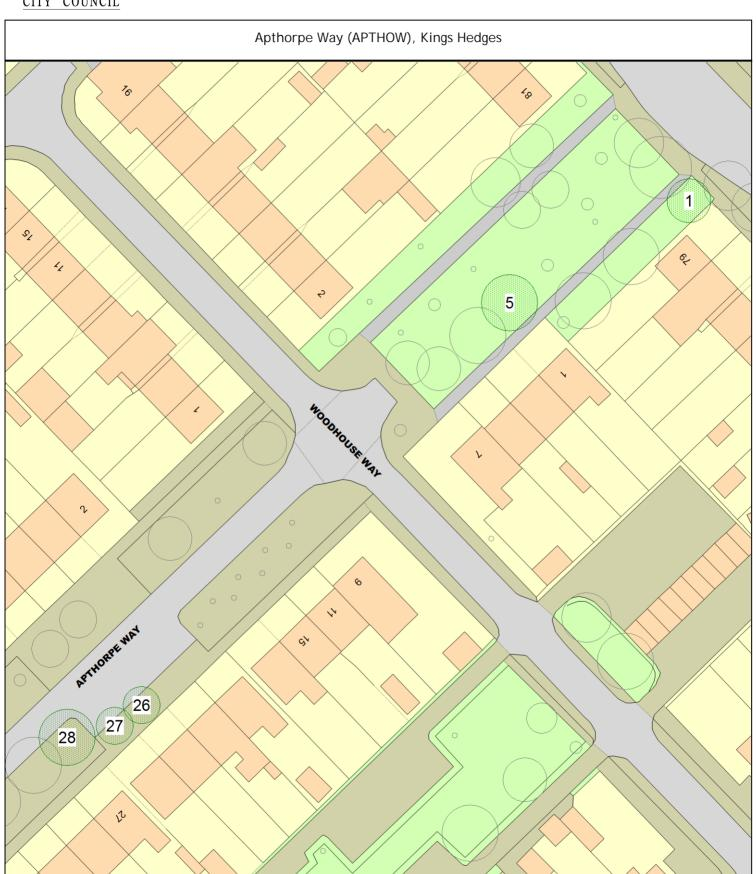
This map is reproduced from Ordnance Survey material with the permission of Her Majesty's Stationery Office (c) Crown copyright.

Unauthorised reproduction infringes Crown copyright and may lead to prosecution or civil proceedings." Cambridge City Council (Licence No. 100019730) 2006.



Sheet: 29 of 109

Item Ref: 01884



This map is reproduced from Ordnance Survey material with the permission of Her Majesty's Stationery Office (c) Crown copyright.

Unauthorised reproduction infringes Crown copyright and may lead to prosecution or civil proceedings." Cambridge City Council (Licence No. 100019730) 2006.



Sheet: 30 of 109

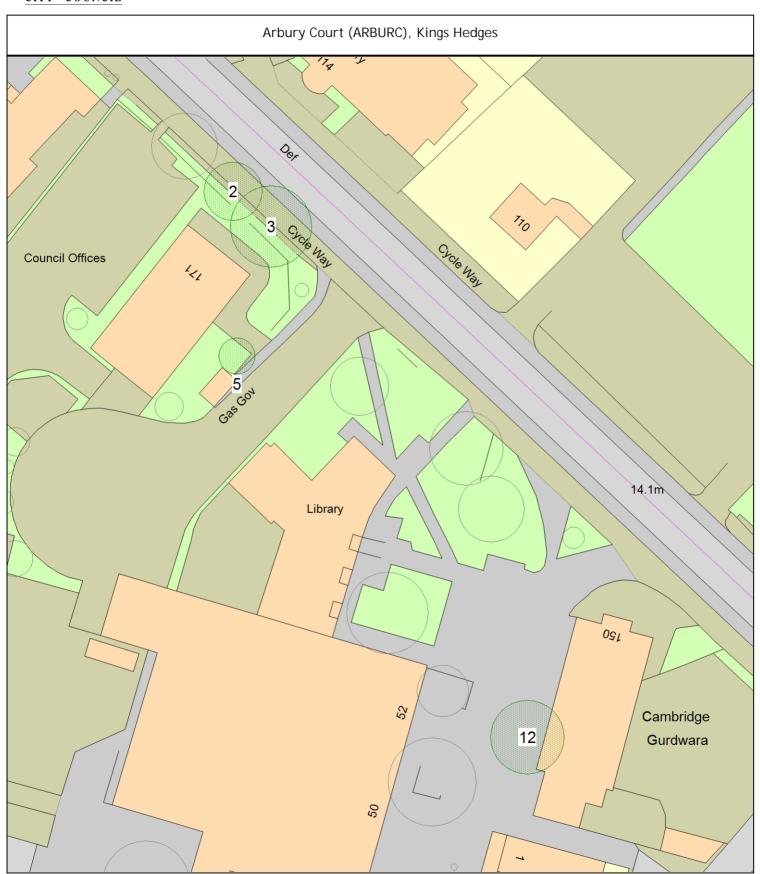


This map is reproduced from Ordnance Survey material with the permission of Her Majesty's Stationery Office (c) Crown copyright.

Unauthorised reproduction infringes Crown copyright and may lead to prosecution or civil proceedings." Cambridge City Council (Licence No. 100019730) 2006.



Sheet: 31 of 109



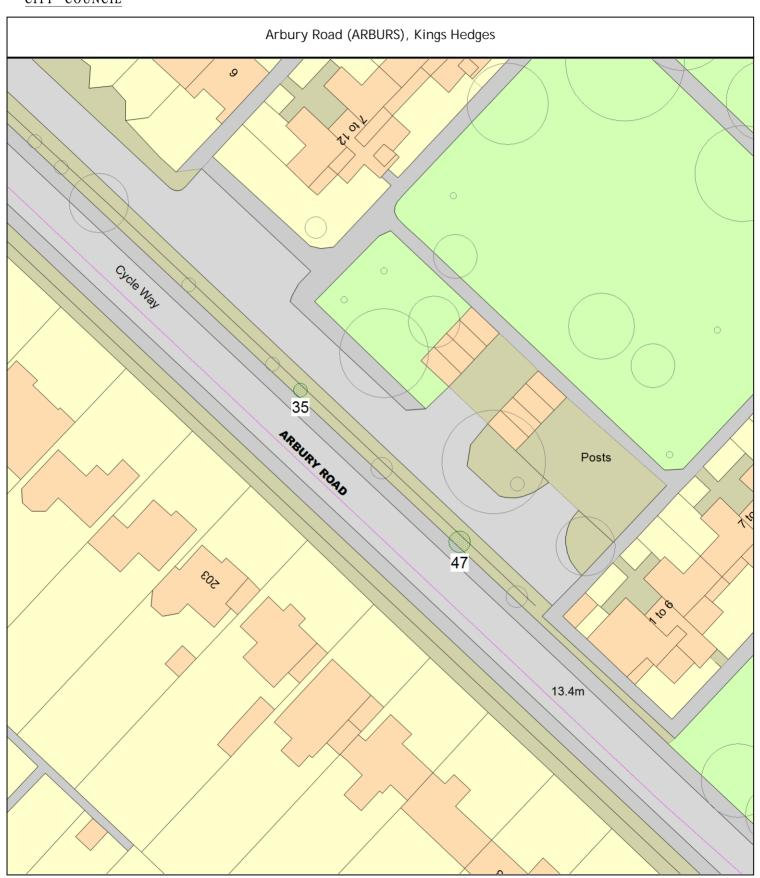
This map is reproduced from Ordnance Survey material with the permission of Her Majesty's Stationery Office (c) Crown copyright.

Unauthorised reproduction infringes Crown copyright and may lead to prosecution or civil proceedings." Cambridge City Council (Licence No. 100019730) 2006.



Sheet: 32 of 109

Item Ref: 01884



This map is reproduced from Ordnance Survey material with the permission of Her Majesty's Stationery Office (c) Crown copyright.

Unauthorised reproduction infringes Crown copyright and may lead to prosecution or civil proceedings." Cambridge City Council (Licence No. 100019730) 2006.



Sheet: 33 of 109



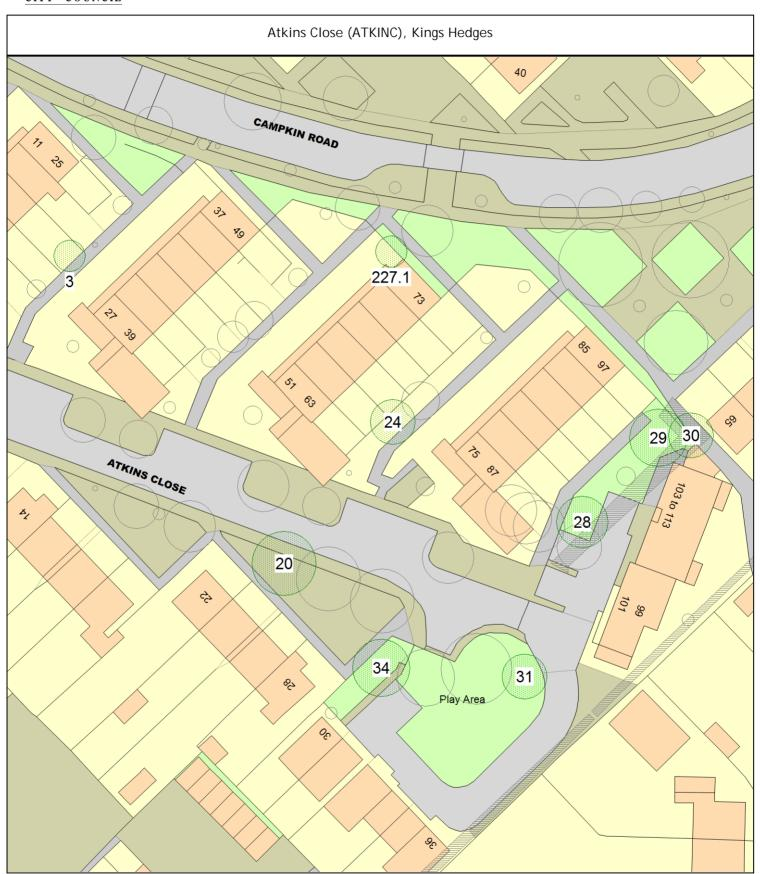
This map is reproduced from Ordnance Survey material with the permission of Her Majesty's Stationery Office (c) Crown copyright.

Unauthorised reproduction infringes Crown copyright and may lead to prosecution or civil proceedings." Cambridge City Council (Licence No. 100019730) 2006.



Sheet: 34 of 109

Item Ref: 01884





Sheet: 35 of 109

Item Ref: 01884





Sheet: 36 of 109

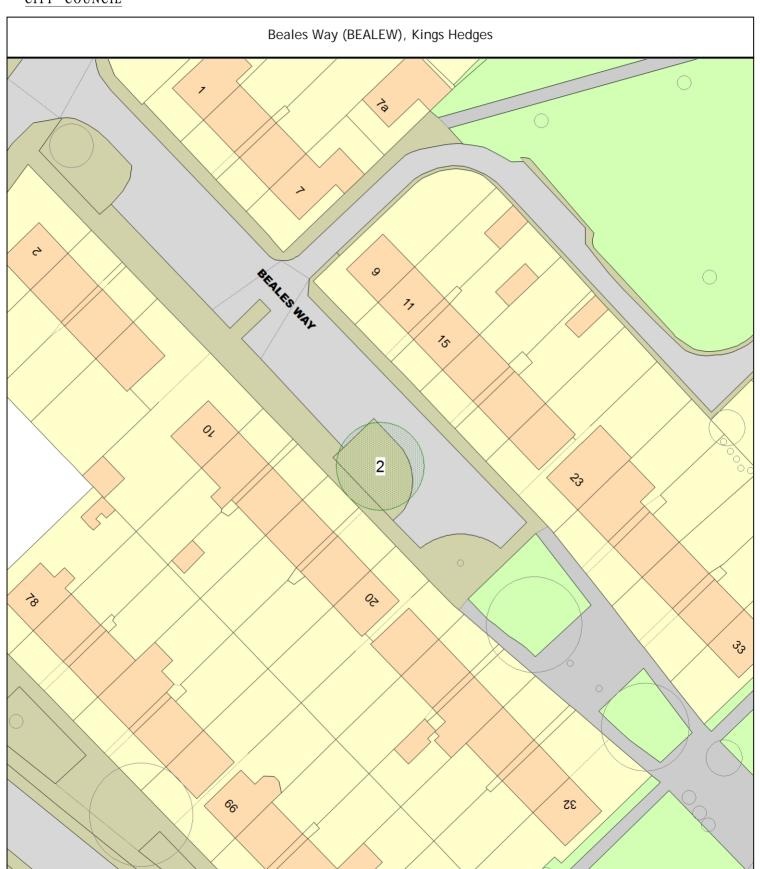


This map is reproduced from Ordnance Survey material with the permission of Her Majesty's Stationery Office (c) Crown copyright.

Unauthorised reproduction infringes Crown copyright and may lead to prosecution or civil proceedings." Cambridge City Council (Licence No. 100019730) 2006.



Sheet: 37 of 109

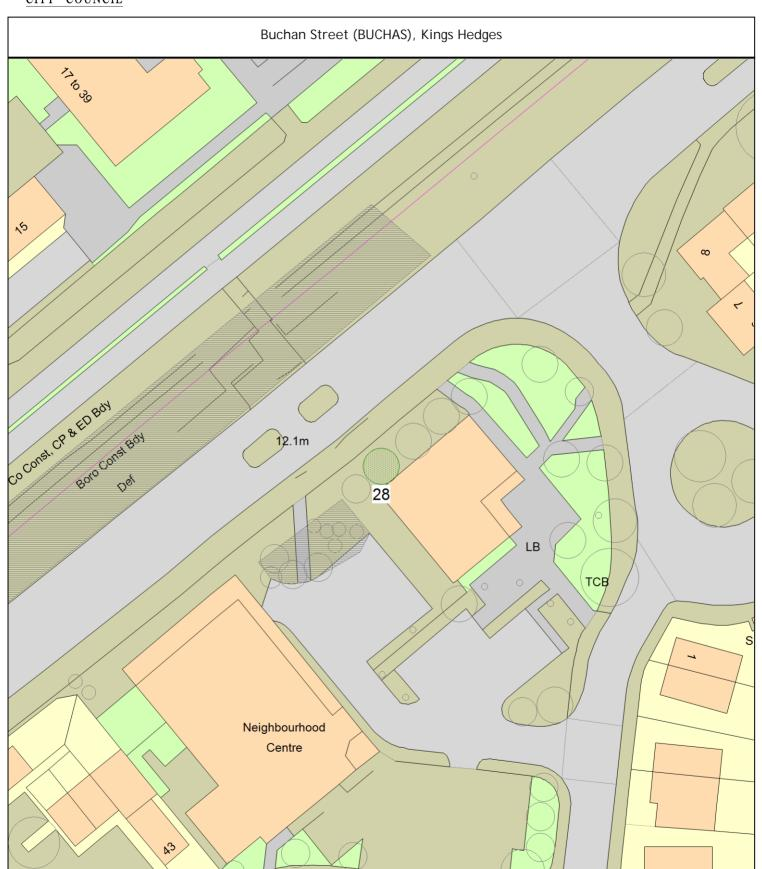


This map is reproduced from Ordnance Survey material with the permission of Her Majesty's Stationery Office (c) Crown copyright.

Unauthorised reproduction infringes Crown copyright and may lead to prosecution or civil proceedings." Cambridge City Council (Licence No. 100019730) 2006.



Sheet: 38 of 109



This map is reproduced from Ordnance Survey material with the permission of Her Majesty's Stationery Office (c) Crown copyright.

Unauthorised reproduction infringes Crown copyright and may lead to prosecution or civil proceedings." Cambridge City Council (Licence No. 100019730) 2006.



Sheet: 39 of 109

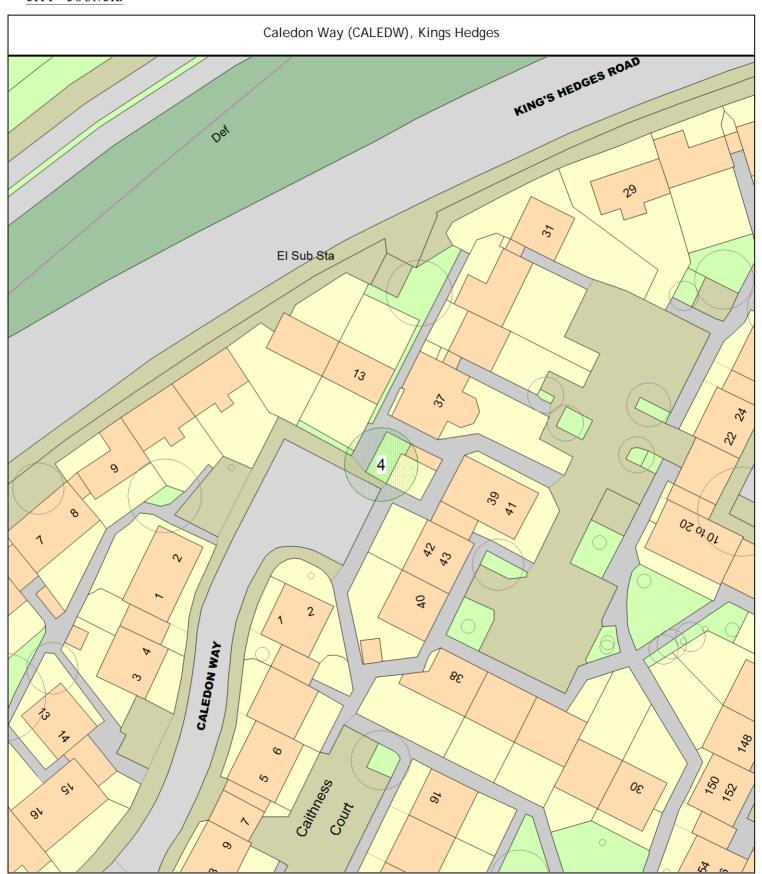


This map is reproduced from Ordnance Survey material with the permission of Her Majesty's Stationery Office (c) Crown copyright.

Unauthorised reproduction infringes Crown copyright and may lead to prosecution or civil proceedings." Cambridge City Council (Licence No. 100019730) 2006.



Sheet: 40 of 109



This map is reproduced from Ordnance Survey material with the permission of Her Majesty's Stationery Office (c) Crown copyright.

Unauthorised reproduction infringes Crown copyright and may lead to prosecution or civil proceedings." Cambridge City Council (Licence No. 100019730) 2006.



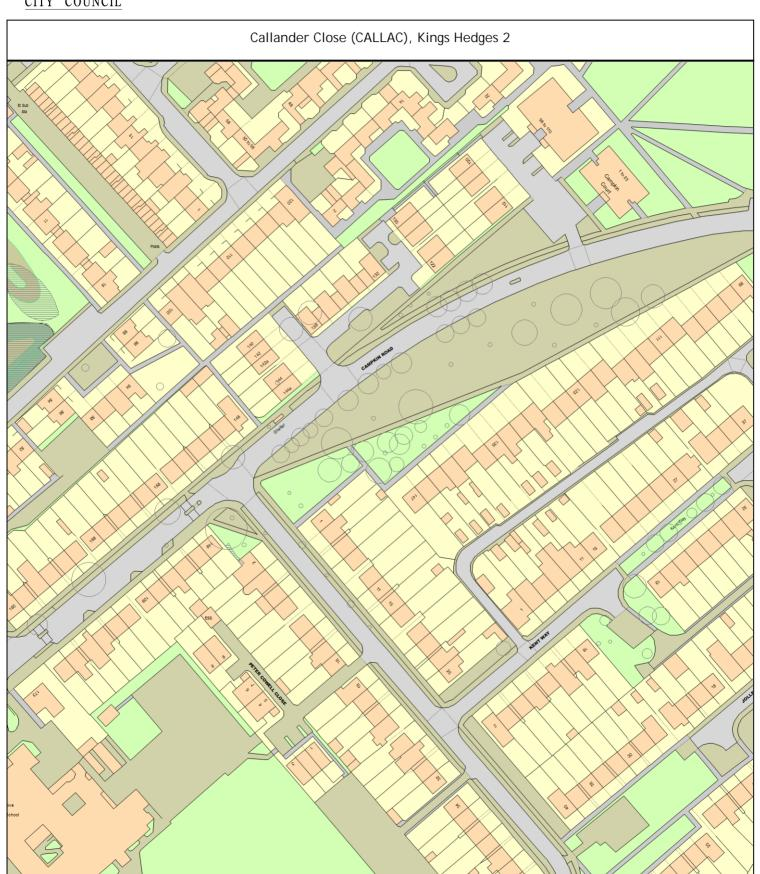
Sheet: 41 of 109

Item Ref: 01884





Sheet: 42 of 109



This map is reproduced from Ordnance Survey material with the permission of Her Majesty's Stationery Office (c) Crown copyright.

Unauthorised reproduction infringes Crown copyright and may lead to prosecution or civil proceedings." Cambridge City Council (Licence No. 100019730) 2006.



Sheet: 43 of 109



This map is reproduced from Ordnance Survey material with the permission of Her Majesty's Stationery Office (c) Crown copyright.

Unauthorised reproduction infringes Crown copyright and may lead to prosecution or civil proceedings." Cambridge City Council (Licence No. 100019730) 2006.



Sheet: 44 of 109

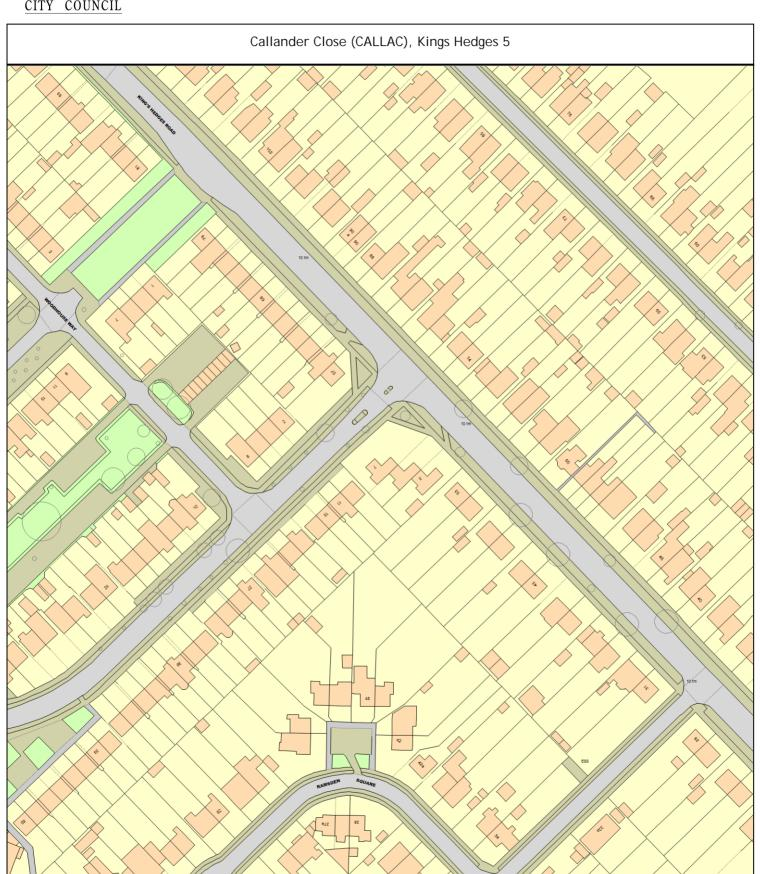


This map is reproduced from Ordnance Survey material with the permission of Her Majesty's Stationery Office (c) Crown copyright.

Unauthorised reproduction infringes Crown copyright and may lead to prosecution or civil proceedings." Cambridge City Council (Licence No. 100019730) 2006.



Sheet: 45 of 109



This map is reproduced from Ordnance Survey material with the permission of Her Majesty's Stationery Office (c) Crown copyright.

Unauthorised reproduction infringes Crown copyright and may lead to prosecution or civil proceedings." Cambridge City Council (Licence No. 100019730) 2006.



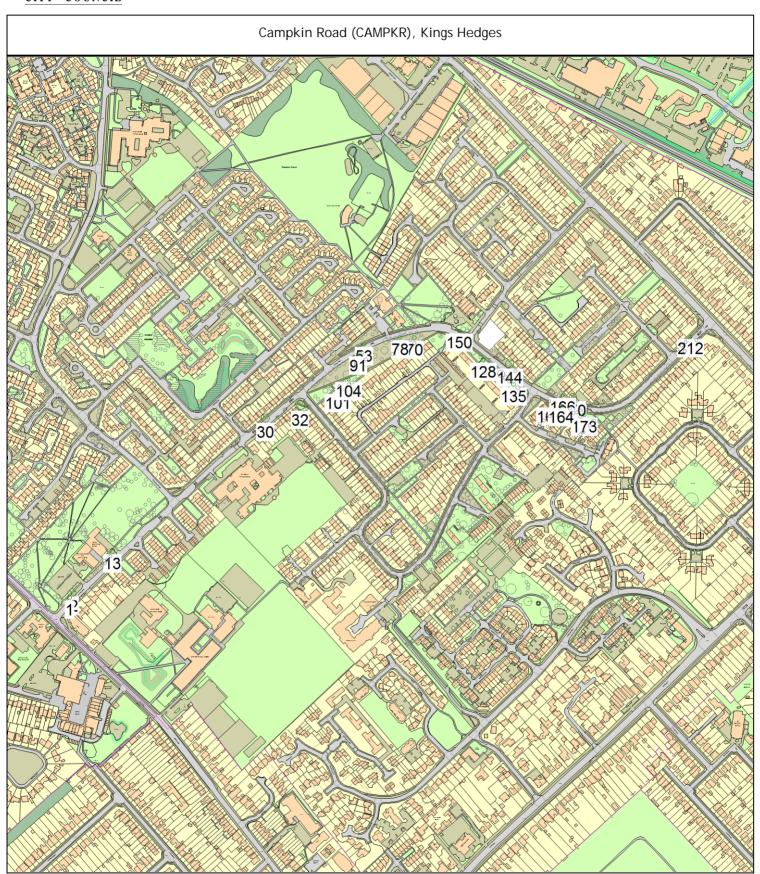
Sheet: 46 of 109

Item Ref: 01884





Sheet: 47 of 109

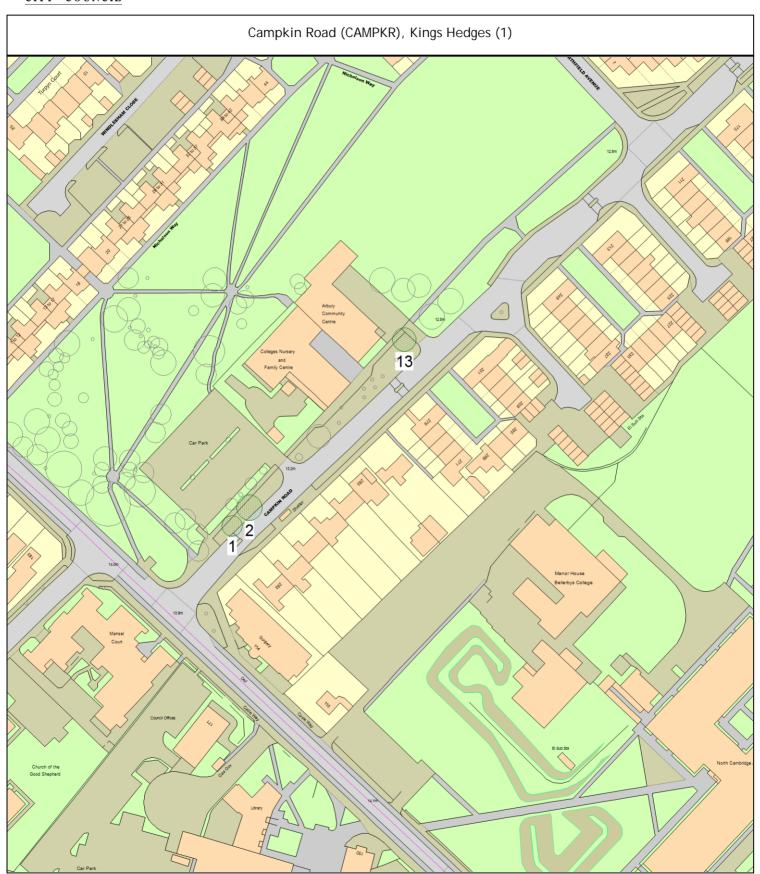


This map is reproduced from Ordnance Survey material with the permission of Her Majesty's Stationery Office (c) Crown copyright.

Unauthorised reproduction infringes Crown copyright and may lead to prosecution or civil proceedings." Cambridge City Council (Licence No. 100019730) 2006.



Sheet: 48 of 109



This map is reproduced from Ordnance Survey material with the permission of Her Majesty's Stationery Office (c) Crown copyright.

Unauthorised reproduction infringes Crown copyright and may lead to prosecution or civil proceedings." Cambridge City Council (Licence No. 100019730) 2006.



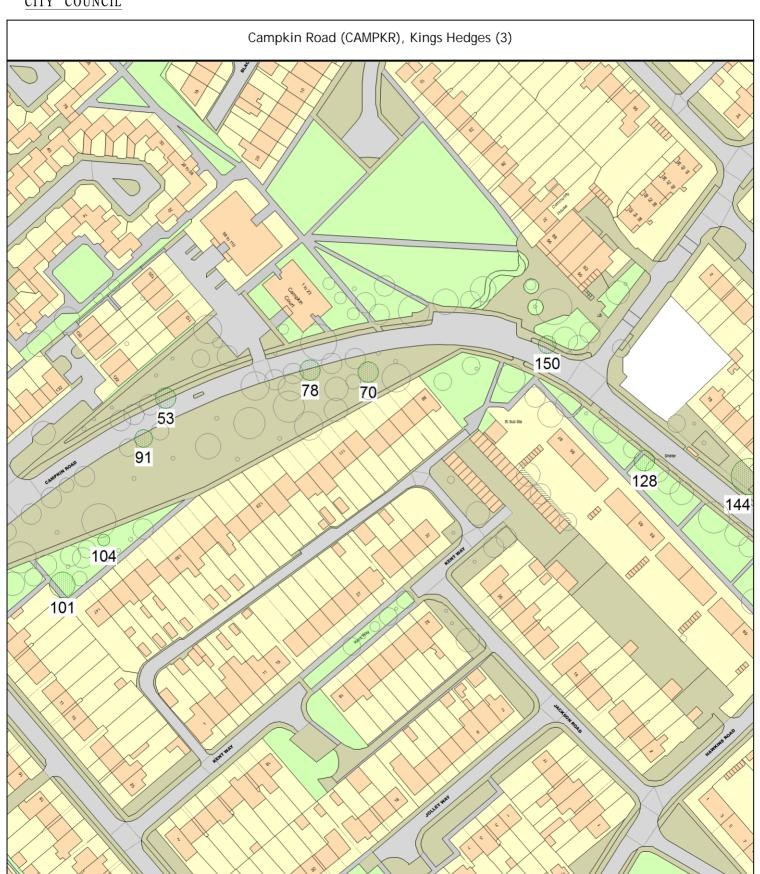
Sheet: 49 of 109

Item Ref: 01884





Sheet: 50 of 109



This map is reproduced from Ordnance Survey material with the permission of Her Majesty's Stationery Office (c) Crown copyright.

Unauthorised reproduction infringes Crown copyright and may lead to prosecution or civil proceedings." Cambridge City Council (Licence No. 100019730) 2006.



Sheet: 51 of 109

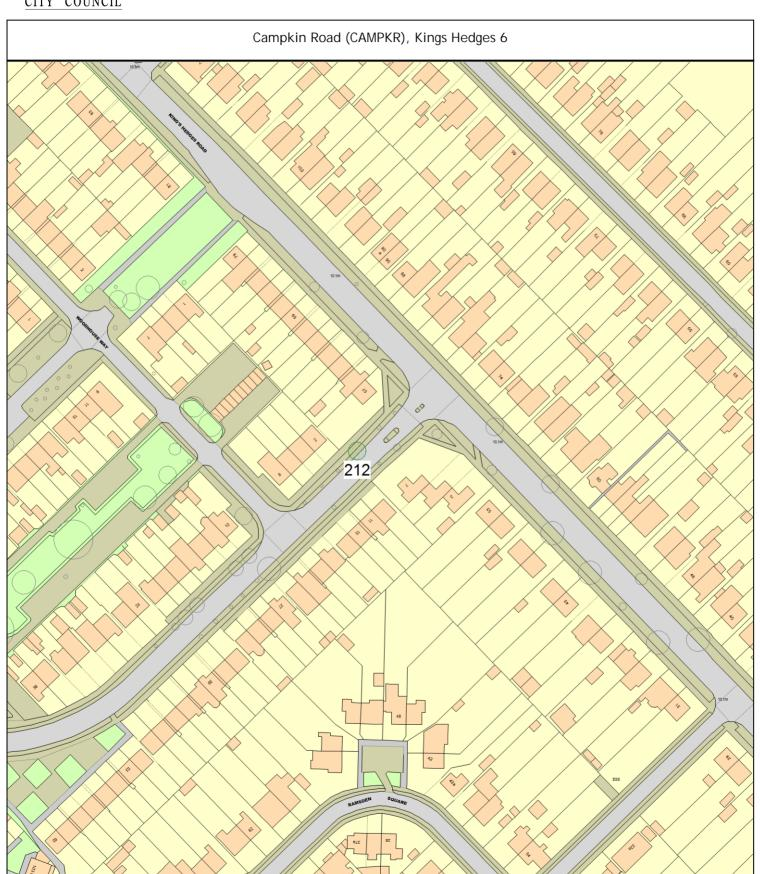


This map is reproduced from Ordnance Survey material with the permission of Her Majesty's Stationery Office (c) Crown copyright.

Unauthorised reproduction infringes Crown copyright and may lead to prosecution or civil proceedings." Cambridge City Council (Licence No. 100019730) 2006.



Sheet: 52 of 109



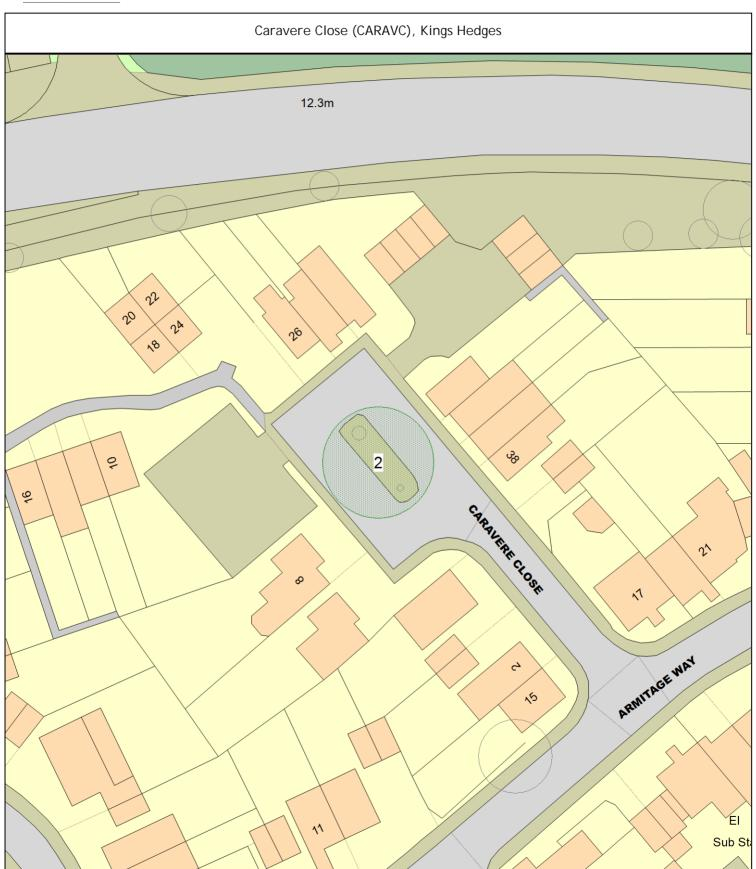
This map is reproduced from Ordnance Survey material with the permission of Her Majesty's Stationery Office (c) Crown copyright.

Unauthorised reproduction infringes Crown copyright and may lead to prosecution or civil proceedings." Cambridge City Council (Licence No. 100019730) 2006.



Sheet: 53 of 109

Item Ref: 01884





Sheet: 54 of 109



This map is reproduced from Ordnance Survey material with the permission of Her Majesty's Stationery Office (c) Crown copyright.

Unauthorised reproduction infringes Crown copyright and may lead to prosecution or civil proceedings." Cambridge City Council (Licence No. 100019730) 2006.



Sheet: 55 of 109



This map is reproduced from Ordnance Survey material with the permission of Her Majesty's Stationery Office (c) Crown copyright.

Unauthorised reproduction infringes Crown copyright and may lead to prosecution or civil proceedings." Cambridge City Council (Licence No. 100019730) 2006.



Sheet: 56 of 109

Item Ref: 01884





Sheet: 57 of 109

Item Ref: 01884





Sheet: 58 of 109

Item Ref: 01884





Sheet: 59 of 109



This map is reproduced from Ordnance Survey material with the permission of Her Majesty's Stationery Office (c) Crown copyright.

Unauthorised reproduction infringes Crown copyright and may lead to prosecution or civil proceedings." Cambridge City Council (Licence No. 100019730) 2006.



Sheet: 60 of 109



This map is reproduced from Ordnance Survey material with the permission of Her Majesty's Stationery Office (c) Crown copyright.

Unauthorised reproduction infringes Crown copyright and may lead to prosecution or civil proceedings." Cambridge City Council (Licence No. 100019730) 2006.



Sheet: 61 of 109



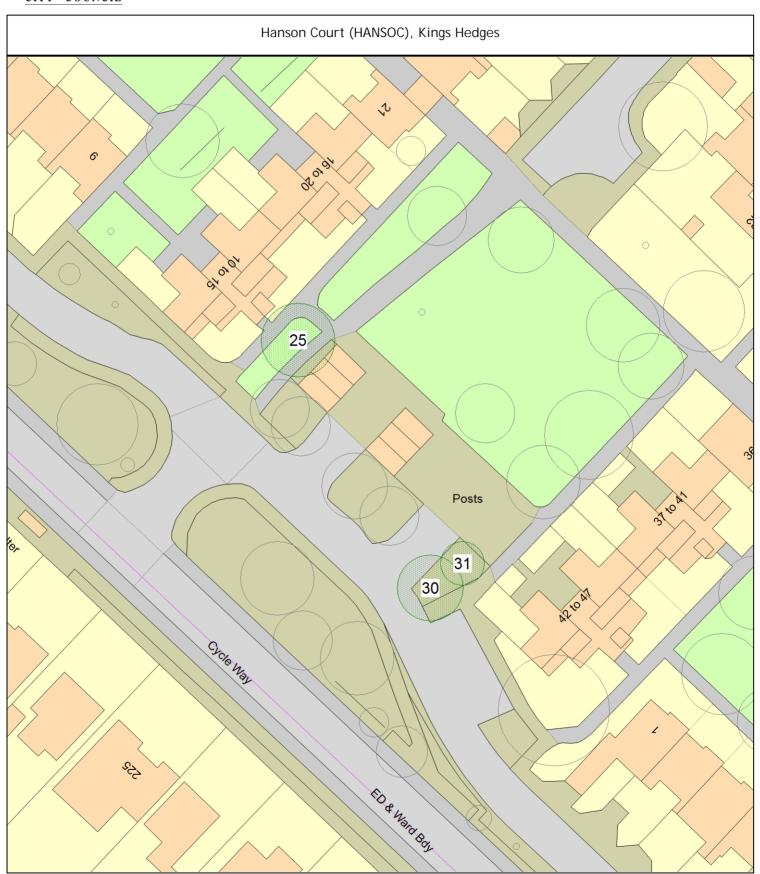
This map is reproduced from Ordnance Survey material with the permission of Her Majesty's Stationery Office (c) Crown copyright.

Unauthorised reproduction infringes Crown copyright and may lead to prosecution or civil proceedings." Cambridge City Council (Licence No. 100019730) 2006.



Sheet: 62 of 109

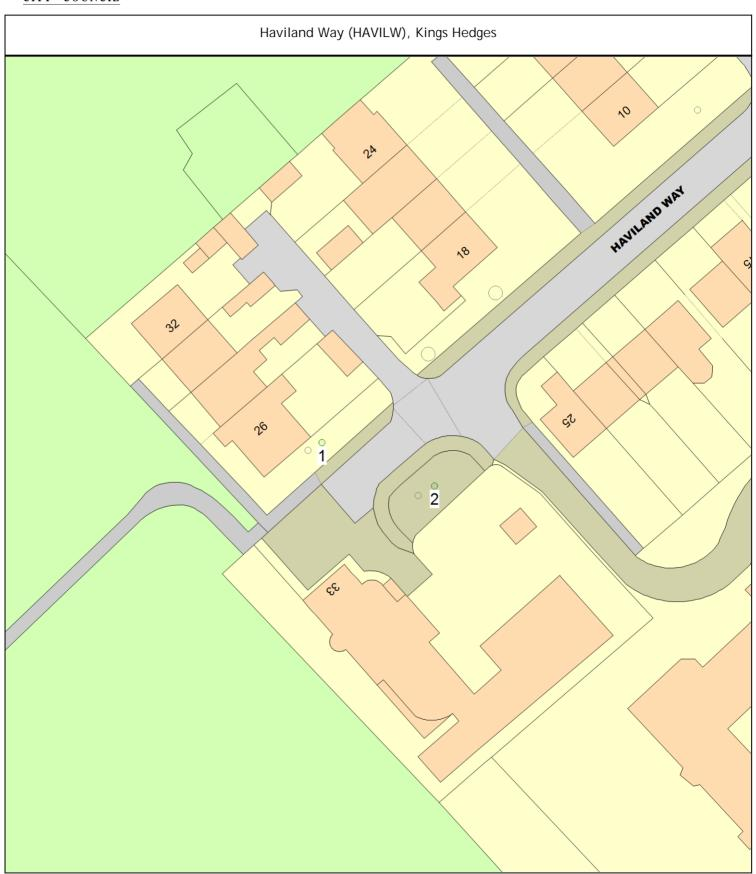
Item Ref: 01884





Sheet: 63 of 109

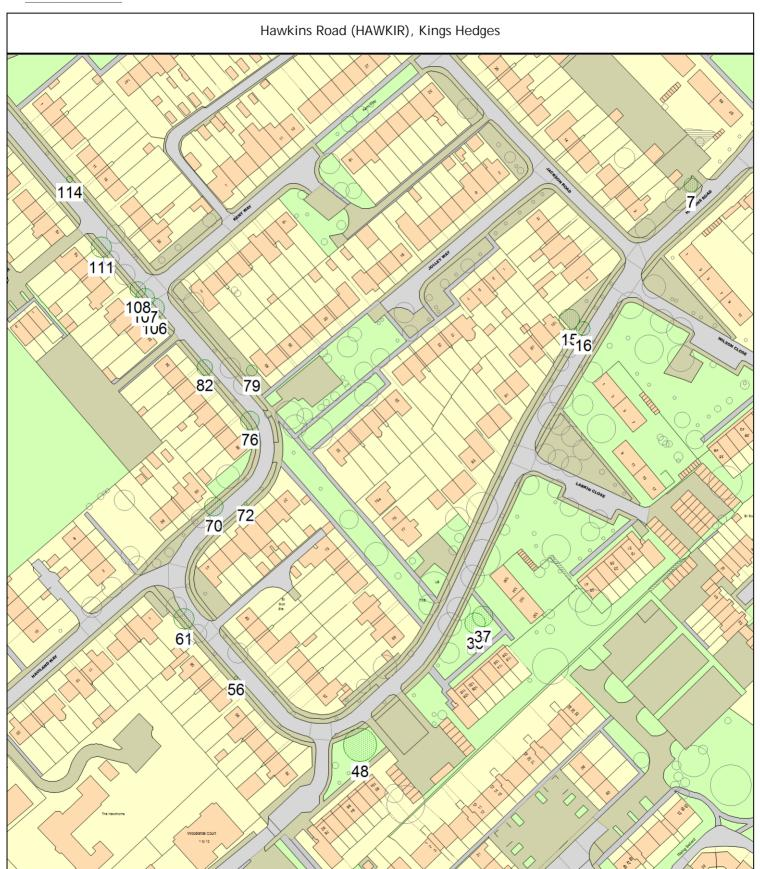
Item Ref: 01884





Sheet: 64 of 109

Item Ref: 01884





Sheet: 65 of 109

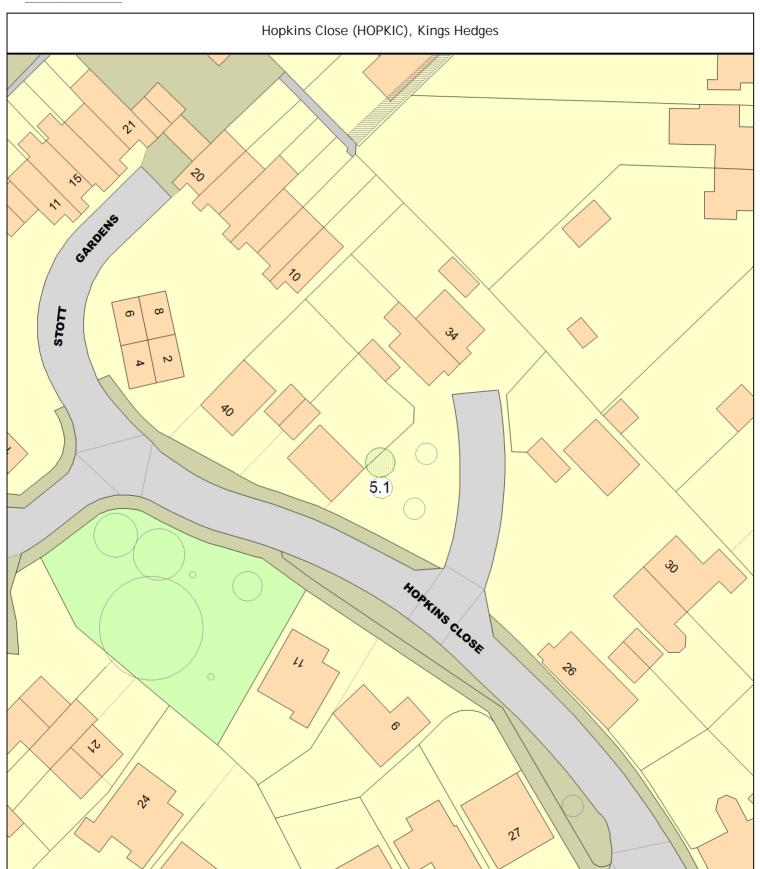


This map is reproduced from Ordnance Survey material with the permission of Her Majesty's Stationery Office (c) Crown copyright.

Unauthorised reproduction infringes Crown copyright and may lead to prosecution or civil proceedings." Cambridge City Council (Licence No. 100019730) 2006.



Sheet: 66 of 109



This map is reproduced from Ordnance Survey material with the permission of Her Majesty's Stationery Office (c) Crown copyright.

Unauthorised reproduction infringes Crown copyright and may lead to prosecution or civil proceedings." Cambridge City Council (Licence No. 100019730) 2006.



Sheet: 67 of 109

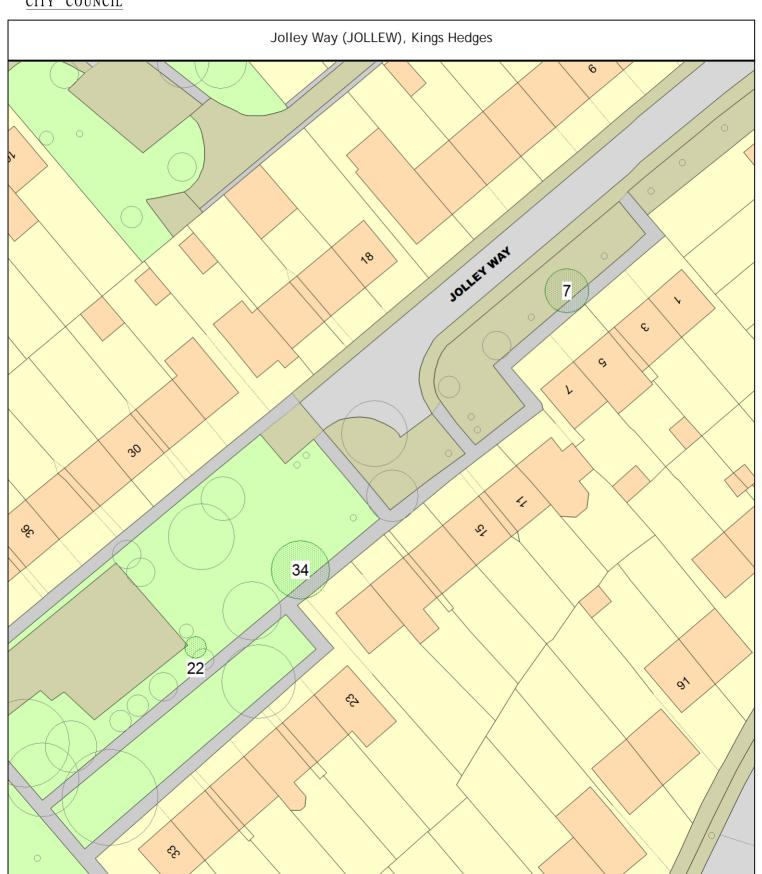
Item Ref: 01884





Sheet: 68 of 109

Item Ref: 01884





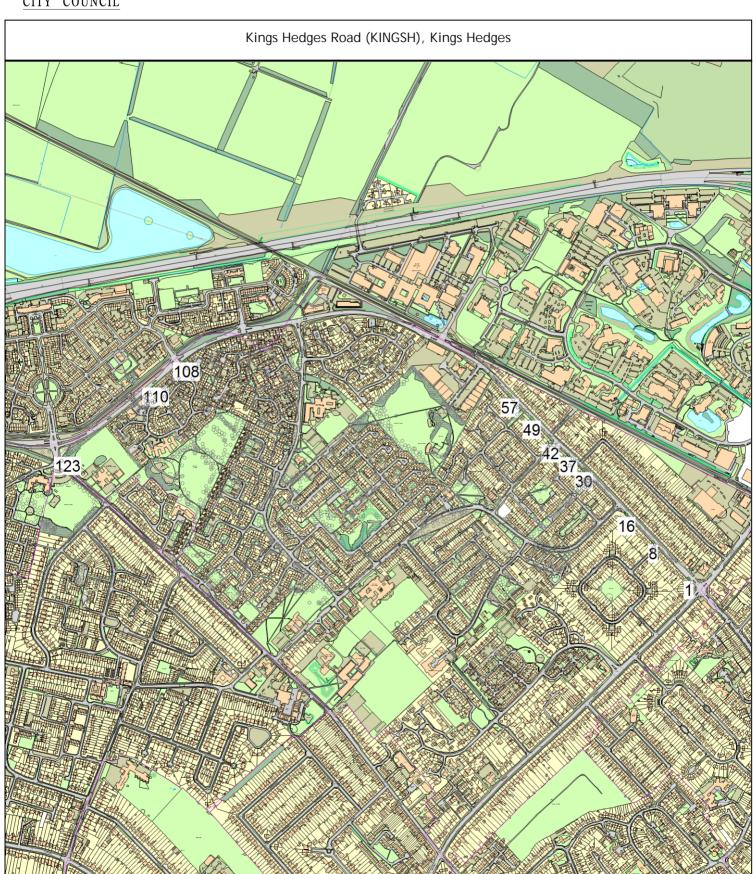
Sheet: 69 of 109

Item Ref: 01884





Sheet: 70 of 109



This map is reproduced from Ordnance Survey material with the permission of Her Majesty's Stationery Office (c) Crown copyright.

Unauthorised reproduction infringes Crown copyright and may lead to prosecution or civil proceedings." Cambridge City Council (Licence No. 100019730) 2006.



Sheet: 71 of 109



This map is reproduced from Ordnance Survey material with the permission of Her Majesty's Stationery Office (c) Crown copyright.

Unauthorised reproduction infringes Crown copyright and may lead to prosecution or civil proceedings." Cambridge City Council (Licence No. 100019730) 2006.



Sheet: 72 of 109

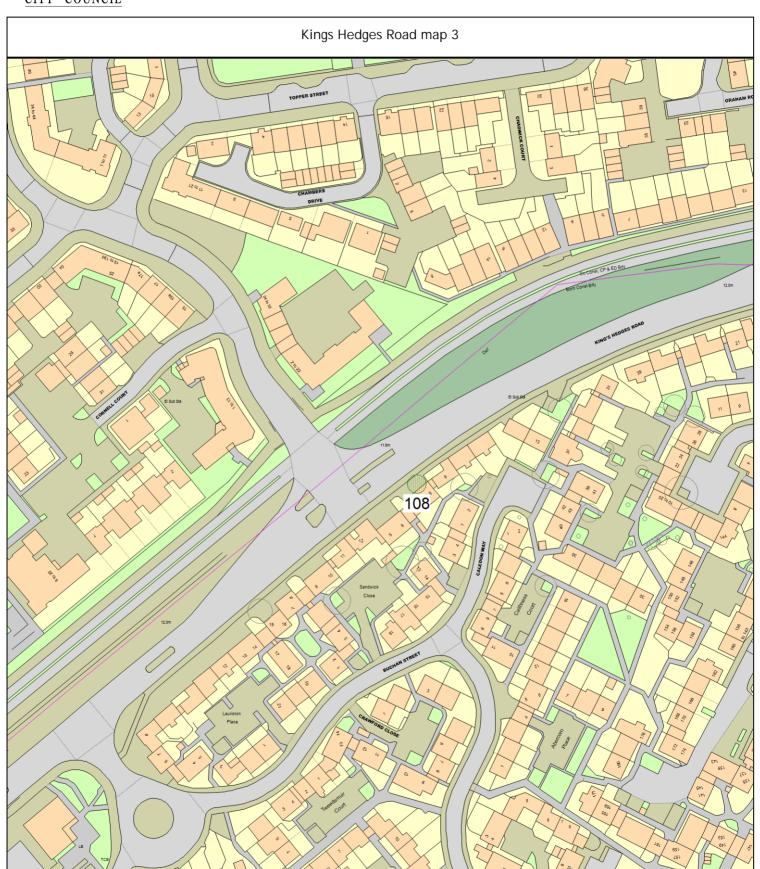


This map is reproduced from Ordnance Survey material with the permission of Her Majesty's Stationery Office (c) Crown copyright.

Unauthorised reproduction infringes Crown copyright and may lead to prosecution or civil proceedings." Cambridge City Council (Licence No. 100019730) 2006.



Sheet: 73 of 109

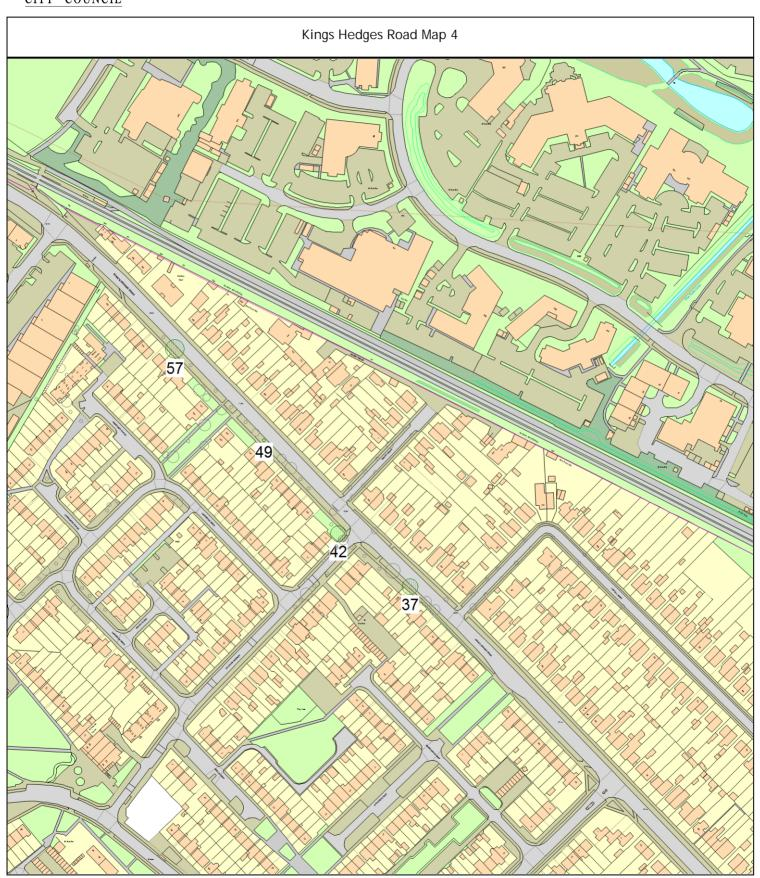


This map is reproduced from Ordnance Survey material with the permission of Her Majesty's Stationery Office (c) Crown copyright.

Unauthorised reproduction infringes Crown copyright and may lead to prosecution or civil proceedings." Cambridge City Council (Licence No. 100019730) 2006.



Sheet: 74 of 109

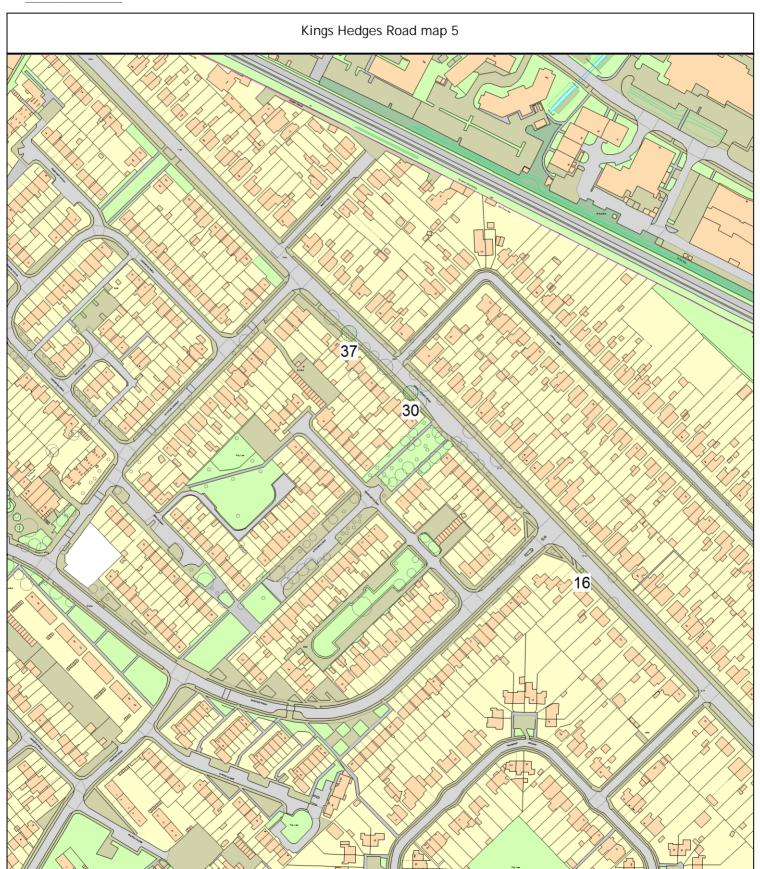


This map is reproduced from Ordnance Survey material with the permission of Her Majesty's Stationery Office (c) Crown copyright.

Unauthorised reproduction infringes Crown copyright and may lead to prosecution or civil proceedings." Cambridge City Council (Licence No. 100019730) 2006.



Sheet: 75 of 109

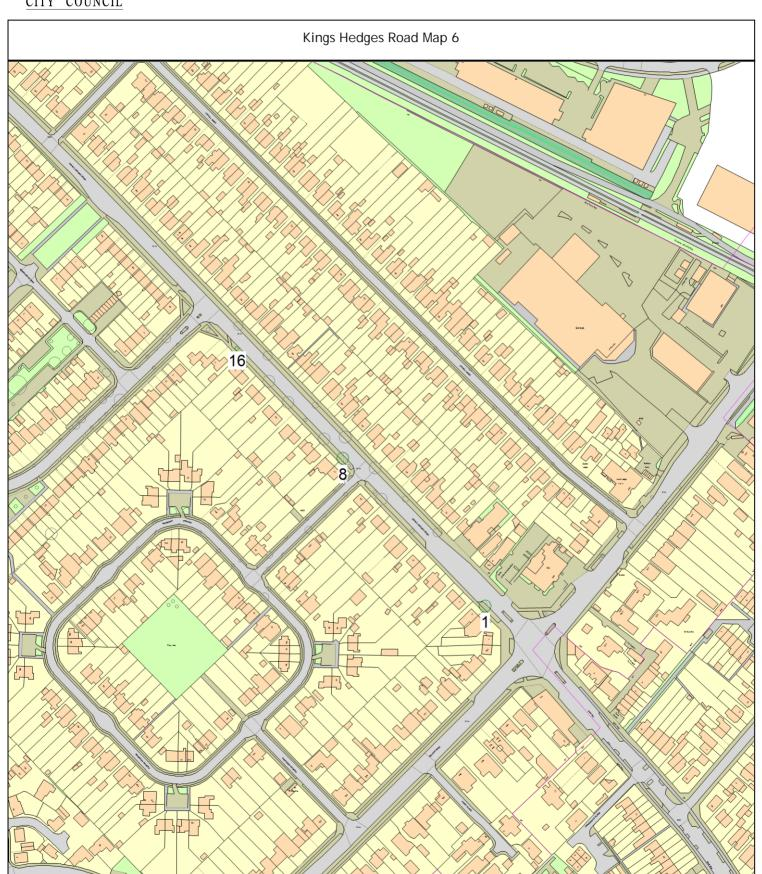


This map is reproduced from Ordnance Survey material with the permission of Her Majesty's Stationery Office (c) Crown copyright.

Unauthorised reproduction infringes Crown copyright and may lead to prosecution or civil proceedings." Cambridge City Council (Licence No. 100019730) 2006.



Sheet: 76 of 109

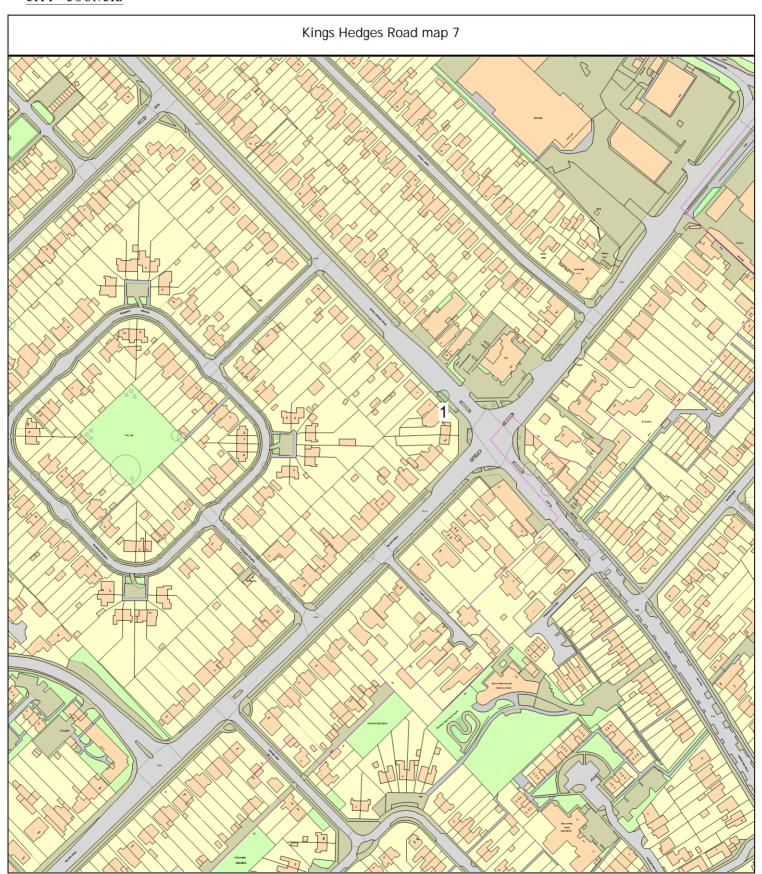


This map is reproduced from Ordnance Survey material with the permission of Her Majesty's Stationery Office (c) Crown copyright.

Unauthorised reproduction infringes Crown copyright and may lead to prosecution or civil proceedings." Cambridge City Council (Licence No. 100019730) 2006.



Sheet: 77 of 109

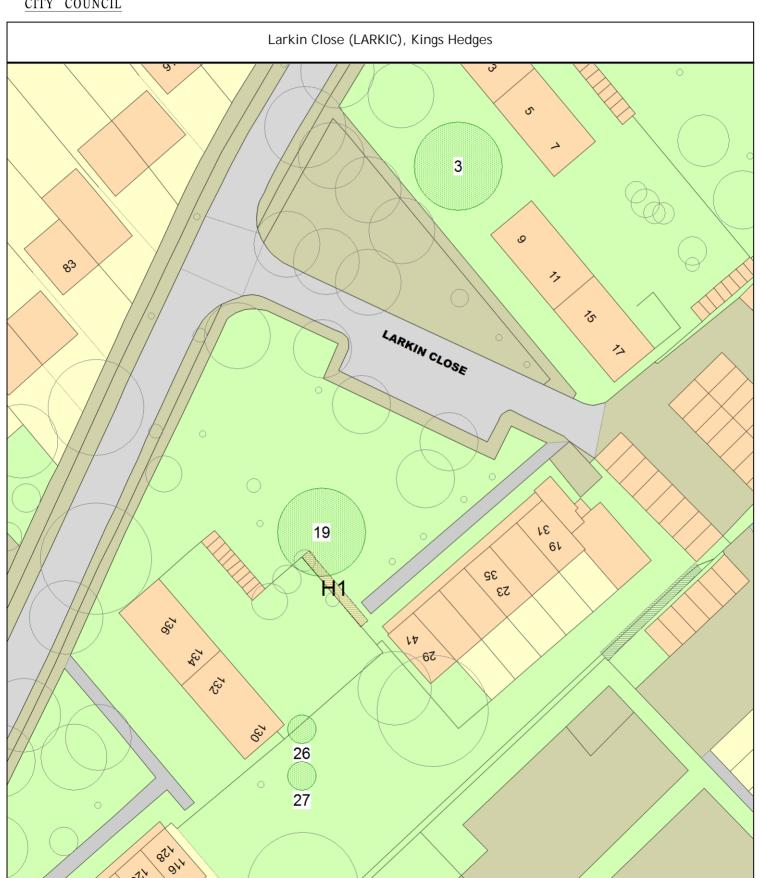


This map is reproduced from Ordnance Survey material with the permission of Her Majesty's Stationery Office (c) Crown copyright.

Unauthorised reproduction infringes Crown copyright and may lead to prosecution or civil proceedings." Cambridge City Council (Licence No. 100019730) 2006.



Sheet: 78 of 109



This map is reproduced from Ordnance Survey material with the permission of Her Majesty's Stationery Office (c) Crown copyright.

Unauthorised reproduction infringes Crown copyright and may lead to prosecution or civil proceedings." Cambridge City Council (Licence No. 100019730) 2006.



Sheet: 79 of 109



This map is reproduced from Ordnance Survey material with the permission of Her Majesty's Stationery Office (c) Crown copyright.

Unauthorised reproduction infringes Crown copyright and may lead to prosecution or civil proceedings." Cambridge City Council (Licence No. 100019730) 2006.



Sheet: 80 of 109



This map is reproduced from Ordnance Survey material with the permission of Her Majesty's Stationery Office (c) Crown copyright.

Unauthorised reproduction infringes Crown copyright and may lead to prosecution or civil proceedings." Cambridge City Council (Licence No. 100019730) 2006.



Sheet: 81 of 109

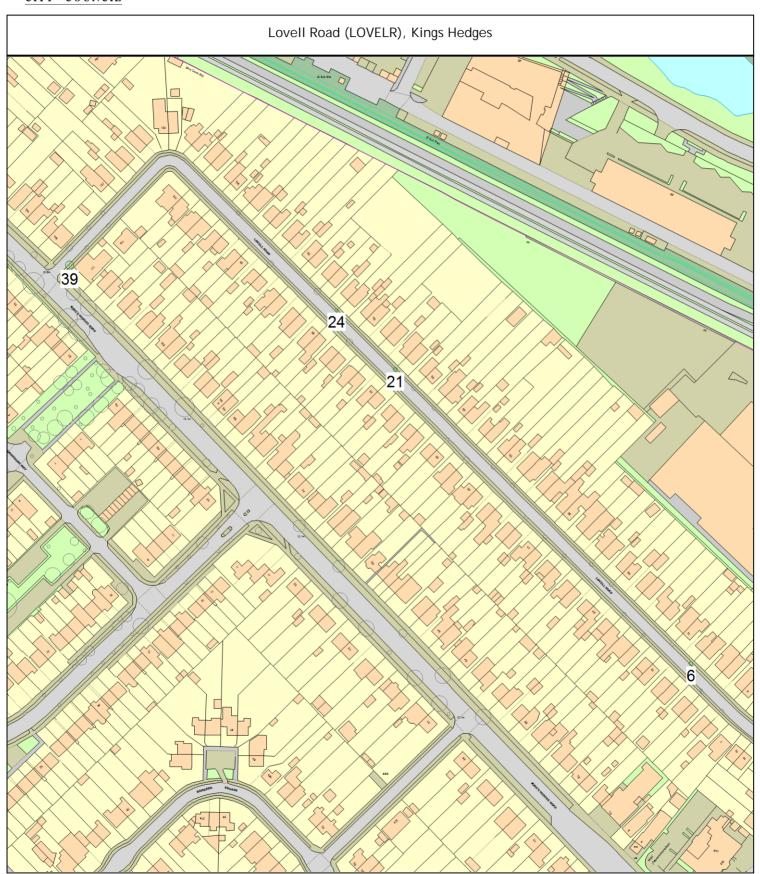


This map is reproduced from Ordnance Survey material with the permission of Her Majesty's Stationery Office (c) Crown copyright.

Unauthorised reproduction infringes Crown copyright and may lead to prosecution or civil proceedings." Cambridge City Council (Licence No. 100019730) 2006.



Sheet: 82 of 109



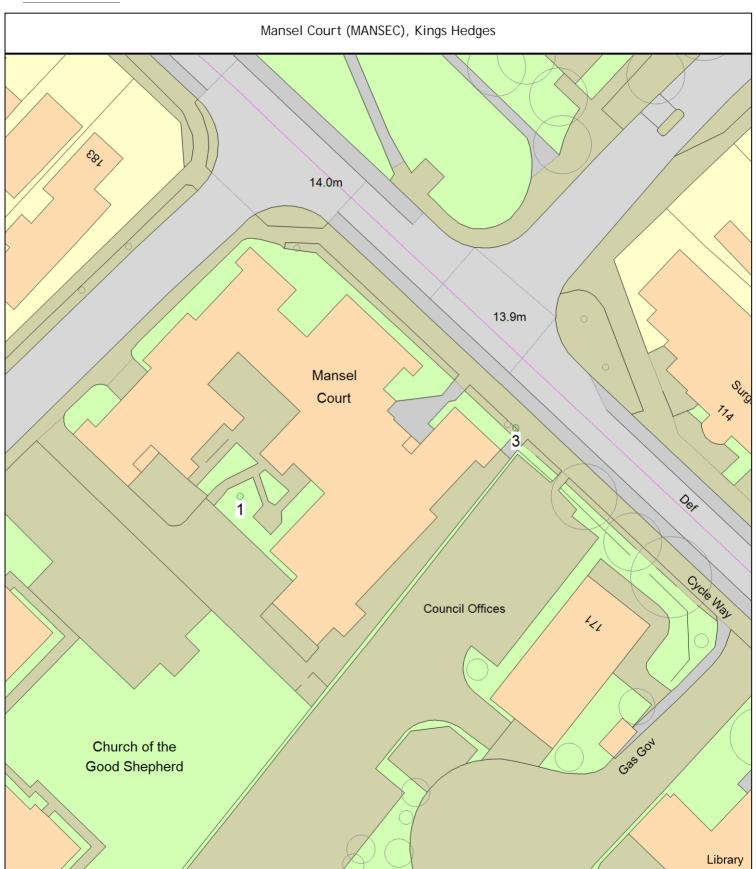
This map is reproduced from Ordnance Survey material with the permission of Her Majesty's Stationery Office (c) Crown copyright.

Unauthorised reproduction infringes Crown copyright and may lead to prosecution or civil proceedings." Cambridge City Council (Licence No. 100019730) 2006.



Sheet: 83 of 109

Item Ref: 01884



This map is reproduced from Ordnance Survey material with the permission of Her Majesty's Stationery Office (c) Crown copyright.

Unauthorised reproduction infringes Crown copyright and may lead to prosecution or civil proceedings." Cambridge City Council (Licence No. 100019730) 2006.



Sheet: 84 of 109

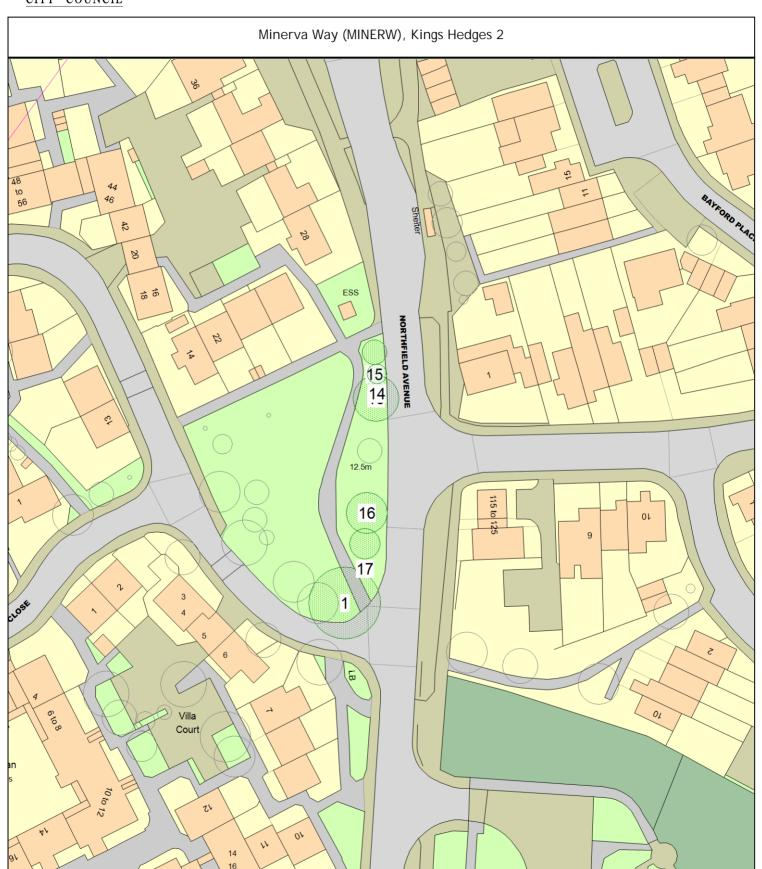


This map is reproduced from Ordnance Survey material with the permission of Her Majesty's Stationery Office (c) Crown copyright.

Unauthorised reproduction infringes Crown copyright and may lead to prosecution or civil proceedings." Cambridge City Council (Licence No. 100019730) 2006.



Sheet: 85 of 109



This map is reproduced from Ordnance Survey material with the permission of Her Majesty's Stationery Office (c) Crown copyright.

Unauthorised reproduction infringes Crown copyright and may lead to prosecution or civil proceedings." Cambridge City Council (Licence No. 100019730) 2006.



Sheet: 86 of 109



This map is reproduced from Ordnance Survey material with the permission of Her Majesty's Stationery Office (c) Crown copyright.

Unauthorised reproduction infringes Crown copyright and may lead to prosecution or civil proceedings." Cambridge City Council (Licence No. 100019730) 2006.



Sheet: 87 of 109



This map is reproduced from Ordnance Survey material with the permission of Her Majesty's Stationery Office (c) Crown copyright.

Unauthorised reproduction infringes Crown copyright and may lead to prosecution or civil proceedings." Cambridge City Council (Licence No. 100019730) 2006.



Sheet: 88 of 109

Item Ref: 01884

Northfield Avenue (NORTHA), Kings Hedges 43 31 24 33 22 20 5510

This map is reproduced from Ordnance Survey material with the permission of Her Majesty's Stationery Office (c) Crown copyright.

Unauthorised reproduction infringes Crown copyright and may lead to prosecution or civil proceedings." Cambridge City Council (Licence No. 100019730) 2006.



Sheet: 89 of 109

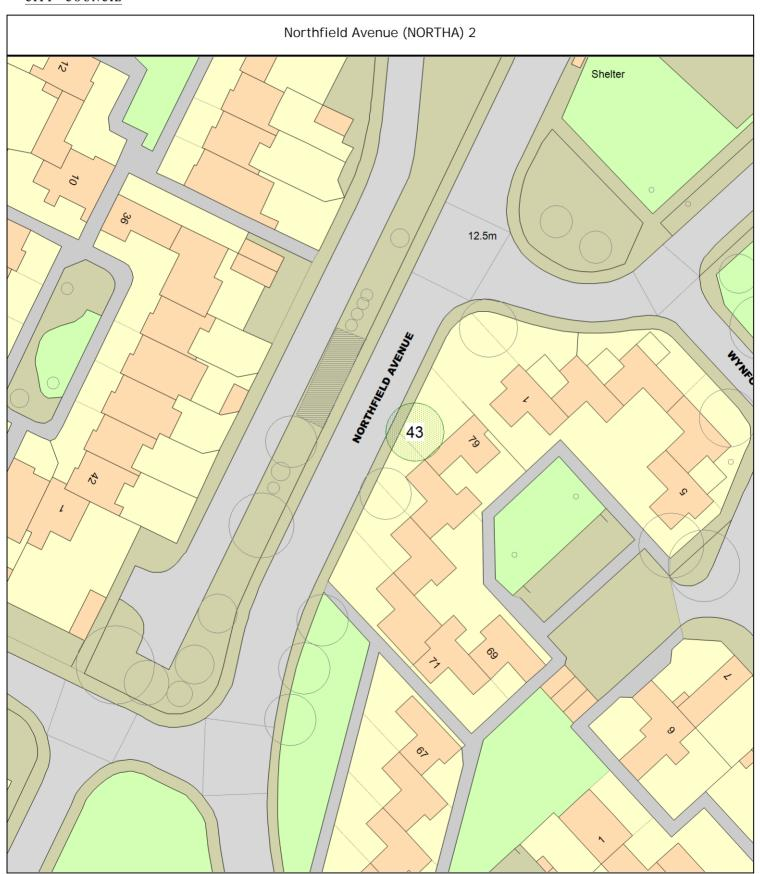


This map is reproduced from Ordnance Survey material with the permission of Her Majesty's Stationery Office (c) Crown copyright.

Unauthorised reproduction infringes Crown copyright and may lead to prosecution or civil proceedings." Cambridge City Council (Licence No. 100019730) 2006.



Sheet: 90 of 109

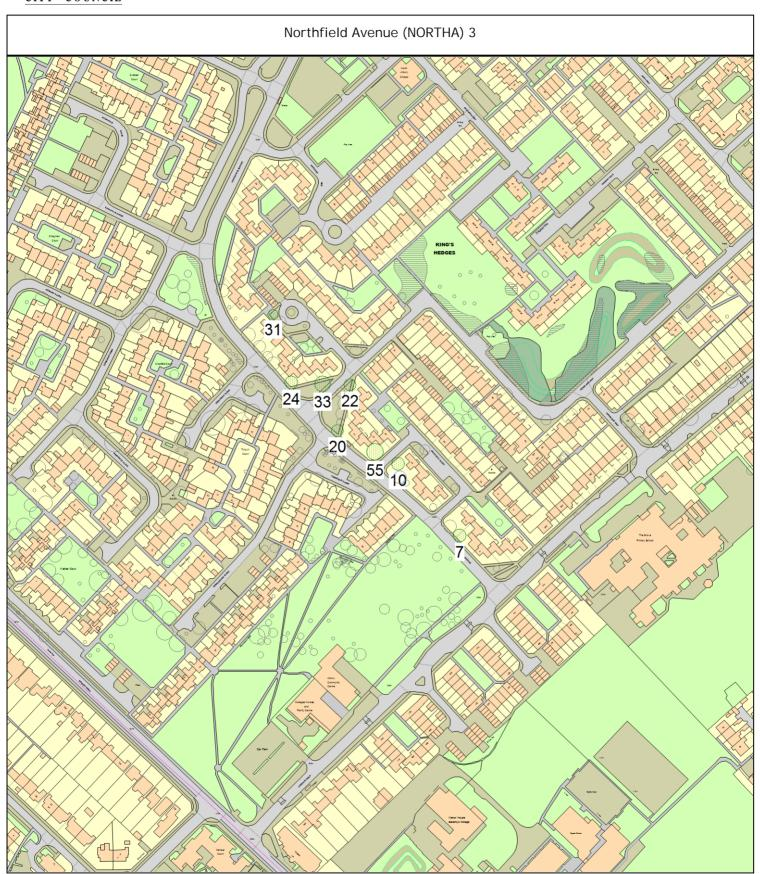


This map is reproduced from Ordnance Survey material with the permission of Her Majesty's Stationery Office (c) Crown copyright.

Unauthorised reproduction infringes Crown copyright and may lead to prosecution or civil proceedings." Cambridge City Council (Licence No. 100019730) 2006.



Sheet: 91 of 109



This map is reproduced from Ordnance Survey material with the permission of Her Majesty's Stationery Office (c) Crown copyright.

Unauthorised reproduction infringes Crown copyright and may lead to prosecution or civil proceedings." Cambridge City Council (Licence No. 100019730) 2006.



Sheet: 92 of 109



This map is reproduced from Ordnance Survey material with the permission of Her Majesty's Stationery Office (c) Crown copyright.

Unauthorised reproduction infringes Crown copyright and may lead to prosecution or civil proceedings." Cambridge City Council (Licence No. 100019730) 2006.



Sheet: 93 of 109



This map is reproduced from Ordnance Survey material with the permission of Her Majesty's Stationery Office (c) Crown copyright.

Unauthorised reproduction infringes Crown copyright and may lead to prosecution or civil proceedings." Cambridge City Council (Licence No. 100019730) 2006.



Sheet: 94 of 109

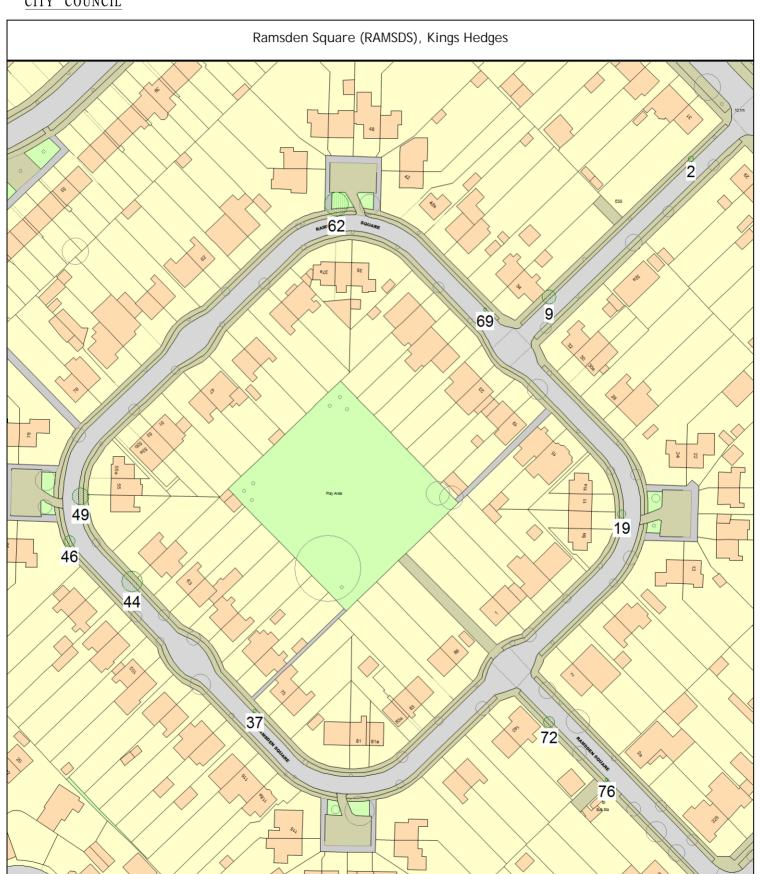


This map is reproduced from Ordnance Survey material with the permission of Her Majesty's Stationery Office (c) Crown copyright.

Unauthorised reproduction infringes Crown copyright and may lead to prosecution or civil proceedings." Cambridge City Council (Licence No. 100019730) 2006.



Sheet: 95 of 109



This map is reproduced from Ordnance Survey material with the permission of Her Majesty's Stationery Office (c) Crown copyright.

Unauthorised reproduction infringes Crown copyright and may lead to prosecution or civil proceedings." Cambridge City Council (Licence No. 100019730) 2006.



Sheet: 96 of 109



This map is reproduced from Ordnance Survey material with the permission of Her Majesty's Stationery Office (c) Crown copyright.

Unauthorised reproduction infringes Crown copyright and may lead to prosecution or civil proceedings." Cambridge City Council (Licence No. 100019730) 2006.



Sheet: 97 of 109



This map is reproduced from Ordnance Survey material with the permission of Her Majesty's Stationery Office (c) Crown copyright.

Unauthorised reproduction infringes Crown copyright and may lead to prosecution or civil proceedings." Cambridge City Council (Licence No. 100019730) 2006.



Sheet: 98 of 109



This map is reproduced from Ordnance Survey material with the permission of Her Majesty's Stationery Office (c) Crown copyright.

Unauthorised reproduction infringes Crown copyright and may lead to prosecution or civil proceedings." Cambridge City Council (Licence No. 100019730) 2006.



Sheet: 99 of 109



This map is reproduced from Ordnance Survey material with the permission of Her Majesty's Stationery Office (c) Crown copyright.

Unauthorised reproduction infringes Crown copyright and may lead to prosecution or civil proceedings." Cambridge City Council (Licence No. 100019730) 2006.



Sheet: 100 of 109



This map is reproduced from Ordnance Survey material with the permission of Her Majesty's Stationery Office (c) Crown copyright.

Unauthorised reproduction infringes Crown copyright and may lead to prosecution or civil proceedings." Cambridge City Council (Licence No. 100019730) 2006.



Sheet: 101 of 109



This map is reproduced from Ordnance Survey material with the permission of Her Majesty's Stationery Office (c) Crown copyright.

Unauthorised reproduction infringes Crown copyright and may lead to prosecution or civil proceedings." Cambridge City Council (Licence No. 100019730) 2006.



Sheet: 102 of 109



This map is reproduced from Ordnance Survey material with the permission of Her Majesty's Stationery Office (c) Crown copyright.

Unauthorised reproduction infringes Crown copyright and may lead to prosecution or civil proceedings." Cambridge City Council (Licence No. 100019730) 2006.



Sheet: 103 of 109

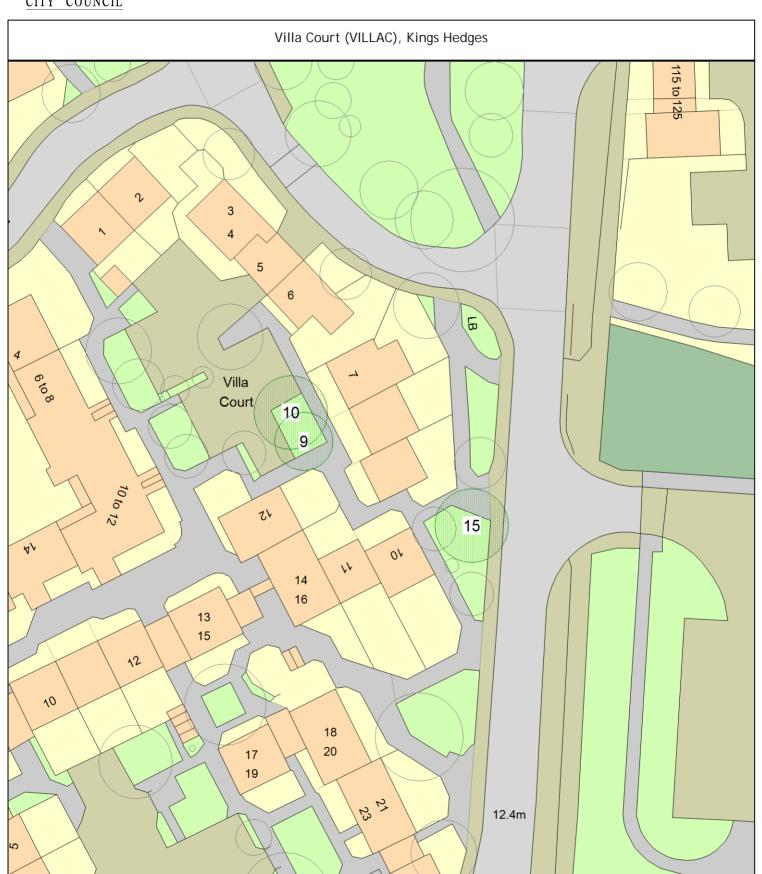


This map is reproduced from Ordnance Survey material with the permission of Her Majesty's Stationery Office (c) Crown copyright.

Unauthorised reproduction infringes Crown copyright and may lead to prosecution or civil proceedings." Cambridge City Council (Licence No. 100019730) 2006.



Sheet: 104 of 109



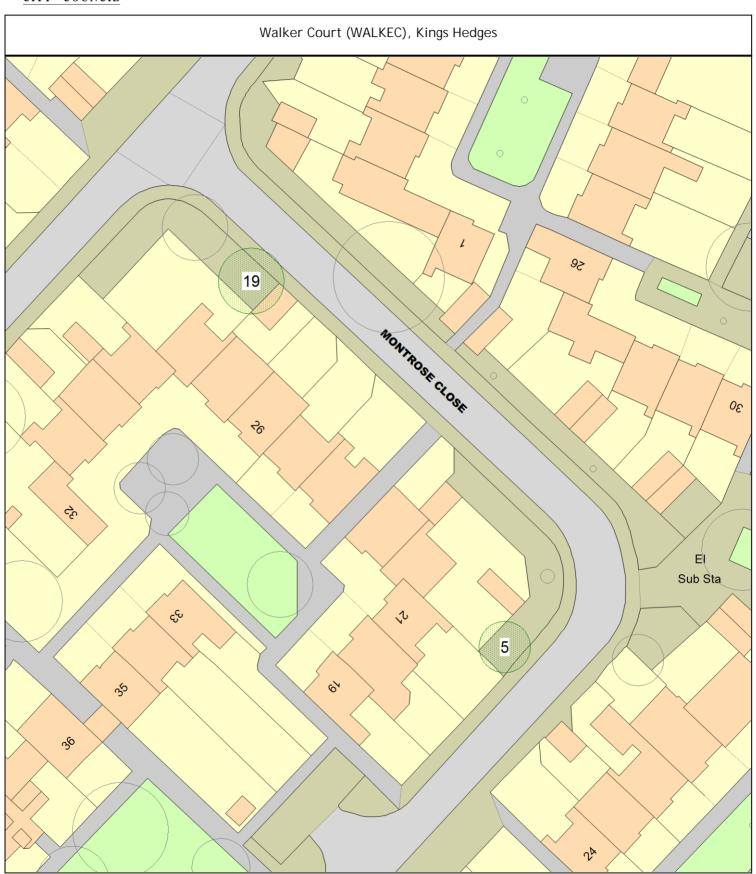
This map is reproduced from Ordnance Survey material with the permission of Her Majesty's Stationery Office (c) Crown copyright.

Unauthorised reproduction infringes Crown copyright and may lead to prosecution or civil proceedings." Cambridge City Council (Licence No. 100019730) 2006.



Sheet: 105 of 109

Item Ref: 01884

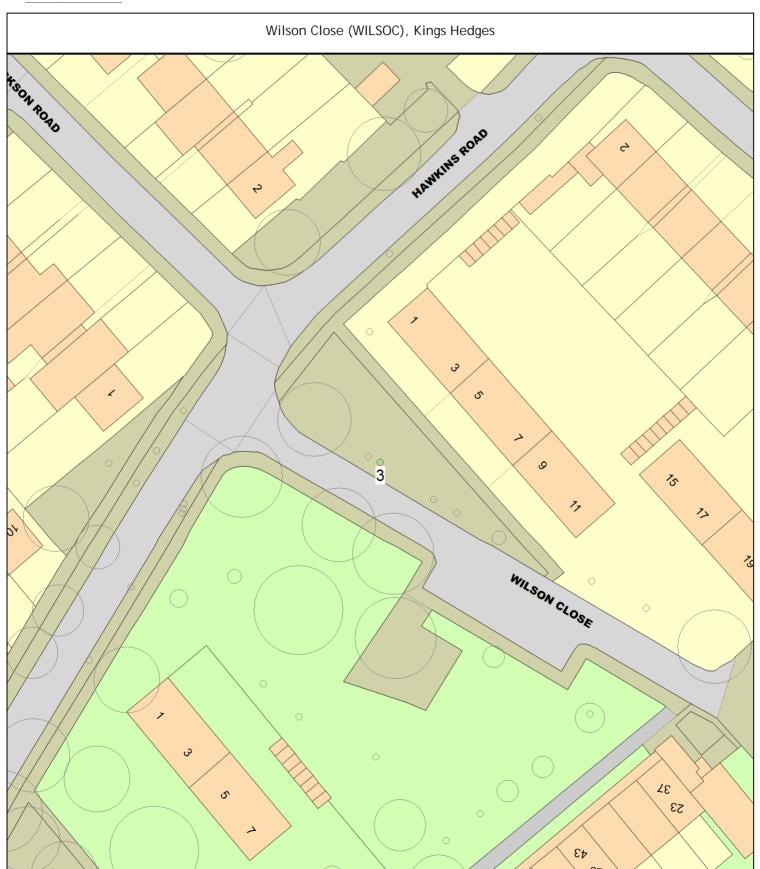


This map is reproduced from Ordnance Survey material with the permission of Her Majesty's Stationery Office (c) Crown copyright.

Unauthorised reproduction infringes Crown copyright and may lead to prosecution or civil proceedings." Cambridge City Council (Licence No. 100019730) 2006.



Sheet: 106 of 109



This map is reproduced from Ordnance Survey material with the permission of Her Majesty's Stationery Office (c) Crown copyright.

Unauthorised reproduction infringes Crown copyright and may lead to prosecution or civil proceedings." Cambridge City Council (Licence No. 100019730) 2006.



Sheet: 107 of 109



This map is reproduced from Ordnance Survey material with the permission of Her Majesty's Stationery Office (c) Crown copyright.

Unauthorised reproduction infringes Crown copyright and may lead to prosecution or civil proceedings." Cambridge City Council (Licence No. 100019730) 2006.



Sheet: 108 of 109

Item Ref: 01884

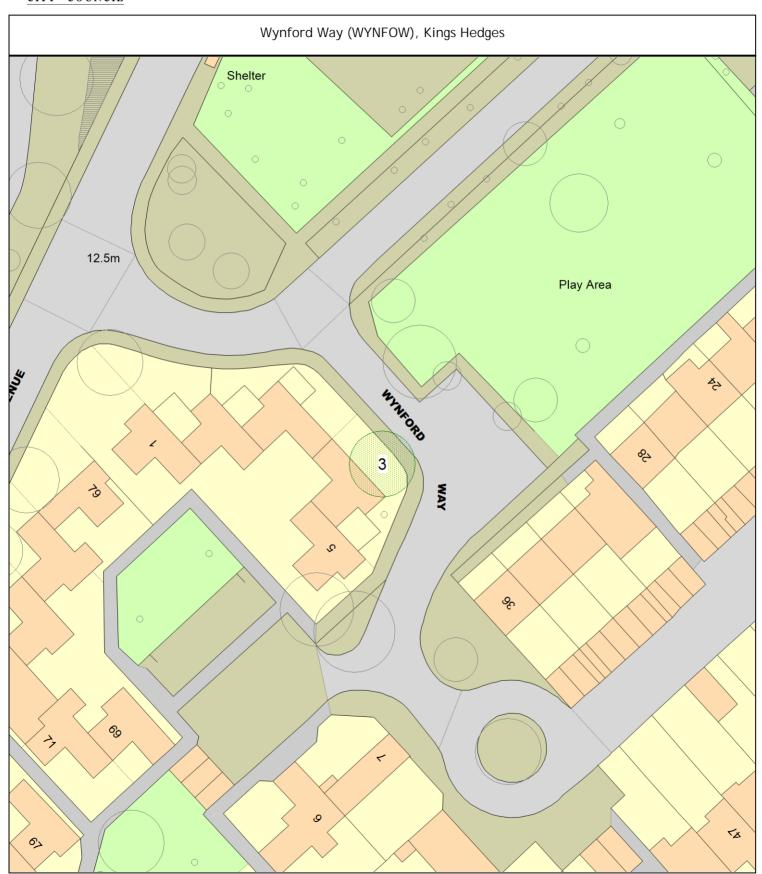


This map is reproduced from Ordnance Survey material with the permission of Her Majesty's Stationery Office (c) Crown copyright.

Unauthorised reproduction infringes Crown copyright and may lead to prosecution or civil proceedings." Cambridge City Council (Licence No. 100019730) 2006.



Sheet: 109 of 109



This map is reproduced from Ordnance Survey material with the permission of Her Majesty's Stationery Office (c) Crown copyright.

Unauthorised reproduction infringes Crown copyright and may lead to prosecution or civil proceedings." Cambridge City Council (Licence No. 100019730) 2006.