

PLANNED TREE MAINTENANCE

| Tree Works Notification | | | Created | l By: | | |
|---|----------------|---------------------------|-----------|--------|------------|---|
| Public CONSULTATION | | | Date: | | | |
| Tree Works reference number and schedule title | | | | | | |
| Wards included | within pla | anned works: | | | | |
| Abbey | | East Chestertor | n | Oue | en Ediths | |
| Arbury | | Kings Hedges | 1 | Rom | | |
| Castle | | Market | | | pington | |
| Cherry Hinton | | Newnham | | | Chesterton | |
| Coleridge | | Petersfield | | | | |
| Within following Highways | | Housing | | Parks | | |
| Size of schedule | - based | | ees inclu | ıded v | witihin: | 1 |
| Small | | Medium (11 - 50 trees) | | Large | | |
| (< 10 trees) (11 - 50 trees) (> 50 trees) Brief description of the works | | | | | | |
| | | | | | | |
| | | | | | | |
| | | | | | | |
| | | | | | | |
| | | | | | | |
| | | | | | | |
| | | | | | | |
| | | | | | | |



I refer you to Policy GM7 of the Cambridge City Council Citywide Tree Strategy 2016-2026 Part 2:

POLICY GM7: The Council will consult residents and stakeholders regarding the following

kinds of work on Council owned land:

- 1. Tree management plans.
- 2. New tree planting locations.
- 3. Replacement plantings that will impact the character of an area.

Ward councillors are asked to comment first and offered ten days to respond. Publication of the planting positions or new species on the Council website will follow and be identified for public consultation. Housing, Highways, and Parks managers will then be notified to communicate to various stakeholder groups. The groups have ten days to respond and must supply their names and addresses.

I refer you to Policy GM6 of the Cambridge City Council Citywide Tree Strategy 2016-2026 Part 2:

"The relevant Executive Councillor will determine all unresolved objections to tree work subject to public scrutiny."

If you wish to make a comment about any of the works proposed, please submit them via this link: <u>Comment on a tree work schedule</u>. All unresolved objections to tree work subject to public scrutiny will be determined by the relevant Executive Councillor.

1805 Index

Streets

| Site | Count |
|----------------------------|-------|
| Almoners Avenue | 1 |
| Alpha Terrace | 1 |
| Babraham Road | 9 |
| Beaumont Crescent | 1 |
| Beaumont Road | 4 |
| Bowers Croft | 1 |
| Brampton Road | 1 |
| Broxbourne Close | 1 |
| Cavendish Avenue | 2 |
| Cherry Hinton Road | 3 |
| Coe Fen North | 1 |
| Corrie Road | 2 |
| Ditton Lane | 1 |
| Drayton Close | 1 |
| Drayton Road | 1 |
| East Road Flats | 18 |
| Foster Road | 1 |
| Gilbert Road | 1 |
| Godwin Close | 1 |
| Godwin Way | 2 |
| Gough Way | 1 |
| Great St Mary's Church | 2 |
| Greenlands | 1 |
| Greystoke Court | 1 |
| Gunhild Court | 1 |
| Gunhild Way | 1 |
| High Street, Cherry Hinton | 1 |
| Hills Road | 1 |
| Hinton Avenue | 1 |
| Holbrook Road | 2 |
| Holy Trinity Church | 3 |
| Howard Road | 3 |
| Hulatt Road | 1 |
| Jesus Green | 14 |
| Kelsey Crescent | 4 |
| Leete Road | 2 |
| Lucerne Close | 1 |
| Malletts Road | 1 |
| Midsummer Common | 2 |
| Mill End Road | 2 |
| Mill Road Cemetery | 2 |
| Mount Pleasant | 1 |
| Mowbray Road | 3 |
| New Square | 1 |
| Overhill Close | 1 |
| Paradise Nature Reserve | 1 |

| Pen Close | 1 |
|-------------------------|-----|
| Penarth Place Play Area | 1 |
| Pepys Court | 2 |
| Petersfield | 1 |
| Queens Meadow | 1 |
| Sherbourne Close | 2 |
| Sherlock Road | 2 |
| Spalding Way | 2 |
| St Bedes Crescent | 2 |
| St Matthews Street | 2 |
| Stretten Avenue | 1 |
| Sunmead Walk | 3 |
| Teversham Drift | 2 |
| Tilyard Way | 2 |
| Victoria Avenue | 3 |
| Walpole Road | 1 |
| Warren Road | 1 |
| Wavell Way | 2 |
| Wenvoe Close | 2 |
| Wingate Way | 1 |
| Woodlark Road | 1 |
| Wulfstan Way | 2 |
| Owlstone Road | 1 |
| Grand Total | 145 |

Ward

| Location | Count |
|--------------------|-------|
| Abbey | 4 |
| Arbury | 4 |
| Castle | 4 |
| Cherry Hinton | 30 |
| Coleridge | 3 |
| East Chesterton | 5 |
| Market | 26 |
| Newnham | 3 |
| Petersfield | 23 |
| Queen Ediths | 37 |
| Romsey | 1 |
| Trumpington | 4 |
| (blank) | 1 |
| Grand Total | 145 |

Species

| Species | Total |
|---|-------|
| Acer campestre | 9 |
| Acer campestre 'Elsrijk' | 5 |
| Acer davidii | 1 |
| Acer saccharinum 'Lacinatum | |
| Wieri' | 1 |
| Acer x freemanii 'Autumn Blaze' | 9 |
| Aesculus hippocastanum | |
| 'Baumanii' | 1 |
| Alnus cordata | 1 |
| Alnus incana 'Aurea' | 3 |
| Amelanchier canadensis | 4 |
| Betula albosinensis 'Fascination' | 8 |
| Betula nigra 'Heritage' | 2 |
| Betula papyrifera | 2 |
| Betula pendula | 2 |
| Betula utilis var. jacquemontii | 3 |
| Carpinus betulus | 2 |
| Carpinus betulus 'Fastigiata' | 1 |
| Catalpa bignonioides | 1 |
| Crataegus monogyna | 1 |
| Crataegus x lavallei | 1 |
| Davidia involucrata | 1 |
| Fagus sylvatica 'Dawyk Gold' | 3 |
| Ilex aquifolium | 2 |
| Juglans nigra | 2 |
| Koelreuteria paniculata | 1 |
| Liquidambar styraciflua | |
| 'Worplesdon' | 3 |
| Liriodendron tulipifera | 1 |
| Magnolia 'Galaxy' | 1 |
| Malus baccata 'Street Parade' | 3 |
| Malus 'Evereste' | 2 |
| Malus trilobata | 6 |
| Malus x zumi 'Golden Hornet' | 1 |
| Metasequoia glyptostroboides | 2 |
| Morus 'Illonois Everbearing' | 1 |
| Ostrya carpinifolia | 1 |
| Parrotia persica 'Vanessa' | 1 |
| Picea pungens 'Eric Frahm' | 1 |
| Pinus nigra 'Green Tower' | 1 |
| Prunus avium | 1 |
| Prunus avium 'Landscape Bloom' | 2 |
| Prunus avium 'Plena' | 1 |
| Prunus 'Pandora' | 8 |
| Prunus sargentii | 2 |
| Prunus sargentii Prunus serrulata 'Sunset | |
| Boulevard' | 4 |
| Prunus 'Trailblazer' | 1 |
| Prunus 'Ukon' | 4 |
| Prunus 'Umineko' | 2 |
| TIMING CHILIERU | |

| Pyrus calleryana 'Chanticleer' | 11 |
|-----------------------------------|-----|
| Pyrus salicifolia | 1 |
| Quercus cerris | 2 |
| Quercus palustris | 1 |
| Salix alba | 2 |
| Sorbus aria | 1 |
| Sorbus aria 'Majestica' | 2 |
| Sorbus torminalis | 2 |
| Sorbus x thuringiaca 'Fastigiata' | 1 |
| Tilia cordata 'Greenspire' | 2 |
| Tilia cordata 'Roelvo' | 3 |
| Zelkova serrata 'Green Vase' | 1 |
| Tilia cordata | 1 |
| Grand Total | 145 |



ARBORICULTURAL WORKS ORDER

Sheet: 1 of 85

01805

Site Instruction

Location:

PLA Main planting batch 2 - CITYWIDE

Order no/ref:

Contract/Client Ref:

Item created: 14 February 2022

Priority of works:

Start on/after:

Complete by: 31 March 2022

Site type:

Tree/Item code

Species/Work required

Quantity

Item Ref:

Almoners Avenue (ALMONA), Queen Ediths

SgI/4 (320012) Prunus (Flowering Cherry) (Prunus 'Pandora') s/o 96 Queen Ediths Way

GRUB Remove newly planted tree, take away any tree stakes and fill any 1 tree

holes with topsoil

PLA Planting specification A (Single stake)

1 tree

Alpha Terrace (ALPHAT), Trumpington

Sgl/3 (380008) Prunus (Japanese Cherry Cv.) (Prunus serrulata 'Sunset Boulevard') Opposite 76

Alpha Terrace

PLB Planting specification B (Double stake)

1 tree

[Trees for Streets] Sponsorship request #1633013860XDNWG

Babraham Road (BABRAR), Queen Ediths

Sgl/1.1 (320402) Hornbeam (Common) (Carpinus betulus) Opposite 4 a Babraham Rd

PLB Planting specification B (Double stake)

1 tree

[Trees for Streets] Sponsorship request #1628702724V4MGA

Sgl/3 (320408) Birch (Silver) (Betula pendula) opp 15

PLC Planting specification C (Triple stake)

1 tree

SgI/7 (320420) Maple (Field) (Acer campestre) opp 21

PLB Planting specification B (Double stake)

1 tree

Sgl/9 (320428) Maple (Field) (Acer campestre) opp 25

PLB Planting specification B (Double stake)

1 tree

Sgl/11 (320436) Maple (Field) (Acer campestre) opp 27

PLB Planting specification B (Double stake)

1 tree



ARBORICULTURAL WORKS ORDER

Sheet: 2 of 85
Site Instruction

| Tree/Item code Species/Work required | Quantity |
|--|----------|
| Sgl/12 (320440) Maple (Field) (Acer campestre) opp 27/29 PLB Planting specification B (Double stake) | 1 tree |
| SgI/13 (320444) Maple (Field) (Acer campestre) opp 29 PLB Planting specification B (Double stake) | 1 tree |
| SgI/17 (320448) Maple (Field) (Acer campestre) opp LP11 PLB Planting specification B (Double stake) | 1 tree |
| Sgl/29 (320480) Birch (Silver) (Betula pendula) opp Newbury Farm PLB Planting specification B (Double stake) | 1 tree |
| Beaumont Crescent (BEAUMC), Queen Ediths Sgl/18 (320804) Sweet Gum Cv. (Cultivar) (Liquidambar styraciflua 'Worplesdon') o/s 3 PLA Planting specification A (Single stake) | 1 tree |
| Beaumont Road (BEAUMR), Queen Ediths | |
| Sgl/20 (321102) Apple (Three Lobed Crab) (Malus trilobata) o/s 64/66 PLA Planting specification A (Single stake) | 1 tree |
| Sgl/27 (321190) Apple (Three Lobed Crab) (Malus trilobata) o/s 62/60 PLA Planting specification A (Single stake) | 1 tree |
| Sgl/31 (321116) Apple (Three Lobed Crab) (Malus trilobata) o/s 57 PLB Planting specification B (Double stake) | 1 tree |
| Sgl/38 (321136) Apple (Three Lobed Crab) (Malus trilobata) o/s 44 PLB Planting specification B (Double stake) | 1 tree |
| Bowers Croft (BOWERC), Queen Ediths | |
| Sgl/11 (321640) Birch (Paper) (Betula papyrifera) grass o/s 1 PLB Planting specification B (Double stake) [Trees for Streets] Sponsorship request #1629028847AQ2KQ | 1 tree |



ARBORICULTURAL WORKS ORDER

Sheet: 3 of 85

Site Instruction

Item Ref: 01805

Tree/Item code Species/Work required Quantity

Brampton Road (BRAMPR), Romsey

Sgl/56 (366996) Pear (Callery Cv.) (Pyrus calleryana 'Chanticleer') Adjacent to 19 Fairfax Rd
PLA Planting specification A (Single stake) 1 tree

Ref [Trees for Streets] Sponsorship request #1636727861PCYVM

Broxbourne Close (BROXBC), Cherry Hinton

Sgl/1 (147332) Apple (Crab Cv.) (Malus x zumi 'Golden Hornet') s/o 46 Kelsey Crsct PLB Planting specification B (Double stake)

1 tree

Cavendish Avenue (CAVENA), Queen Ediths

Sgl/1 (321800) Prunus (Wild Cherry) (Prunus avium) o/s 32a PLB Planting specification B (Double stake)

1 tree

Sgl/14 (321917) Beech (Fastigiate) (Fagus sylvatica 'Dawyk Gold') o/s 12

PLB Planting specification B (Double stake)

1 tree

Cherry Hinton Road (CHERRI), Cherry Hinton

SgI/12 (141248) Maple (Field) (Acer campestre) r/o 6 Firars Close

PLB Planting specification B (Double stake)

1 tree

Sql/91 (141328) Maple (Field) (Acer campestre) r/o 6 Firars Close

PLB Planting specification B (Double stake)

1 tree

Sql/92 (141332) Maple (Field) (Acer campestre) r/o 6 Firars Close

PLB Planting specification B (Double stake)

1 tree

Coe Fen North (COEFN), Market

SgI/38 (660200) Willow (White) (Salix alba)

PLA Planting specification A (Single stake)

1 tree

RE: [Trees for Streets] Sponsorship request #1636181407UXOZX



Cambridge CC ARBORICULTURAL WORKS ORDER

Sheet: 4 of 85

01805

Site Instruction

| Tree/Item code | Species/Work required | Quantity |
|--------------------------------|---|----------|
| Corrie Road (CORRIR |), Coleridge | |
| SgI/15 (182040) PLA Plantir | Pear (Callery Cv.) (Pyrus calleryana 'Chanticleer') o/s 22-24 ng specification A (Single stake) | 1 tree |
| [Trees for Stree | ts] Sponsorship request #1636624893AKTC2 | |
| | Maple (Field Cv.) (Acer campestre 'Elsrijk') ng specification B (Double stake) ets] Sponsorship request #1635693374YZV70 | 1 tree |
| - | | |
| Ditton Lane (DITTOL |), Abbey | |
| | Lime (Small Leaved Cv.) (Tilia cordata 'Roelvo') re newly planted tree, take away any tree stakes and fill any with topsoil | 1 tree |
| | ng specification A (Single stake) | 1 tree |
| Drayton Close (DRAY | TC), Cherry Hinton | |
| SgI/6 (143420) PLB Plantir | Prunus (Flowering Cherry) (Prunus avium 'Landscape Bloom') o/s 19 ng specification B (Double stake) | 1 tree |
| Drayton Road (DRAY | TR), Cherry Hinton | |
| SgI/30 (143720) PLB Plantir | Prunus (Wild Cherry Cv.) (Prunus avium 'Plena') ng specification B (Double stake) | 1 tree |
| [Trees for Stree | ts] Sponsorship request #1635511371ARPTS | |
| Foster Road (FOSTER | R), Trumpington | |
| SgI/1 (383400) PLA Plantir | Maple (Field Cv.) (Acer campestre 'Elsrijk') opp 183/185 ng specification A (Single stake) | 1 tree |



ARBORICULTURAL WORKS ORDER

Sheet: 5 of 85
Site Instruction

| Tree/Item code Species/Work required | Quantity |
|--|----------|
| | |
| Gilbert Road (GILBER), Arbury | |
| Sgl/11 (086240) Maple (Field Cv.) (Acer campestre 'Elsrijk') o/s 169 GRUB Remove newly planted tree, take away any tree stakes and fill any holes with topsoil | 1 tree |
| PLA Planting specification A (Single stake) | 1 tree |
| Godwin Close (GODWIC), Queen Ediths | |
| Sgl/12 (323836) Apple (Siberian Crab Cv.) (Malus baccata 'Street Parade') o/s 26 PLB Planting specification B (Double stake) | 1 tree |
| Godwin Way (GODWIW), Queen Ediths | |
| SgI/41 (324076) Prunus (Flowering Cherry) (Prunus 'Pandora') opp 29 PLC Planting specification C (Triple stake) | 1 tree |
| SgI/58 (324012) Prunus (Flowering Cherry) (Prunus 'Pandora') o/s 8 PLC Planting specification C (Triple stake) | 1 tree |
| Gough Way (GOUGHW), Newnham | |
| Sgl/40 (281964) Birch (River Cv.) (Betula nigra 'Heritage') o/s 25 GRUB Remove newly planted tree, take away any tree stakes and fill any holes with topsoil | 1 tree |
| PLA Planting specification A (Single stake) | 1 tree |
| Great St Mary's Church (GREATT), Market | |
| Sgl/9 (516232) Holly (Common) (Ilex aquifolium) PLB Planting specification B (Double stake) | 1 tree |
| Sgl/10 (516236) Pear (Willow-Leaved) (Pyrus salicifolia) PLB Planting specification B (Double stake) | 1 tree |



Sheet: 6 of 85

ARBORICULTURAL WORKS ORDER Site Instruction

Item Ref: 01805

Tree/Item code Species/Work required Quantity Greenlands (GREENL), Queen Ediths SgI/7 (324424) Prunus (Flowering Cherry) (Prunus 'Pandora') s/o 17 PLC Planting specification C (Triple stake) 1 tree Greystoke Court (GREYSC), Cherry Hinton Birch (Chinese Red Barked) (Betula albosinensis 'Fascination') car park SgI/14 (145248) GRUB Remove newly planted tree, take away any tree stakes and fill any 1 tree holes with topsoil PLA Planting specification A (Single stake) 1 tree Gunhild Court (GUNHID), Queen Ediths SgI/11 (325032) Maple (Field Cv.) (Acer campestre 'Elsrijk') r/o 4/5 GRUB Remove newly planted tree, take away any tree stakes and fill any 1 tree holes with topsoil PLC Planting specification C (Triple stake) 1 tree Gunhild Way (GUNHIW), Queen Ediths SgI/23 (325292) Prunus (Flowering Cherry) (Prunus 'Pandora') o/s 54/56 PLB Planting specification B (Double stake) 1 tree High Street, Cherry Hinton (HIGHSV), Cherry Hinton Prunus (Sargent's Cherry) (Prunus sargentii) o/s 167 SqI/37 (146528) GRUB Remove newly planted tree, take away any tree stakes and fill any 1 tree holes with topsoil PLA Planting specification A (Single stake) 1 tree

Hills Road (HILLSR), Queen Ediths

Sgl/6 (326056) Birch (River Cv.) (Betula nigra 'Heritage') roundabout PLC Planting specification C (Triple stake)

1 tree



ARBORICULTURAL WORKS ORDER

Sheet: 7 of 85
Site Instruction

| Tree/Item code | Species/Work required | Quantity |
|-------------------------------|--|----------|
| | | |
| Hinton Avenue (HIN | TOA), Queen Ediths | |
| SgI/7 (326416) PLB Planti | Birch (Chinese Red Barked) (Betula albosinensis 'Fascination') o/s 5 ing specification B (Double stake) | 1 tree |
| Holbrook Road (HOL | LBRR), Queen Ediths | |
| | Beech (Fastigiate) (Fagus sylvatica 'Dawyk Gold') o/s 78 ve newly planted tree, take away any tree stakes and fill any with topsoil | 1 tree |
| | ing specification B (Double stake) | 1 tree |
| SgI/36 (326880) PLB Planti | Beech (Fastigiate) (Fagus sylvatica 'Dawyk Gold') o/s 1/3 ing specification B (Double stake) | 1 tree |
| Holy Trinity Church | (HOLYTS), Market | |
| SgI/2 (519032) PLB Planti | Holly (J.C. van Tol) (Ilex aquifolium J.C. van Tol) Plant in Shrub beding specification B (Double stake) | 1 tree |
| SgI/3 (519036) PLC Planti | Davidia (Handkerchief Tree) (Davidia involucrata) ing specification C (Triple stake) | 1 tree |
| SgI/5 (519024) PLC Planti | Prunus (Japanese Cherry Cv.) (Prunus serrulata 'Sunset Boulevard') ing specification C (Triple stake) | 1 tree |
| Howard Road (HOW. | ARR), Abbey | |
| SgI/4 (015008) PLB Planti | Sorbus (Wild Service Tree) (Sorbus torminalis) o/s churching specification B (Double stake) | 1 tree |
| | Hornbeam (Fastigiate) (Carpinus betulus 'Fastigiata') o/s 91/93 ve newly planted tree, take away any tree stakes and fill any with topsoil | 1 tree |
| | ng specification A (Single stake) | 1 tree |



ARBORICULTURAL WORKS ORDER

Sheet: 8 of 85
Site Instruction

| Tree/Item code Species/Work required | Quantity |
|---|----------|
| Sgl/106 (015340) Birch (Paper) (Betula papyrifera) o/s 112 GRUB Remove newly planted tree, take away any tree stakes and fill any | 1 tree |
| holes with topsoil PLA Planting specification A (Single stake) | 1 tree |
| Hulatt Road (HULATR), Queen Ediths | |
| Sgl/22 (327252) Prunus (Sargent's Cherry) (Prunus sargentii) opp 40 GRUB Remove newly planted tree, take away any tree stakes and fill any holes with topsoil | 1 tree |
| PLB Planting specification B (Double stake) | 1 tree |
| Jesus Green (JESUSI), Market | |
| Sgl/257 (547204) Maple (Freeman Cv.) (Acer x freemanii 'Autumn Blaze') PLB Planting specification B (Double stake) | 1 tree |
| [Trees for Streets] Sponsorship request #1633451927E8XQR | |
| Sgl/258 (547208) Maple (Freeman Cv.) (Acer x freemanii 'Autumn Blaze') PLB Planting specification B (Double stake) | 1 tree |
| [Trees for Streets] Sponsorship request #1634241663E9P47 | |
| Sgl/259 (547212) Maple (Freeman Cv.) (Acer x freemanii 'Autumn Blaze') PLB Planting specification B (Double stake) | 1 tree |
| Sgl/260 (547216) Maple (Freeman Cv.) (Acer x freemanii 'Autumn Blaze') PLB Planting specification B (Double stake) | 1 tree |
| [Trees for Streets] Sponsorship request #1627412166UCAZM | |
| Sgl/261 (547220) Walnut (Black) (Juglans nigra) PLB Planting specification B (Double stake) | 1 tree |
| Sgl/262 (547224) Walnut (Black) (Juglans nigra) PLB Planting specification B (Double stake) | 1 tree |
| Sgl/263 (547228) Tulip Tree (Common) (Liriodendron tulipifera) PLB Planting specification B (Double stake) | 1 tree |
| Sgl/264 (547248) Prunus (Flowering Cherry) (Prunus avium 'Landscape Bloom') PLB Planting specification B (Double stake) | 1 tree |



Cambridge CC ARBORICULTURAL WORKS ORDER

Sheet: 9 of 85

Site Instruction

Item Ref: 01805

| Tree/Item code Species/Work required | Quantity |
|---|----------|
| Sgl/267 (547240) Maple (Freeman Cv.) (Acer x freemanii 'Autumn Blaze') PLB Planting specification B (Double stake) | 1 tree |
| SgI/268 (547244) Persian Ironwood (Cv.) (Parrotia persica 'Vanessa') PLB Planting specification B (Double stake) | 1 tree |
| Kelsey Crescent (KELSED), Cherry Hinton | |
| Sgl/9 (147270) Prunus (Flowering Cherry) (Prunus 'Pandora') s/o 37 Kelsey Crsct PLB Planting specification B (Double stake) | 1 tree |
| SgI/11 (147273) Maple (Pere David's) (Acer davidii) s/o 37 Kelsey Crsct PLB Planting specification B (Double stake) | 1 tree |
| SgI/31 (147412) Alder (Italian) (Alnus cordata) s/o 56 PLB Planting specification B (Double stake) | 1 tree |
| Leete Road (LEETER), Cherry Hinton | |
| Sgl/12.1 (147834) Alder (Golden) (Alnus incana 'Aurea') o/s 49 PLA Planting specification A (Single stake) | 1 tree |
| Sgl/41 (147952) Alder (Golden) (Alnus incana 'Aurea') o/s 49 PLA Planting specification A (Single stake) | 1 tree |

Lucerne Close (LUCERC), Cherry Hinton



ARBORICULTURAL WORKS ORDER

Sheet: 10 of 85 Site Instruction

| Tree/Item code Species/Work required | Quantity |
|--|------------------|
| SgI/5 (155424) Pride of India (Common) (Koelreuteria paniculata) o/s 4 PLB Planting specification B (Double stake) SPONS Planting pit - 1m by 1m and as deep as the rootball | 1 tree 1 tree |
| Stakes - 75mm round stakes, triple staked, tops painted with green and yellow striped to identify as sponsored trees | |
| Ties - Hessian natural tree ties | |
| Mulch - extra large mulch circle 1m in diameter, 75mm depth (over 100 litres) | |
| Irrigate - watered in after planting with 20L to settle soil against roots | |
| [Trees for Streets] Sponsorship request #1630519041DH7GG | |
| Malletts Road (MALLER), Cherry Hinton | |
| SgI/1 (146920) Thorn (Hybrid Cockspur) (Crataegus x Iavallei) o/s 60 PLB Planting specification B (Double stake) | 1 tree |
| Midsummer Common (MIDSUD), Market | |
| SgI/91 (523244) Maple (Silver Cv.) (Acer saccharinum 'Lacinatum Wieri') PLB Planting specification B (Double stake) | 1 tree |
| SgI/93 (523252) Hornbeam (Common) (Carpinus betulus) PLB Planting specification B (Double stake) | 1 tree |
| [Trees for Streets] Sponsorship request #16331866840V1NL | |
| Mill End Road (MILLEO), Cherry Hinton | |
| SgI/2 (148804) Sorbus (Whitebeam Cv.) (Sorbus aria 'Majestica') o/s 29 GRUB Remove newly planted tree, take away any tree stakes and fill any holes with topsoil | 1 tree |
| PLA Planting specification A (Single stake) | 1 tree |
| SgI/3 (148836) Sorbus (Whitebeam Cv.) (Sorbus aria 'Majestica') o/s 33 GRUB Remove newly planted tree, take away any tree stakes and fill any | 1 tree |
| holes with topsoil PLA Planting specification A (Single stake) | 1 tree |



ARBORICULTURAL WORKS ORDER

Sheet: 11 of 85

Site Instruction

Item Ref: 01805

Tree/Item code Species/Work required Quantity

Mill Road Cemetery (MILLRP), Petersfield

SgI/3 (524604) Spruce (Serbian) (Picea omorika)

PLC Planting specification C (Triple stake)

1 tree

Sgl/25 (524174) Prunus (Flowering Cherry) (Prunus 'Trailblazer')

PLA Planting specification A (Single stake)

1 tree

Mount Pleasant (MOUNTP), Castle

SgI/10 (123636) Dawn Redwood (Common) (Metasequoia glyptostroboides) s/o 17 Mount Pleasant

GRUB Remove newly planted tree, take away any tree stakes and fill any

1 tree

holes with topsoil

PLA Planting specification A (Single stake)

1 tree

Mowbray Road (MOWBRR), Queen Ediths

Sgl/35 (327692) Lime (Small Leaved Cv.) (Tilia cordata 'Roelvo') o/s 81

PLB Planting specification B (Double stake)

1 tree

Sgl/87 (327592) Lime (Small Leaved Cv.) (Tilia cordata 'Roelvo') s/o 33 Queen Edith's Way

PLB Planting specification B (Double stake)

1 tree

Sgl/91 (327584) Lime (Small Leaved) (Tilia cordata) s/o 33 Queen Edith's Way

PLB Planting specification B (Double stake)

1 tree

New Square (NEWSQW), Market

SgI/45 (525376) Sweet Gum Cv. (Cultivar) (Liquidambar styraciflua 'Worplesdon')

GRUB Remove newly planted tree, take away any tree stakes and fill any

1 tree

holes with topsoil

PLB Planting specification B (Double stake)

1 tree



Sheet: 12 of 85

ARBORICULTURAL WORKS ORDER Site Instruction

Item Ref: 01805

Tree/Item code Species/Work required Quantity

Overhill Close (OVCL), Trumpington

Sgl/18 (564268) Apple (Crab Cv.) (Malus 'Evereste') tree o/s no.28

PLA Planting specification A (Single stake)

1 tree

Paradise Nature Reserve (PARADN), Newnham

SgI/94 (008644) Willow (White) (Salix alba)

PLB Planting specification B (Double stake)
SPONS Planting pit - 1m by 1m and as deep as the rootball

1 tree 1 tree

Stakes - 75mm round stakes, triple staked, tops painted with green and yellow striped to identify as sponsored trees

Ties - Hessian natural tree ties

Mulch - extra large mulch circle 1m in diameter, 75mm depth (over

100 litres)

Irrigate - watered in after planting with 20L to settle soil against

roots

RE: [Trees for Streets] Sponsorship request #1626430222NBV6C

Pen Close (PENCLO), Cherry Hinton

SgI/11 (149236) Thorn (Hawthorn) (Crataegus monogyna) o/s 15/17

PLB Planting specification B (Double stake)

1 tree

Penarth Place Play Area (PENPA), Newnham

Sgl/8 (283092) Zelkova (Keyaki Cv.) (Zelkova serrata 'Green Vase')

GRUB Remove newly planted tree, take away any tree stakes and fill any 1 tree

holes with topsoil

PLB Planting specification B (Double stake)

1 tree



SgI/11 (124440)

PLB Planting specification B (Double stake)

Cambridge CC

ARBORICULTURAL WORKS ORDER

Sheet: 13 of 85

Site Instruction

Item Ref: 01805

1 tree

Tree/Item code Species/Work required Quantity Pepys Court (PEPYSC), East Chesterton Lime (Small Leaved Cv.) (Tilia cordata 'Greenspire') SgI/3 (541408) PLC Planting specification C (Triple stake) 1 tree SgI/5 (541416) Lime (Small Leaved Cv.) (Tilia cordata 'Greenspire') PLC Planting specification C (Triple stake) 1 tree Petersfield (PETERT), Petersfield SgI/50 (529600) Sweet Gum Cv. (Cultivar) (Liquidambar styraciflua 'Worplesdon') PLC Planting specification C (Triple stake) 1 tree [Trees for Streets] Sponsorship request #16344017803JRT3 Queens Meadow (QUEENM), Cherry Hinton SgI/13 (149424) Aesculus (Horse Chestnut Cv.) (Aesculus hippocastanum 'Baumanii') grass island PLB Planting specification B (Double stake) 1 tree Sherbourne Close (SHERBC), East Chesterton SgI/2 (049804) Prunus (Flowering Cherry) (Prunus 'Umineko') adj Green End Road PLC Planting specification C (Triple stake) 1 tree SqI/3 (049808) Prunus (Flowering Cherry) (Prunus 'Umineko') adj Green End Road PLC Planting specification C (Triple stake) 1 tree Sherlock Road (SHERLR), Castle SgI/10 (124436) Prunus (Japanese Cherry Cv.) (Prunus serrulata 'Sunset Boulevard') PLB Planting specification B (Double stake) 1 tree [Trees for Streets] Sponsorship request #1636204007D796K

Prunus (Japanese Cherry Cv.) (Prunus serrulata 'Sunset Boulevard')



Stretten Avenue (STRETA), Arbury

PLC Planting specification C (Triple stake)

[Trees for Streets] Sponsorship request #16332443759MDYF

SqI/1 (660400)

Cambridge CC

ARBORICULTURAL WORKS ORDER

Sheet: 14 of 85

Site Instruction

Item Ref: 01805

1 tree

Tree/Item code Species/Work required Quantity Spalding Way (SPALDW), Queen Ediths SgI/1 (329202) Sorbus (Wild Service Tree) (Sorbus torminalis) PLB Planting specification B (Double stake) 1 tree SPONS Planting pit - 1m by 1m and as deep as the rootball 1 tree Stakes - 75mm round stakes, triple staked, tops painted with green and yellow striped to identify as sponsored trees Ties - Hessian natural tree ties Mulch - extra large mulch circle 1m in diameter, 75mm depth (over 100 litres) Irrigate - watered in after planting with 20L to settle soil against roots [Trees for Streets] Sponsorship request #1630951269SH1BH Prunus (Flowering Cherry) (Prunus 'Pandora') o/s 25 PLC Planting specification C (Triple stake) 1 tree St Bedes Crescent (STBEDE), Cherry Hinton SgI/47 (150576) Apple (Siberian Crab Cv.) (Malus baccata 'Street Parade') r/o 43 GRUB Remove newly planted tree, take away any tree stakes and fill any 1 tree holes with topsoil PLA Planting specification A (Single stake) 1 tree SqI/48 (150580) Apple (Siberian Crab Cv.) (Malus baccata 'Street Parade') r/o 41 GRUB Remove newly planted tree, take away any tree stakes and fill any 1 tree holes with topsoil PLA Planting specification A (Single stake) 1 tree

Hop Hornbeam (European) (Ostrya carpinifolia)



ARBORICULTURAL WORKS ORDER

Sheet: 15 of 85

Site Instruction

| Tree/Item code | Species/Work required | Quantity |
|-------------------------------|--|----------|
| Sunmead Walk (SUN | IMEW), Cherry Hinton | |
| SgI/3 (140204) PLA Planti | Birch (Kashmir) (Betula utilis var. jacquemontii) ing specification A (Single stake) | 1 tree |
| SgI/6 (140200) PLA Planti | Birch (Kashmir) (Betula utilis var. jacquemontii) ing specification A (Single stake) | 1 tree |
| SgI/8 (140196) PLA Planti | Birch (Kashmir) (Betula utilis var. jacquemontii) ing specification A (Single stake) | 1 tree |
| Teversham Drift (TE | EVERE), Cherry Hinton | |
| | Apple (Crab Cv.) (Malus 'Evereste') grass o/s 147 ve newly planted tree, take away any tree stakes and fill any with topsoil | 1 tree |
| | ng specification B (Double stake) | 1 tree |
| SgI/30 (152252) PLB Planti | Pine (Black) (Pinus nigra ssp. nigra) grass o/s 136 ing specification B (Double stake) | 1 tree |
| Tilyard Way (TILYA\ | N), Queen Ediths | |
| | Alder (Golden) (Alnus incana 'Aurea') grass o/s 38/40 ve newly planted tree, take away any tree stakes and fill any with topsoil | 1 tree |
| | ing specification B (Double stake) | 1 tree |
| SgI/28 (329696) PLB Planti | Amelanchier (Serviceberry) (Amelanchier canadensis) grass o/s 29 ing specification B (Double stake) | 1 tree |
| Victoria Avenue (VI | CTOA), Market | |
| SgI/13 (265048) PLB Planti | Oak (Pin) (Quercus palustris) ing specification B (Double stake) | 1 tree |
| SgI/14 (265052) PLB Planti | Oak (Turkey) (Quercus cerris) ing specification B (Double stake) | 1 tree |



SgI/4 (094416)

Cambridge CC

ARBORICULTURAL WORKS ORDER

Sheet: 16 of 85

Site Instruction

Item Ref: 01805

1 tree

| Tree/Item code Species/Work required | Quantity |
|---|------------------|
| SgI/15 (265056) Oak (Turkey) (Quercus cerris) PLB Planting specification B (Double stake) | 1 tree |
| Walpole Road (WALPOR), Cherry Hinton | |
| SgI/157 (153418) Sorbus (Whitebeam) (Sorbus aria) s/o 74-76 St Bede's Crescent GRUB Remove newly planted tree, take away any tree stakes and fill any holes with topsoil | 1 tree |
| PLA Planting specification A (Single stake) | 1 tree |
| Warren Road (WARRER), East Chesterton | |
| Sgl/1 (050402) Pear (Callery Cv.) (Pyrus calleryana 'Chanticleer') PLA Planting specification A (Single stake) SPONS Planting pit - 1m by 1m and as deep as the rootball Stakes - 75mm round stakes, triple staked, tops painted with green and yellow striped to identify as sponsored trees Ties - Hessian natural tree ties Mulch - extra large mulch circle 1m in diameter, 75mm depth (over 100 litres) Irrigate - watered in after planting with 20L to settle soil against roots Re: [Trees for Streets] Sponsorship request #1624456043CRLAF | 1 tree 1 tree |
| Re. [11ccs for streets] Sportsorship request # 10244300436REAL | |
| WaveII Way (WAVELW), Arbury | |
| Sgl/3 (094412) Amelanchier (Serviceberry) (Amelanchier canadensis) PLC Planting specification C (Triple stake) [Trees for Streets] Sponsorship request #1636373786DEPPV | 1 tree |

Amelanchier (Serviceberry) (Amelanchier canadensis)

PLC Planting specification C (Triple stake)

[Trees for Streets] Sponsorship request #1636373418CIOVZ



Cambridge CC ARBORICULTURAL WORKS ORDER

Site Instruction

Item Ref:

01805

Sheet: 17 of 85

| Tree/Item code Species/Work required | Quantity |
|---|----------|
| | |
| Wenvoe Close (WENVOC), Cherry Hinton | |
| SgI/14 (154703) Apple (Three Lobed Crab) (Malus trilobata) s/o 30 PLB Planting specification B (Double stake) | 1 tree |
| SgI/15 (154705) Apple (Three Lobed Crab) (Malus trilobata) s/o 30 PLB Planting specification B (Double stake) | 1 tree |
| Wingate Way (WINGAW), Trumpington | |
| Sgl/44 (390172) Magnolia (Galaxy) (Magnolia 'Galaxy') Opposite 4 Wingate Way PLB Planting specification B (Double stake) | 1 tree |
| [Trees for Streets] Sponsorship request #1632230689NL8YV | |
| Woodlark Road (WOODLR), Castle | |
| SgI/24 (125884) Amelanchier (Serviceberry) (Amelanchier canadensis) o/s 65/67 PLA Planting specification A (Single stake) | 1 tree |
| Wulfstan Way (WULFSW), Queen Ediths | |
| SgI/3 (330356) Indian Bean Tree (Common) (Catalpa bignonioides) grass o/s 72-78 PLC Planting specification C (Triple stake) | 1 tree |
| SgI/82 (330336) Prunus (Flowering Cherry) (Prunus 'Pandora') o/s 21 PLC Planting specification C (Triple stake) | 1 tree |
| Hauxton Road Cemetery (PKS) | |
| SgI/63 (518060) Celtis (Nettle Tree) (Celtis australis) PLB Planting specification B (Double stake) | 1 tree |
| Sgl/64 (518064) Holly (J.C. van Tol) (Ilex aquifolium J.C. van Tol) PLB Planting specification B (Double stake) | 1 tree |



Cambridge CC ARBORICULTURAL WORKS ORDER

Sheet: 18 of 85

Site Instruction

| Contractor: | |
|-------------|-----------------|
| | Issued by: |
| | Matthew Magrath |



Sheet: 19 of 85



This map is reproduced from Ordnance Survey material with the permission of Her Majesty's Stationery Office (c) Crown copyright.

Unauthorised reproduction infringes Crown copyright and may lead to prosecution or civil proceedings." Cambridge City Council (Licence No. 100019730) 2006.



Sheet: 20 of 85



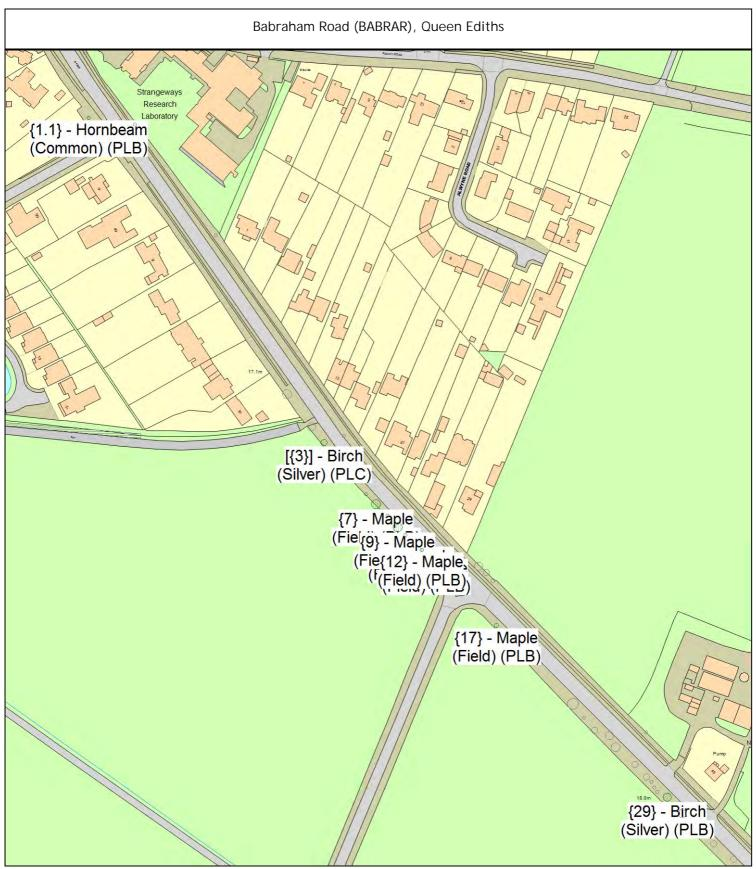
This map is reproduced from Ordnance Survey material with the permission of Her Majesty's Stationery Office (c) Crown copyright.

Unauthorised reproduction infringes Crown copyright and may lead to prosecution or civil proceedings." Cambridge City Council (Licence No. 100019730) 2006.



Sheet: 21 of 85

Item Ref: 01805



This map is reproduced from Ordnance Survey material with the permission of Her Majesty's Stationery Office (c) Crown copyright.

Unauthorised reproduction infringes Crown copyright and may lead to prosecution or civil proceedings." Cambridge City Council (Licence No. 100019730) 2006.



Sheet: 22 of 85

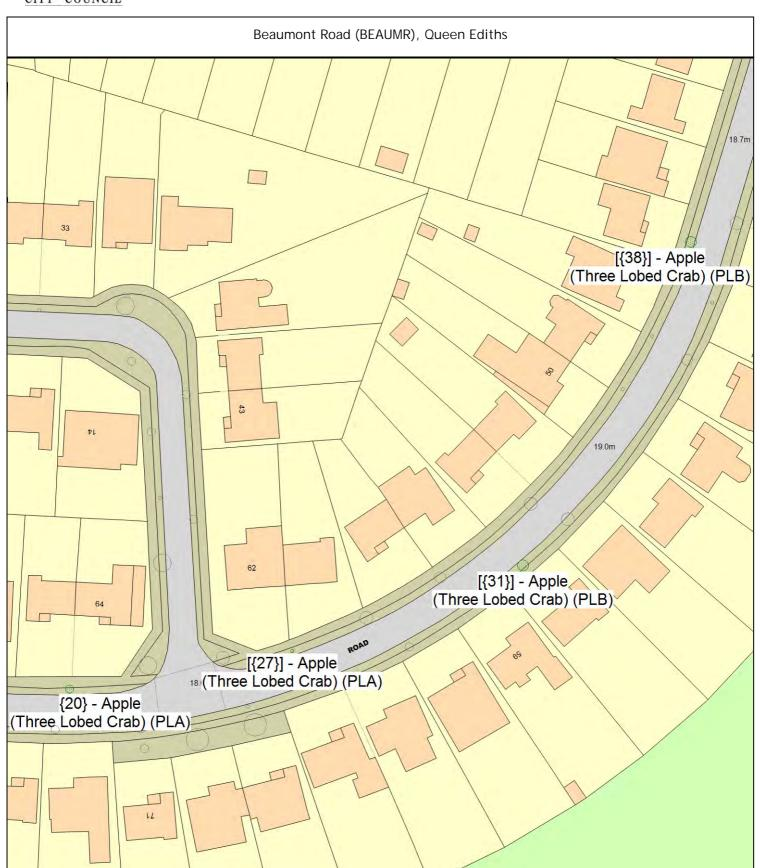


This map is reproduced from Ordnance Survey material with the permission of Her Majesty's Stationery Office (c) Crown copyright.

Unauthorised reproduction infringes Crown copyright and may lead to prosecution or civil proceedings." Cambridge City Council (Licence No. 100019730) 2006.



Sheet: 23 of 85



This map is reproduced from Ordnance Survey material with the permission of Her Majesty's Stationery Office (c) Crown copyright.

Unauthorised reproduction infringes Crown copyright and may lead to prosecution or civil proceedings." Cambridge City Council (Licence No. 100019730) 2006.



Sheet: 24 of 85



This map is reproduced from Ordnance Survey material with the permission of Her Majesty's Stationery Office (c) Crown copyright.

Unauthorised reproduction infringes Crown copyright and may lead to prosecution or civil proceedings." Cambridge City Council (Licence No. 100019730) 2006.



Sheet: 25 of 85



This map is reproduced from Ordnance Survey material with the permission of Her Majesty's Stationery Office (c) Crown copyright.

Unauthorised reproduction infringes Crown copyright and may lead to prosecution or civil proceedings." Cambridge City Council (Licence No. 100019730) 2006.



Sheet: 26 of 85

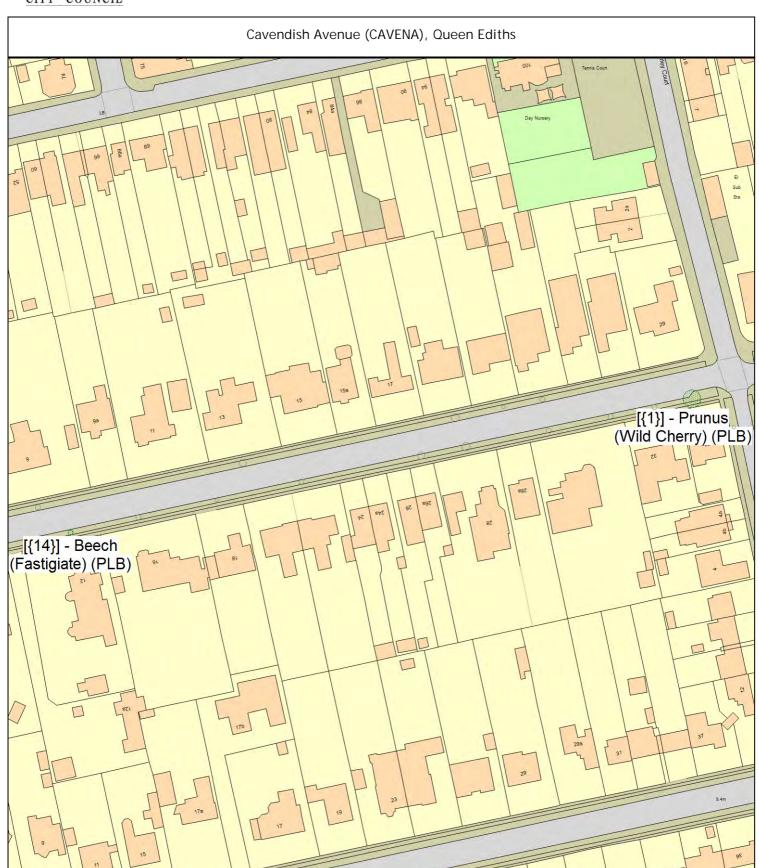


This map is reproduced from Ordnance Survey material with the permission of Her Majesty's Stationery Office (c) Crown copyright.

Unauthorised reproduction infringes Crown copyright and may lead to prosecution or civil proceedings." Cambridge City Council (Licence No. 100019730) 2006.



Sheet: 27 of 85



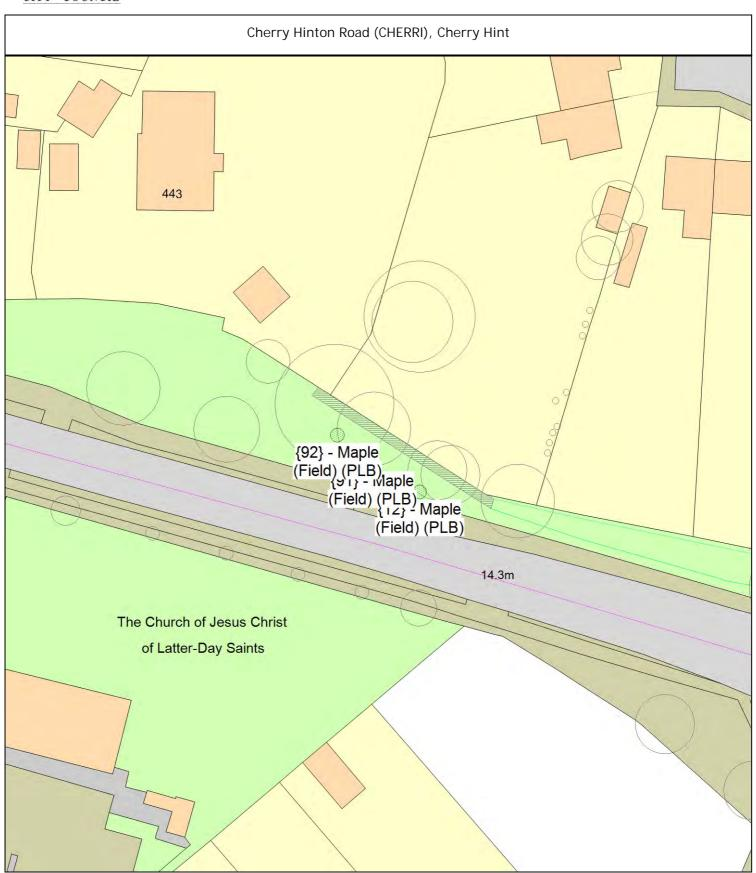
This map is reproduced from Ordnance Survey material with the permission of Her Majesty's Stationery Office (c) Crown copyright.

Unauthorised reproduction infringes Crown copyright and may lead to prosecution or civil proceedings." Cambridge City Council (Licence No. 100019730) 2006.



Sheet: 28 of 85

Item Ref: 01805

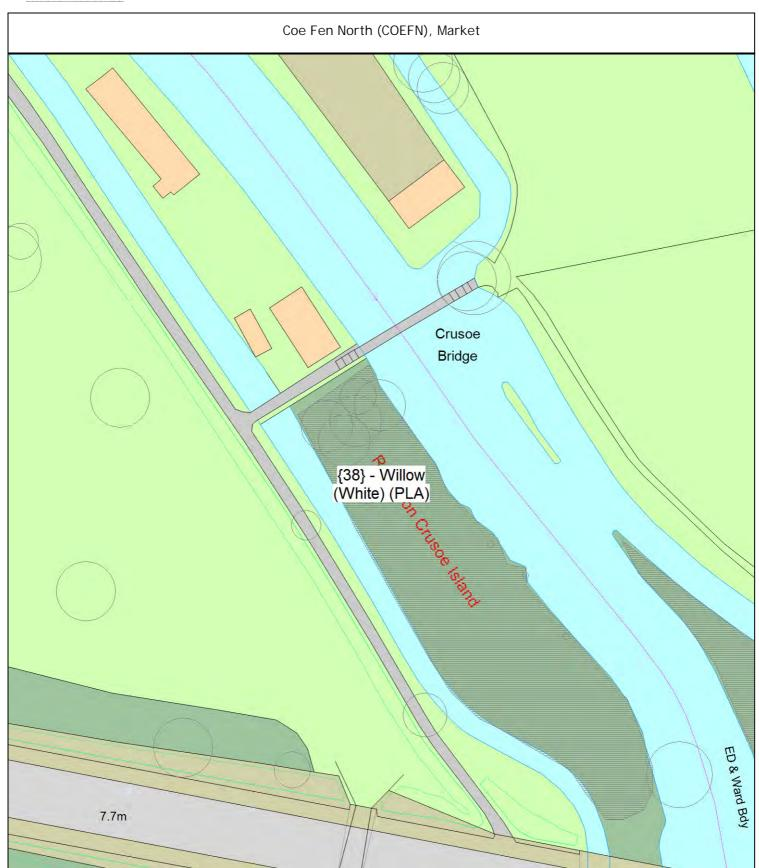


This map is reproduced from Ordnance Survey material with the permission of Her Majesty's Stationery Office (c) Crown copyright.

Unauthorised reproduction infringes Crown copyright and may lead to prosecution or civil proceedings." Cambridge City Council (Licence No. 100019730) 2006.



Sheet: 29 of 85



This map is reproduced from Ordnance Survey material with the permission of Her Majesty's Stationery Office (c) Crown copyright.

Unauthorised reproduction infringes Crown copyright and may lead to prosecution or civil proceedings." Cambridge City Council (Licence No. 100019730) 2006.



Sheet: 30 of 85



This map is reproduced from Ordnance Survey material with the permission of Her Majesty's Stationery Office (c) Crown copyright.

Unauthorised reproduction infringes Crown copyright and may lead to prosecution or civil proceedings." Cambridge City Council (Licence No. 100019730) 2006.



Sheet: 31 of 85



This map is reproduced from Ordnance Survey material with the permission of Her Majesty's Stationery Office (c) Crown copyright.

Unauthorised reproduction infringes Crown copyright and may lead to prosecution or civil proceedings." Cambridge City Council (Licence No. 100019730) 2006.



Sheet: 32 of 85

Item Ref: 01805

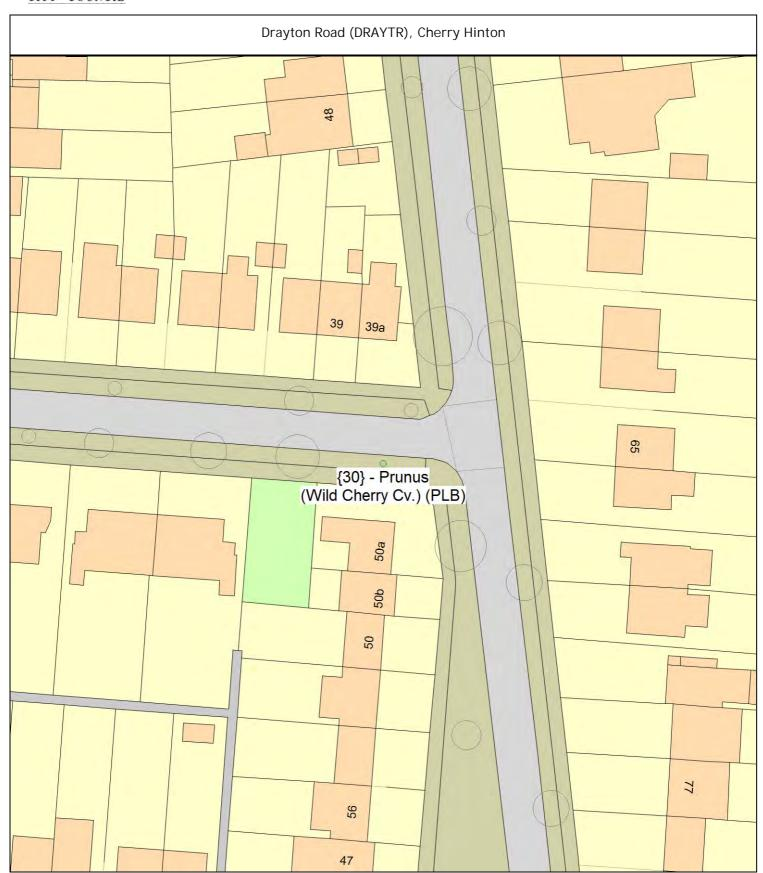


This map is reproduced from Ordnance Survey material with the permission of Her Majesty's Stationery Office (c) Crown copyright.

Unauthorised reproduction infringes Crown copyright and may lead to prosecution or civil proceedings." Cambridge City Council (Licence No. 100019730) 2006.



Sheet: 33 of 85



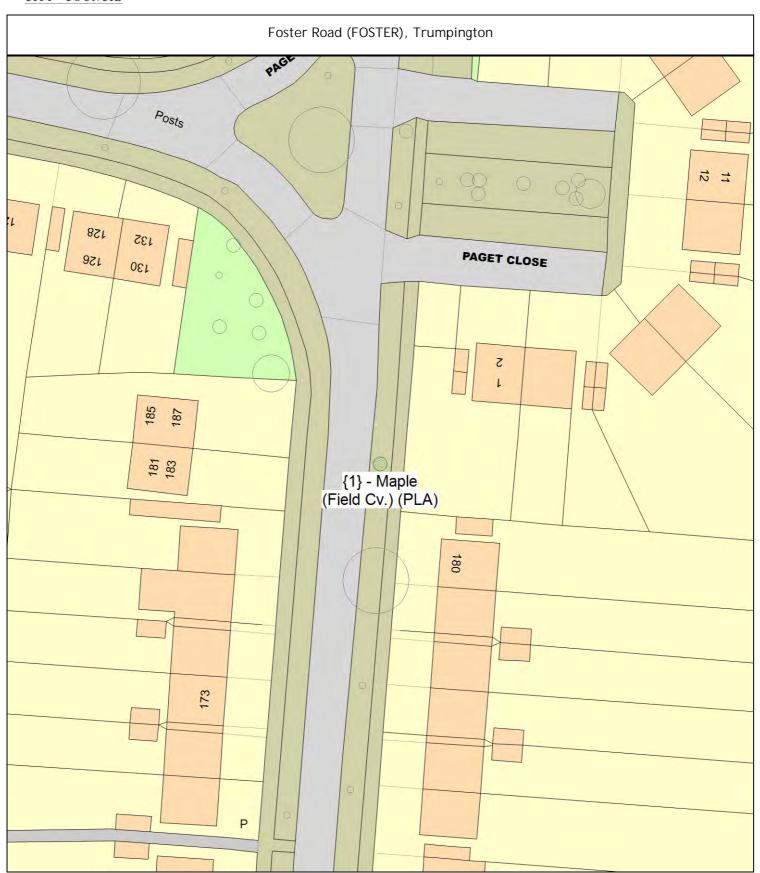
This map is reproduced from Ordnance Survey material with the permission of Her Majesty's Stationery Office (c) Crown copyright.

Unauthorised reproduction infringes Crown copyright and may lead to prosecution or civil proceedings." Cambridge City Council (Licence No. 100019730) 2006.



Sheet: 34 of 85

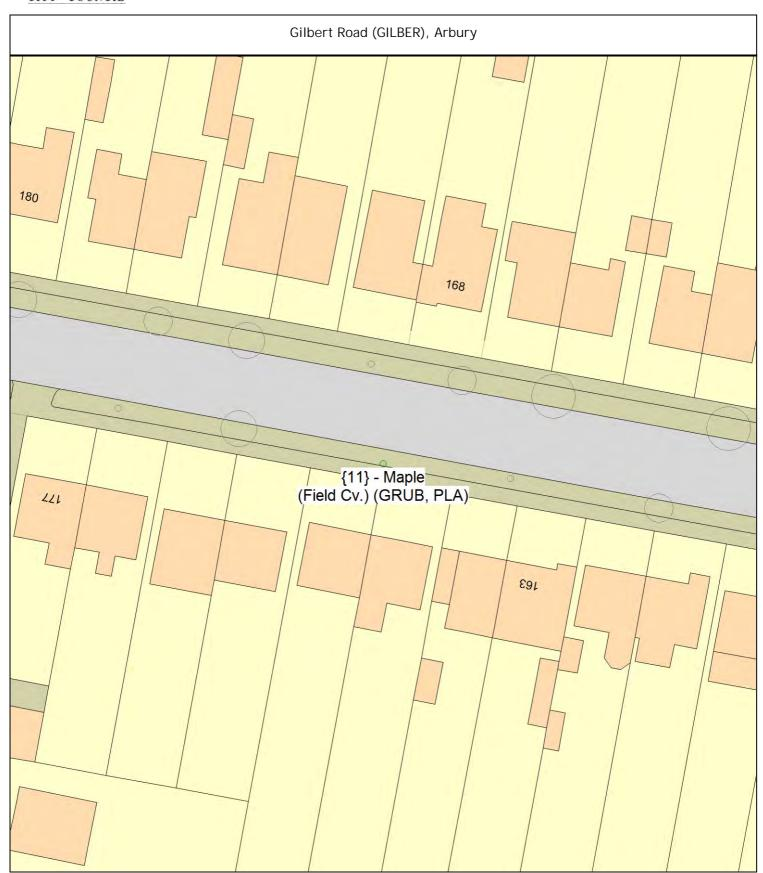
Item Ref: 01805





Sheet: 35 of 85

Item Ref: 01805





Sheet: 36 of 85



This map is reproduced from Ordnance Survey material with the permission of Her Majesty's Stationery Office (c) Crown copyright.

Unauthorised reproduction infringes Crown copyright and may lead to prosecution or civil proceedings." Cambridge City Council (Licence No. 100019730) 2006.



Sheet: 37 of 85

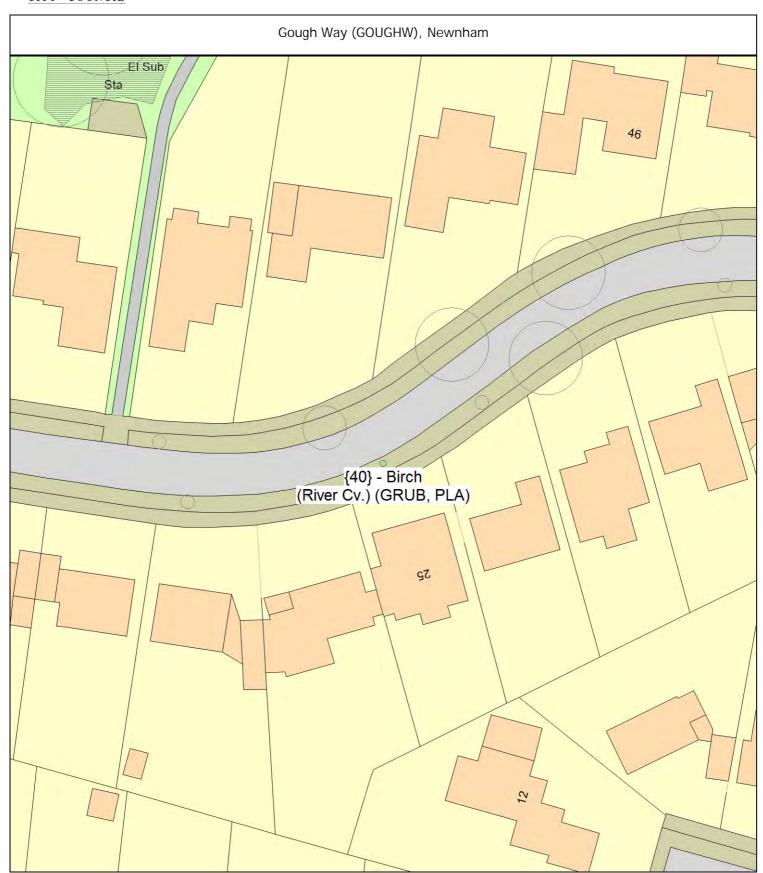


This map is reproduced from Ordnance Survey material with the permission of Her Majesty's Stationery Office (c) Crown copyright.

Unauthorised reproduction infringes Crown copyright and may lead to prosecution or civil proceedings." Cambridge City Council (Licence No. 100019730) 2006.



Sheet: 38 of 85



This map is reproduced from Ordnance Survey material with the permission of Her Majesty's Stationery Office (c) Crown copyright.

Unauthorised reproduction infringes Crown copyright and may lead to prosecution or civil proceedings." Cambridge City Council (Licence No. 100019730) 2006.



Sheet: 39 of 85



This map is reproduced from Ordnance Survey material with the permission of Her Majesty's Stationery Office (c) Crown copyright.

Unauthorised reproduction infringes Crown copyright and may lead to prosecution or civil proceedings." Cambridge City Council (Licence No. 100019730) 2006.



Sheet: 40 of 85

Item Ref: 01805





Sheet: 41 of 85

Item Ref: 01805

Greystoke Court (GREYSC), Cherry Hinton 1.0m Shelter N 11.3m 6 10 3 3 9 11 6 13 (Chinese Red Barked) (GRUB, PLA) 17 GREYSTOKE COURT 47 81 El \$ub Sta BLENHEIM CLOSE 12

This map is reproduced from Ordnance Survey material with the permission of Her Majesty's Stationery Office (c) Crown copyright.

Unauthorised reproduction infringes Crown copyright and may lead to prosecution or civil proceedings." Cambridge City Council (Licence No. 100019730) 2006.



Sheet: 42 of 85



This map is reproduced from Ordnance Survey material with the permission of Her Majesty's Stationery Office (c) Crown copyright.

Unauthorised reproduction infringes Crown copyright and may lead to prosecution or civil proceedings." Cambridge City Council (Licence No. 100019730) 2006.



Sheet: 43 of 85



This map is reproduced from Ordnance Survey material with the permission of Her Majesty's Stationery Office (c) Crown copyright.

Unauthorised reproduction infringes Crown copyright and may lead to prosecution or civil proceedings." Cambridge City Council (Licence No. 100019730) 2006.



Sheet: 44 of 85

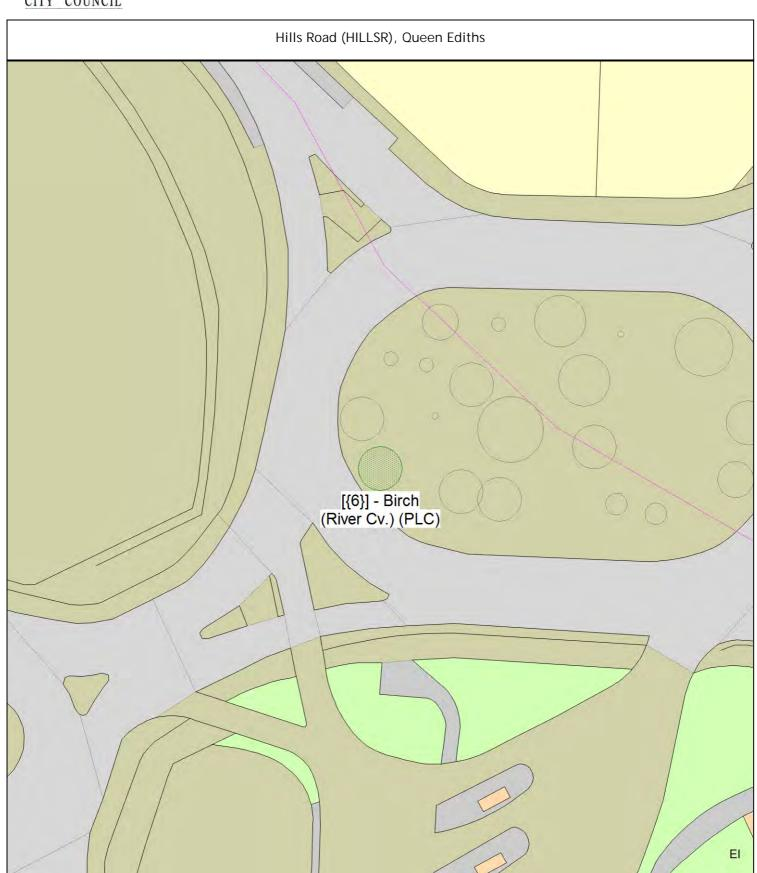


This map is reproduced from Ordnance Survey material with the permission of Her Majesty's Stationery Office (c) Crown copyright.

Unauthorised reproduction infringes Crown copyright and may lead to prosecution or civil proceedings." Cambridge City Council (Licence No. 100019730) 2006.



Sheet: 45 of 85



This map is reproduced from Ordnance Survey material with the permission of Her Majesty's Stationery Office (c) Crown copyright.

Unauthorised reproduction infringes Crown copyright and may lead to prosecution or civil proceedings." Cambridge City Council (Licence No. 100019730) 2006.



Sheet: 46 of 85



This map is reproduced from Ordnance Survey material with the permission of Her Majesty's Stationery Office (c) Crown copyright.

Unauthorised reproduction infringes Crown copyright and may lead to prosecution or civil proceedings." Cambridge City Council (Licence No. 100019730) 2006.



Sheet: 47 of 85

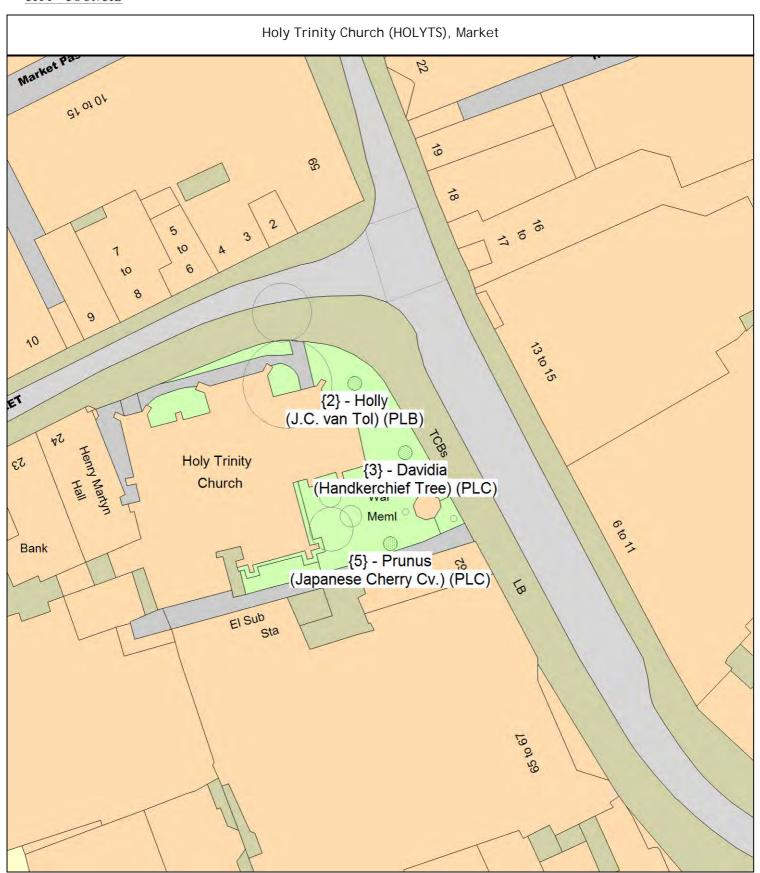


This map is reproduced from Ordnance Survey material with the permission of Her Majesty's Stationery Office (c) Crown copyright.

Unauthorised reproduction infringes Crown copyright and may lead to prosecution or civil proceedings." Cambridge City Council (Licence No. 100019730) 2006.



Sheet: 48 of 85



This map is reproduced from Ordnance Survey material with the permission of Her Majesty's Stationery Office (c) Crown copyright.

Unauthorised reproduction infringes Crown copyright and may lead to prosecution or civil proceedings." Cambridge City Council (Licence No. 100019730) 2006.



Sheet: 49 of 85

Item Ref: 01805

Howard Road (HOWARR), Abbey {81} - Hornbeam (Fastigiate) (GRUB, PLA) {106} - Birch (Paper) (GRUB, PLA) [{4}] - Sorbus (Wild Service Tree) (PLB)

This map is reproduced from Ordnance Survey material with the permission of Her Majesty's Stationery Office (c) Crown copyright.

Unauthorised reproduction infringes Crown copyright and may lead to prosecution or civil proceedings." Cambridge City Council (Licence No. 100019730) 2006.



Sheet: 50 of 85

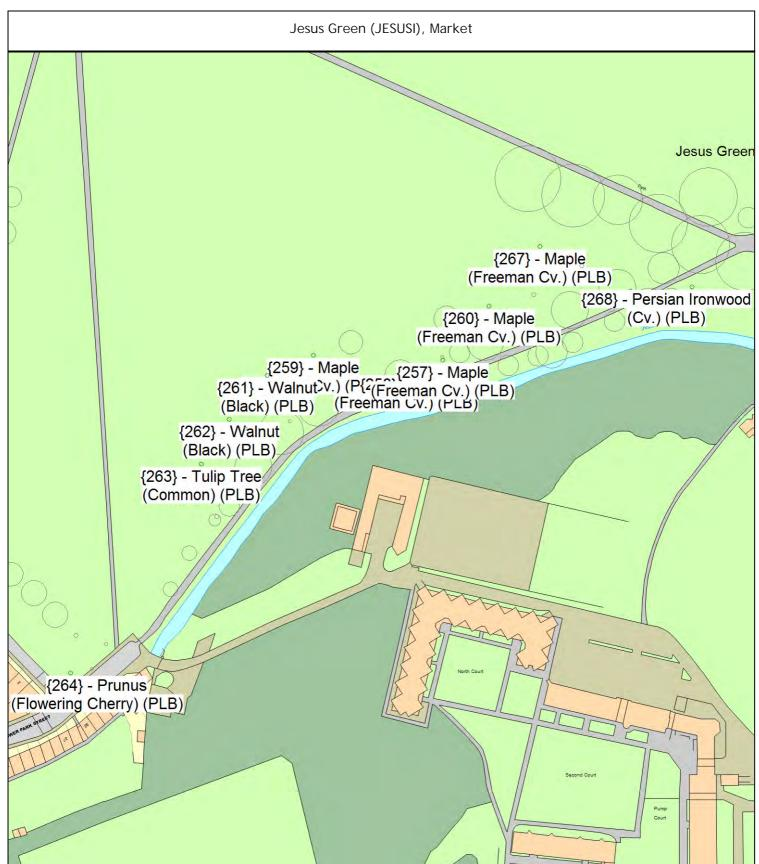


This map is reproduced from Ordnance Survey material with the permission of Her Majesty's Stationery Office (c) Crown copyright.

Unauthorised reproduction infringes Crown copyright and may lead to prosecution or civil proceedings." Cambridge City Council (Licence No. 100019730) 2006.



Sheet: 51 of 85



This map is reproduced from Ordnance Survey material with the permission of Her Majesty's Stationery Office (c) Crown copyright.

Unauthorised reproduction infringes Crown copyright and may lead to prosecution or civil proceedings." Cambridge City Council (Licence No. 100019730) 2006.



Sheet: 52 of 85



This map is reproduced from Ordnance Survey material with the permission of Her Majesty's Stationery Office (c) Crown copyright.

Unauthorised reproduction infringes Crown copyright and may lead to prosecution or civil proceedings." Cambridge City Council (Licence No. 100019730) 2006.



Sheet: 53 of 85



This map is reproduced from Ordnance Survey material with the permission of Her Majesty's Stationery Office (c) Crown copyright.

Unauthorised reproduction infringes Crown copyright and may lead to prosecution or civil proceedings." Cambridge City Council (Licence No. 100019730) 2006.



Sheet: 54 of 85



This map is reproduced from Ordnance Survey material with the permission of Her Majesty's Stationery Office (c) Crown copyright.

Unauthorised reproduction infringes Crown copyright and may lead to prosecution or civil proceedings." Cambridge City Council (Licence No. 100019730) 2006.



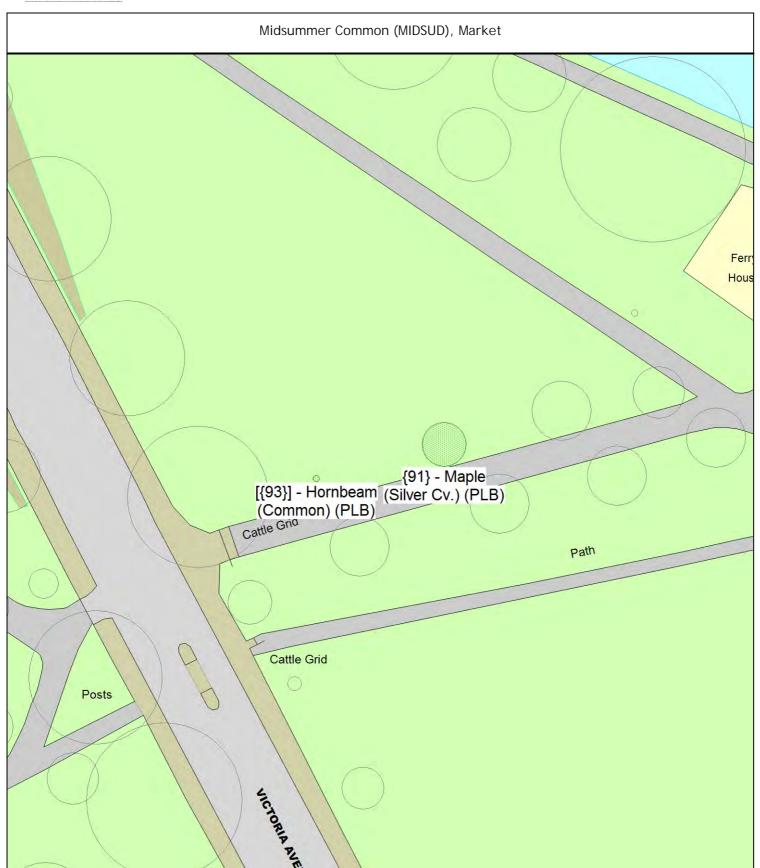
Sheet: 55 of 85

Item Ref: 01805





Sheet: 56 of 85

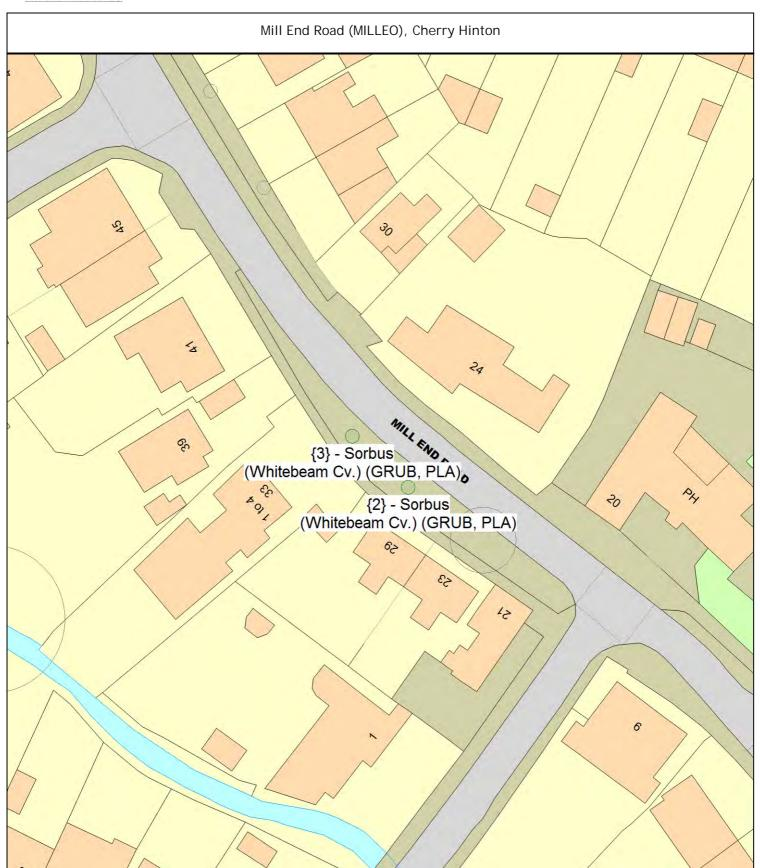


This map is reproduced from Ordnance Survey material with the permission of Her Majesty's Stationery Office (c) Crown copyright.

Unauthorised reproduction infringes Crown copyright and may lead to prosecution or civil proceedings." Cambridge City Council (Licence No. 100019730) 2006.



Sheet: 57 of 85



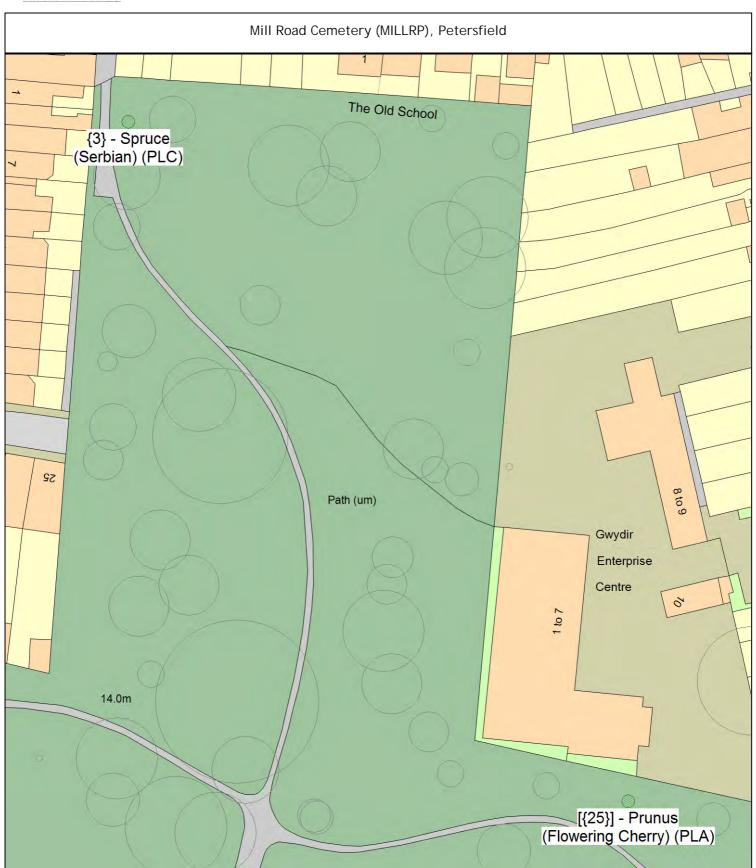
This map is reproduced from Ordnance Survey material with the permission of Her Majesty's Stationery Office (c) Crown copyright.

Unauthorised reproduction infringes Crown copyright and may lead to prosecution or civil proceedings." Cambridge City Council (Licence No. 100019730) 2006.



Sheet: 58 of 85

Item Ref: 01805





Sheet: 59 of 85

Item Ref: 01805





Sheet: 60 of 85

Item Ref: 01805





Sheet: 61 of 85



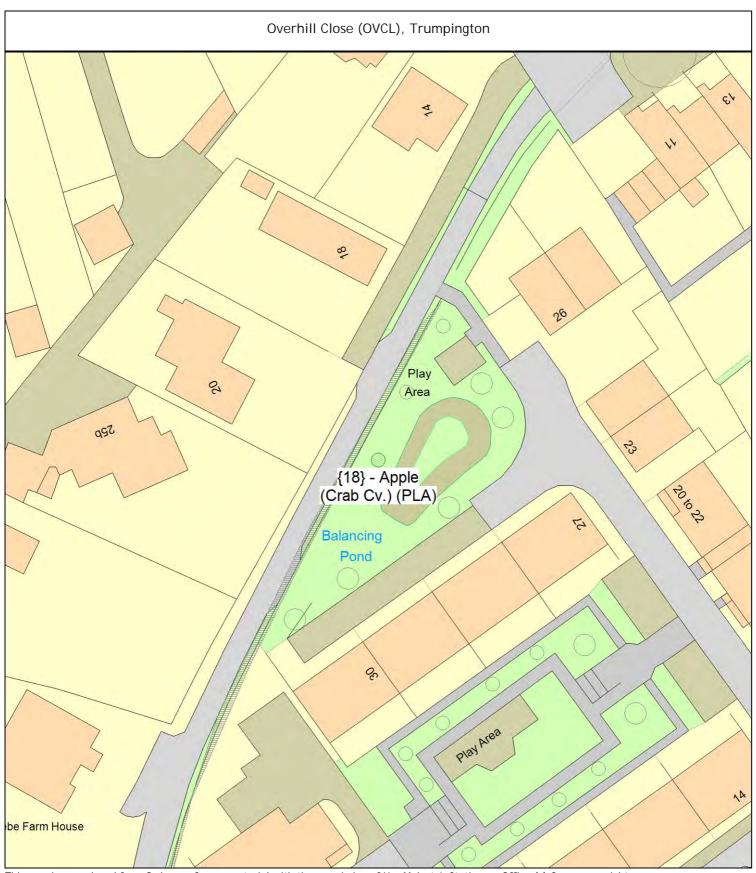
This map is reproduced from Ordnance Survey material with the permission of Her Majesty's Stationery Office (c) Crown copyright.

Unauthorised reproduction infringes Crown copyright and may lead to prosecution or civil proceedings." Cambridge City Council (Licence No. 100019730) 2006.



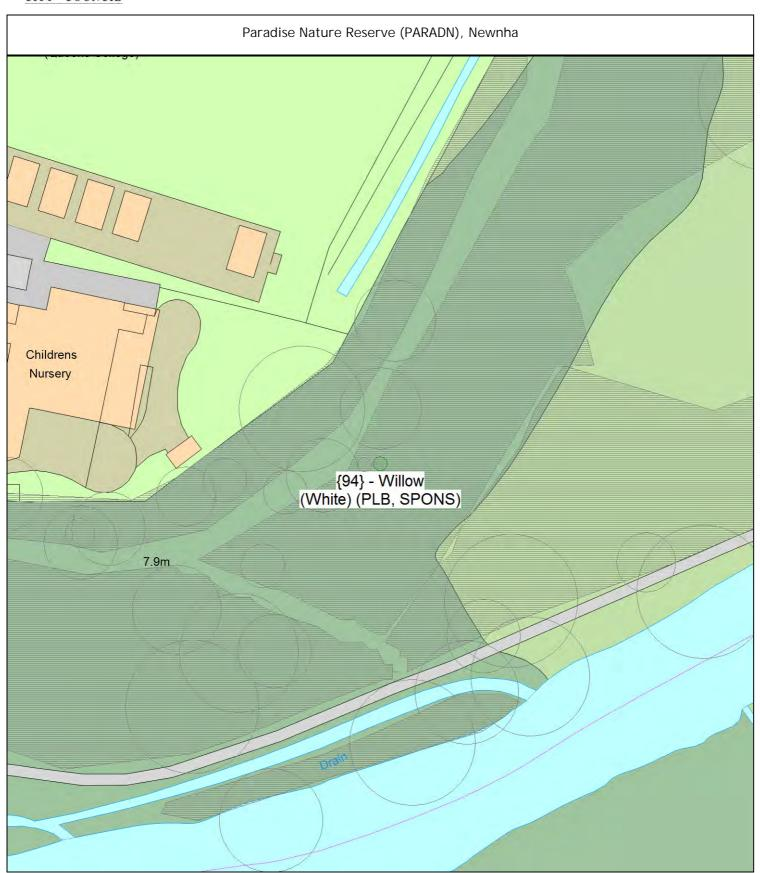
Sheet: 62 of 85

Item Ref: 01805





Sheet: 63 of 85

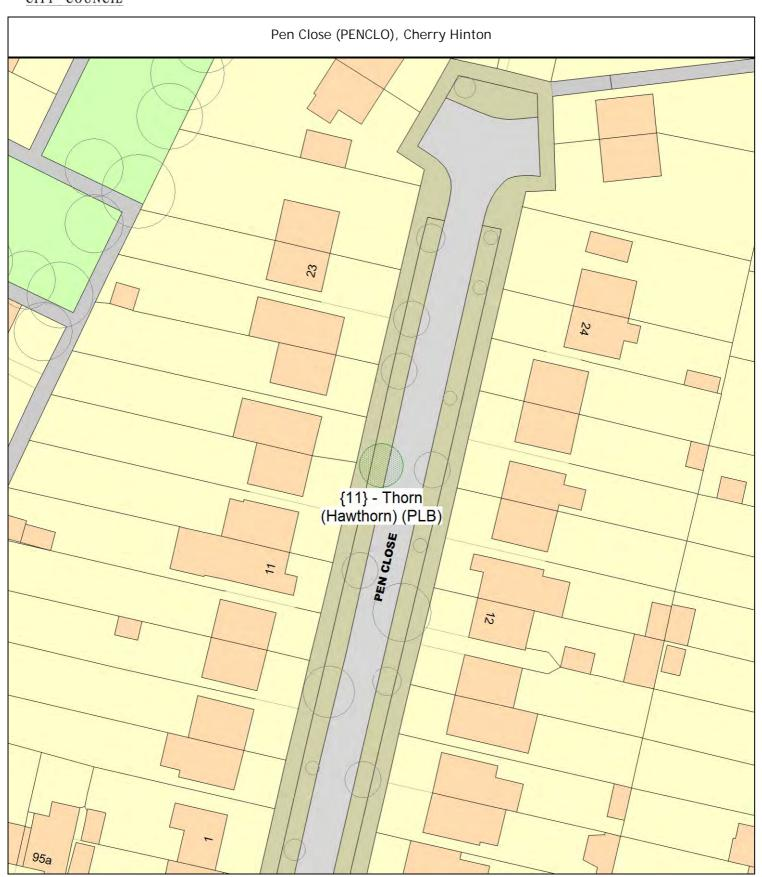


This map is reproduced from Ordnance Survey material with the permission of Her Majesty's Stationery Office (c) Crown copyright.

Unauthorised reproduction infringes Crown copyright and may lead to prosecution or civil proceedings." Cambridge City Council (Licence No. 100019730) 2006.



Sheet: 64 of 85

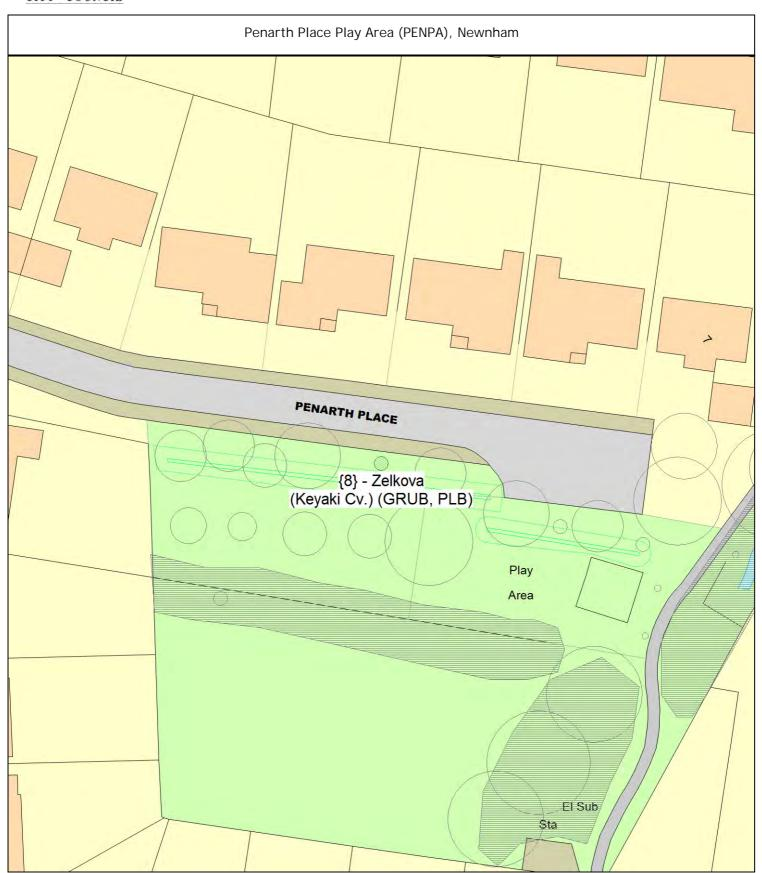


This map is reproduced from Ordnance Survey material with the permission of Her Majesty's Stationery Office (c) Crown copyright.

Unauthorised reproduction infringes Crown copyright and may lead to prosecution or civil proceedings." Cambridge City Council (Licence No. 100019730) 2006.



Sheet: 65 of 85

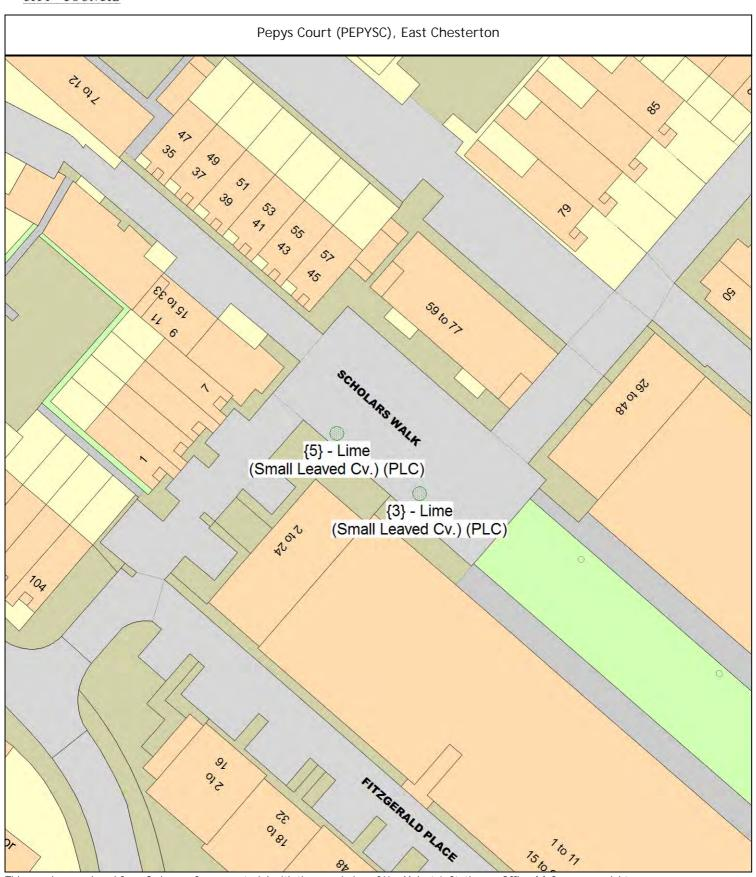


This map is reproduced from Ordnance Survey material with the permission of Her Majesty's Stationery Office (c) Crown copyright.

Unauthorised reproduction infringes Crown copyright and may lead to prosecution or civil proceedings." Cambridge City Council (Licence No. 100019730) 2006.



Sheet: 66 of 85



This map is reproduced from Ordnance Survey material with the permission of Her Majesty's Stationery Office (c) Crown copyright.

Unauthorised reproduction infringes Crown copyright and may lead to prosecution or civil proceedings." Cambridge City Council (Licence No. 100019730) 2006.



Sheet: 67 of 85



This map is reproduced from Ordnance Survey material with the permission of Her Majesty's Stationery Office (c) Crown copyright.

Unauthorised reproduction infringes Crown copyright and may lead to prosecution or civil proceedings." Cambridge City Council (Licence No. 100019730) 2006.



Sheet: 68 of 85

Item Ref: 01805





Sheet: 69 of 85



This map is reproduced from Ordnance Survey material with the permission of Her Majesty's Stationery Office (c) Crown copyright.

Unauthorised reproduction infringes Crown copyright and may lead to prosecution or civil proceedings." Cambridge City Council (Licence No. 100019730) 2006.



Sheet: 70 of 85

Item Ref: 01805





Sheet: 71 of 85

Item Ref: 01805





Sheet: 72 of 85

Item Ref: 01805

St Bedes Crescent (STBEDE), Cherry Hinto 2> PlayArea (Siberian Crab ({47} - Apple, PLA) 39 (Siberian Crab Cv.) (GRUB, PLA) 140 738 5, 5 5

This map is reproduced from Ordnance Survey material with the permission of Her Majesty's Stationery Office (c) Crown copyright.

Unauthorised reproduction infringes Crown copyright and may lead to prosecution or civil proceedings." Cambridge City Council (Licence No. 100019730) 2006.



Sheet: 73 of 85



This map is reproduced from Ordnance Survey material with the permission of Her Majesty's Stationery Office (c) Crown copyright.

Unauthorised reproduction infringes Crown copyright and may lead to prosecution or civil proceedings." Cambridge City Council (Licence No. 100019730) 2006.



Sheet: 74 of 85

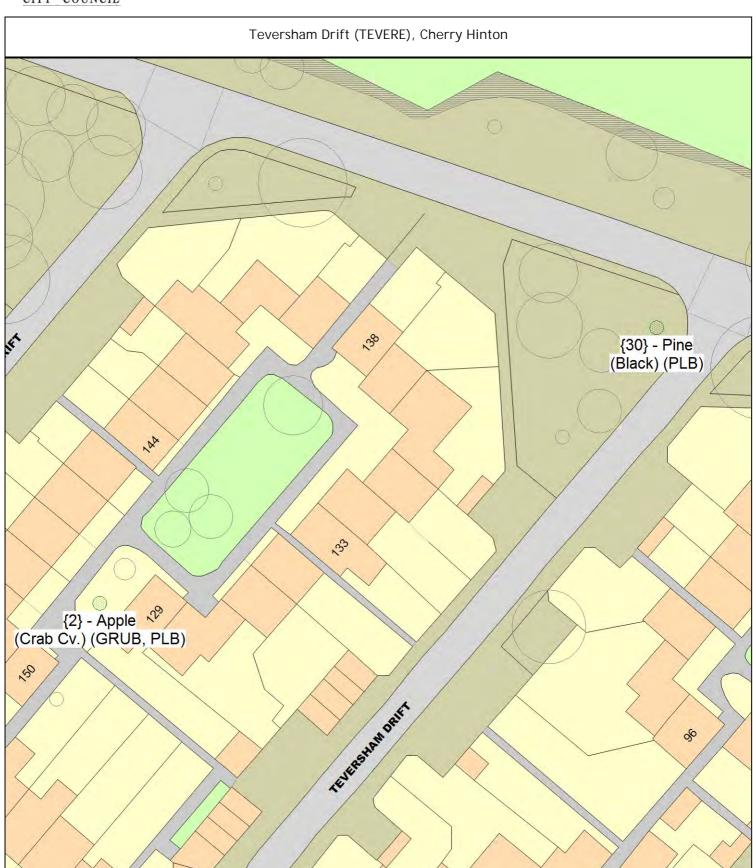
Item Ref: 01805





Sheet: 75 of 85

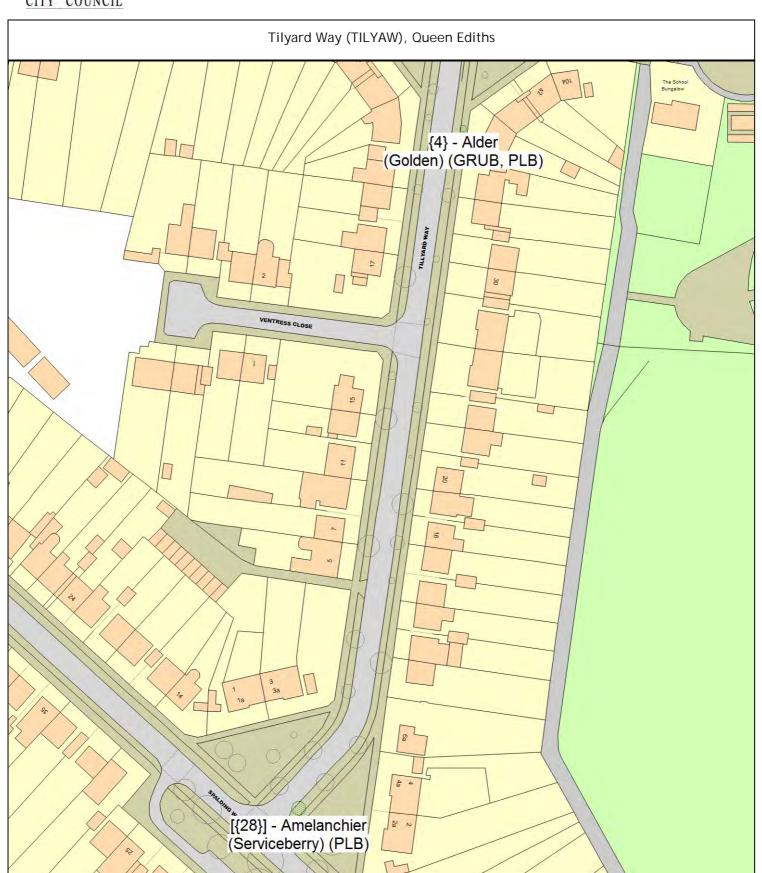
Item Ref: 01805





Sheet: 76 of 85

Item Ref: 01805





Sheet: 77 of 85



This map is reproduced from Ordnance Survey material with the permission of Her Majesty's Stationery Office (c) Crown copyright.

Unauthorised reproduction infringes Crown copyright and may lead to prosecution or civil proceedings." Cambridge City Council (Licence No. 100019730) 2006.



Sheet: 78 of 85



This map is reproduced from Ordnance Survey material with the permission of Her Majesty's Stationery Office (c) Crown copyright.

Unauthorised reproduction infringes Crown copyright and may lead to prosecution or civil proceedings." Cambridge City Council (Licence No. 100019730) 2006.



Sheet: 79 of 85

Item Ref: 01805





Sheet: 80 of 85

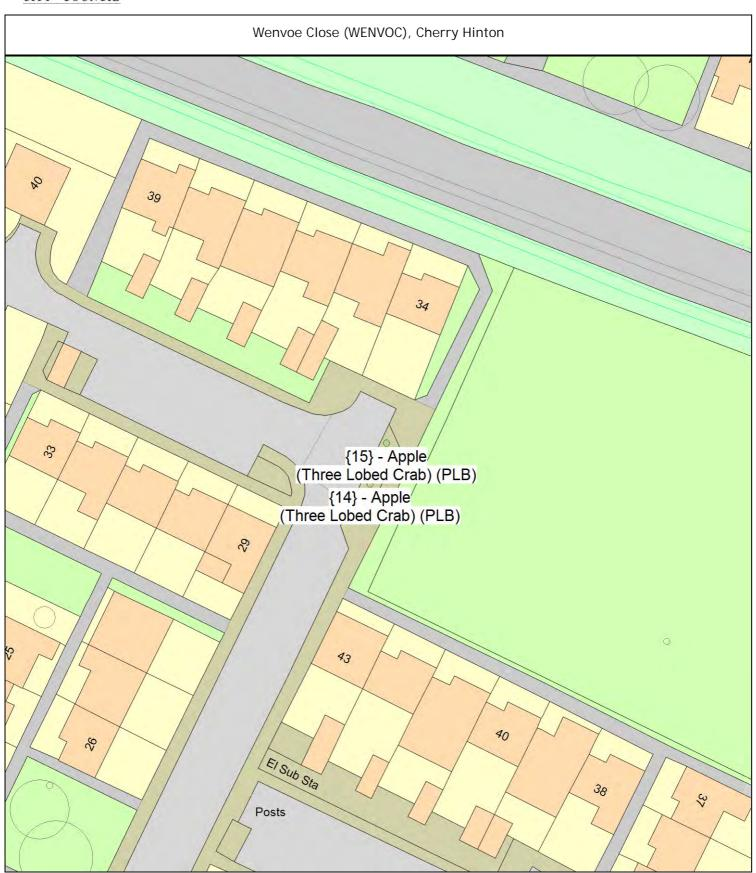


This map is reproduced from Ordnance Survey material with the permission of Her Majesty's Stationery Office (c) Crown copyright.

Unauthorised reproduction infringes Crown copyright and may lead to prosecution or civil proceedings." Cambridge City Council (Licence No. 100019730) 2006.



Sheet: 81 of 85



This map is reproduced from Ordnance Survey material with the permission of Her Majesty's Stationery Office (c) Crown copyright.

Unauthorised reproduction infringes Crown copyright and may lead to prosecution or civil proceedings." Cambridge City Council (Licence No. 100019730) 2006.



Sheet: 82 of 85



This map is reproduced from Ordnance Survey material with the permission of Her Majesty's Stationery Office (c) Crown copyright.

Unauthorised reproduction infringes Crown copyright and may lead to prosecution or civil proceedings." Cambridge City Council (Licence No. 100019730) 2006.



Sheet: 83 of 85

Item Ref: 01805





Sheet: 84 of 85



This map is reproduced from Ordnance Survey material with the permission of Her Majesty's Stationery Office (c) Crown copyright.

Unauthorised reproduction infringes Crown copyright and may lead to prosecution or civil proceedings." Cambridge City Council (Licence No. 100019730) 2006.



Sheet: 85 of 85

Item Ref: 01805

Hauxton Road Cemetery (PKS) Lych Gate Cemetery (64) - Holly (J.C. van Tol) (PLB) 8 {63} - Celtis (Nettle Tree) (PLB) ALLEN COURT

This map is reproduced from Ordnance Survey material with the permission of Her Majesty's Stationery Office (c) Crown copyright.

Unauthorised reproduction infringes Crown copyright and may lead to prosecution or civil proceedings." Cambridge City Council (Licence No. 100019730) 2006.



Cambridge CC

ARBORICULTURAL WORKS ORDER

Sheet: 1 of 3

Site Instruction

Item Ref: 01791

Location:

PLA East Road Flats

Order no/ref: 263 Contract/Client Ref:

Item created: 06 February 2022

Priority of works:

Start on/after: 07 February 2022 Complete by: 05 March 2022

Site type:

Tree/Item code Species/Work required

Quantity

| | | | /= | |
|------|------|-------|-----------|-------------|
| Last | Road | Flats | (EASTRO). | Petersfield |

| East Road Flats (EASTRO), Petersfield | |
|--|--------|
| Sgl/60 (303612) Birch (Chinese Red Barked) (Betula albosinensis 'Fascination') PLB Planting specification B (Double stake) | 1 tree |
| Sgl/61 (303616) Birch (Chinese Red Barked) (Betula albosinensis 'Fascination') PLB Planting specification B (Double stake) | 1 tree |
| Sgl/62 (303620) Birch (Chinese Red Barked) (Betula albosinensis 'Fascination') PLB Planting specification B (Double stake) | 1 tree |
| Sgl/63 (303636) Pear (Callery Cv.) (Pyrus calleryana 'Chanticleer') PLB Planting specification B (Double stake) | 1 tree |
| Sgl/64 (303640) Pear (Callery Cv.) (Pyrus calleryana 'Chanticleer') PLB Planting specification B (Double stake) | 1 tree |
| Sgl/65 (303644) Pear (Callery Cv.) (Pyrus calleryana 'Chanticleer') PLB Planting specification B (Double stake) | 1 tree |
| Sgl/66 (303624) Pear (Callery Cv.) (Pyrus calleryana 'Chanticleer') PLB Planting specification B (Double stake) | 1 tree |
| Sgl/67 (303628) Prunus (Flowering Cherry) (Prunus 'Ukon') PLB Planting specification B (Double stake) | 1 tree |
| Sgl/68 (303632) Prunus (Flowering Cherry) (Prunus 'Ukon') PLB Planting specification B (Double stake) | 1 tree |



Sheet: 3 of 3



This map is reproduced from Ordnance Survey material with the permission of Her Majesty's Stationery Office (c) Crown copyright.

Unauthorised reproduction infringes Crown copyright and may lead to prosecution or civil proceedings." Cambridge City Council (Licence No. 100019730) 2006.



Cambridge CC ARBORICULTURAL WORKS ORDER

Sheet: 1 of 2

Site Instruction

Item Ref: 01792

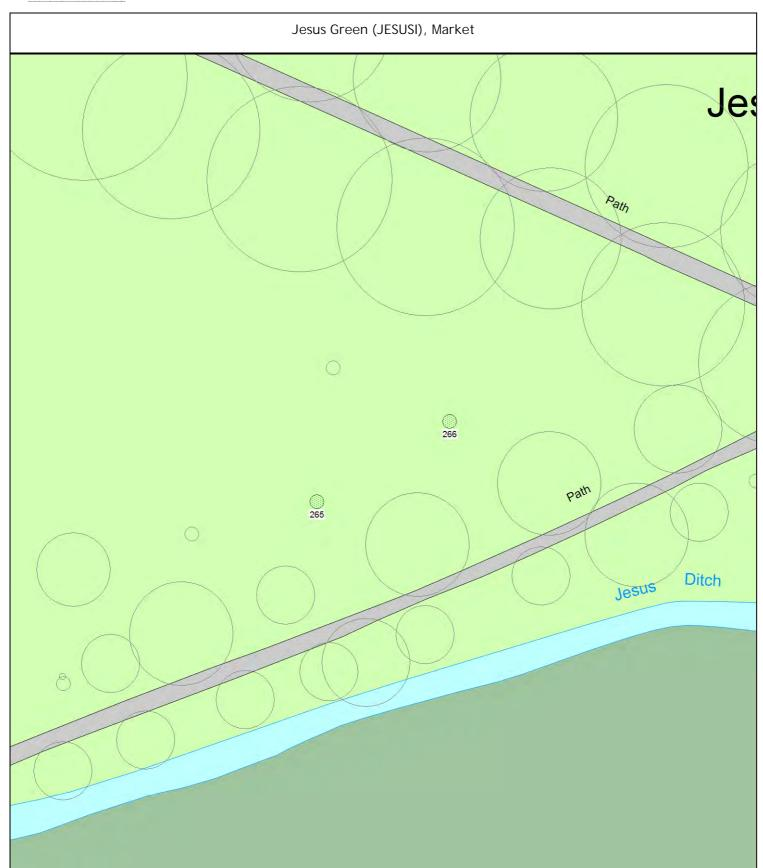
| CAMBRIDGE CITY COUNCIL | item ker. 01792 |
|---|---|
| Location: PLA Soroptomists planting Jesus Green | Order no/ref: Contract/Client Ref: Item created: 06 February 2022 |
| Site type: | Priority of works: Start on/after: Complete by: |
| Tree/Item code Species/Work required | Quantity |
| esus Green (JESUSI), Market | |
| Sgl/265 (547232) Maple (Freeman Cv.) (Acer x freem PLB Planting specification B (Double stake) [Trees for Streets] Sponsorship request #1633451927E8 | 1 tree |
| SgI/266 (547236) Maple (Freeman Cv.) (Acer x freem PLB Planting specification B (Double stake) [Trees for Streets] Sponsorship request #1633451588ZQ | nanii 'Autumn Blaze') 1 tree |
| | |
| | |
| | |
| | |
| | |
| Contractor: | |
| | |

Matthew Magrath

Issued by:



Sheet: 2 of 2



This map is reproduced from Ordnance Survey material with the permission of Her Majesty's Stationery Office (c) Crown copyright.
Unauthorised reproduction infringes Crown copyright and may lead to prosecution or civil proceedings." Cambridge City Council (Licence No. 100019730) 2006.



Cambridge CC ARBORICULTURAL WORKS ORDER

Sheet: 1 of 2
Site Instruction

Item Ref: 01793

Location:

PLA Owlstone Road [CET]

Site type:

Order no/ref: 263 Contract/Client Ref:

Item created: 07 February 2022

Priority of works:

Start on/after: 08 February 2022 Complete by: 31 March 2022

Tree/Item code Species/Work required

Quantity

Owlstone Road (OWLSTR), Newnham

Sgl/2 (539004) Maple (Field Cv.) (Acer campestre 'Elsrijk') PLB Planting specification B (Double stake)

1 tree



https://goo.gl/maps/BShQGaK4roCBNG3i9

Contractor: In house team

The tree is stored at Cherry Hinton Hall / yellow label 'owlstone road'

Issued by:

Matthew Magrath



Sheet: 2 of 2



This map is reproduced from Ordnance Survey material with the permission of Her Majesty's Stationery Office (c) Crown copyright.

Unauthorised reproduction infringes Crown copyright and may lead to prosecution or civil proceedings." Cambridge City Council (Licence No. 100019730) 2006.