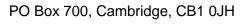


#### PLANNED TREE MAINTENANCE

| Tree Works Notif          | ication    |                        | Created   | l By: |            |  |
|---------------------------|------------|------------------------|-----------|-------|------------|--|
| Public Scrutiny           |            |                        | Date:     |       |            |  |
| Tree Works refer          | ence nur   | nber and sched         | ule title |       |            |  |
| Wards included v          | within nla | anned works:           |           |       |            |  |
|                           | within pic |                        |           |       |            |  |
| Abbey                     |            | East Chestertor        | า 📗       |       | en Ediths  |  |
| Arbury                    |            | Kings Hedges           |           | Rom   |            |  |
| Castle                    |            | Market                 |           |       | pington    |  |
| Cherry Hinton             |            | Newnham                |           | West  | Chesterton |  |
| Coleridge                 |            | Petersfield            |           |       |            |  |
| Within following Highways | Council    | service areas: Housing | <u> </u>  | Parks | S          |  |
| Size of schedule          | - based    |                        | ees inclu |       |            |  |
| Small                     |            | Medium                 |           | Large |            |  |
| ( < 10 trees)             |            | (11 - 50 trees)        |           |       | O trees)   |  |
| Brief description         | of the w   | orks                   |           |       |            |  |
|                           |            |                        |           |       |            |  |
|                           |            |                        |           |       |            |  |
|                           |            |                        |           |       |            |  |
|                           |            |                        |           |       |            |  |
|                           |            |                        |           |       |            |  |
|                           |            |                        |           |       |            |  |
|                           |            |                        |           |       |            |  |
|                           |            |                        |           |       |            |  |
|                           |            |                        |           |       |            |  |
|                           |            |                        |           |       |            |  |
|                           |            |                        |           |       |            |  |
|                           |            |                        |           |       |            |  |



www.cambridge.gov.uk • Switchboard: 01223 457000



#### **Tree Works Notification**

For tree works submitted under a 'Tree Works Notification' I refer you to Policy GM3 of the Cambridge City Council Citywide Tree Strategy 2016-2026 Part 2:

"All planned tree works will be published on the Council website and through site notices for the community to access at least 20 working days before implementation. The council sees this as an important tool for communicating to the local community about tree work planned for their area and the reasons why the works are necessary." https://www.cambridge.gov.uk/tree-strategy

The notification period will run for 20 days from the date of publication of the schedule.

The majority of the works contained within these schedules consists of minor pruning to address health and safety issues, or more significant works to remove trees that are obviously dead, dying or diseased, or replacement planting for trees that have been removed.

A brief outline of the planned works can be found in the table shown above however; full details of the planned works can be found within the attached schedules and maps.

Please note: where trees are due to be felled, these are marked on site with green tape.

#### **Public Scrutiny**

For tree works submitted for 'Public Scrutiny' A brief outline of the planned works which we wish to be publicly scrutinised can be found within the attached schedules and maps which will be available for ten working days following the date of publication.

The planned works could involve either removing healthy trees over 75mm in diameter as measured at 1.5m above ground level and/or any tree work or batch of works that will have a significant impact on the landscape character of an area as assessed by an arboricultural officer. This will include crown reductions of over 30% in branch length on trees that have not previously been reduced.

The table above provides details of the works which are open for public scrutiny, please note that some tree works schedules may contain other works in other service areas than those open to this level of scrutiny. The following details only relate to the significant works considered for scrutiny. Please note: where trees are

due to be felled, these are clearly marked on site with green tape.

I refer you to Policy GM5 of the Cambridge City Council <u>Citywide Tree Strategy</u> 2016-2026 Part 2:

"When considering tree works on City Council land, the Council will invite resident and stakeholder comment regarding the following kinds of work:

- a) Any tree work which will have a significant impact on the character of an area.
- b) Felling healthy trees of over 75mm diameter"

If you wish to make a comment about any of the works proposed, please submit them via this link: <u>Comment on a tree work schedule</u>. All unresolved objections to tree work subject to public scrutiny will be determined by the relevant Executive Councillor.



#### ARBORICULTURAL WORKS ORDER

Sheet: 1 of 57

Works Order

01782

Item Ref:

W COINCIL

Location:

TMP Abbey Additionals

Order no/ref: Contract/Client Ref:

Item created: 14 January 2022

Priority of works: Start on/after: Complete by:

Site type:

| Tree/Item code                       | Species/Work required   | Rate | Quantity | Cost |
|--------------------------------------|---|------|----------|------|
| Barnes Close (BARN                   | EC), Abbey  |      |          |      |
| •                                    | Prunus (Unspecified) (Prunus species) grass o/s 5 tree by root                                  |      | 1 tree   | 0.00 |
| Barnwell Road (BAR                   | NWR), Abbey   |      |          |      |
| SgI/7 (010848)<br>CRT C/R -          | Ash (Raywood / Claret) (Fraxinus angustifolia 'Raywood') s/o libra by 3-4m all round reduction. | ary  | 1 tree   | 0.00 |
| SgI/8 (010844)<br>RDW Rem -          | Ash (Raywood / Claret) (Fraxinus angustifolia 'Raywood') s/o libra deadwood                     | ary  | 1 tree   | 0.00 |
| SgI/10 (010852)<br>RDW Rem -         | Ash (Raywood / Claret) (Fraxinus angustifolia 'Raywood') s/o lib<br>deadwood                    | rary | 1 tree   | 0.00 |
| SgI/22 (010790)<br>RDW Rem -         | Maple (Norway) (Acer platanoides) deadwood  |      | 1 tree   | 0.00 |
| SgI/32 (010856)<br>CRR C/R -         | Prunus (Wild Cherry Cv.) (Prunus avium 'Plena') roadside by 3-4 m on low laterals over road     |      | 1 tree   | 0.00 |
| SgI/33 (010872)<br>RHG Remo<br>crowr | Ash (Common) (Fraxinus excelsior) ve - lodging branch remove snapped branch hanging in cherry   |      | 1 tree   | 0.00 |
| SgI/40 (010900)<br>RDW Rem -         | Maple (Norway) (Acer platanoides) deadwood  |      | 1 tree   | 0.00 |
| SgI/69 (011044)<br>RDW Rem -         | Maple (Norway) (Acer platanoides)<br>deadwood   |      | 1 tree   | 0.00 |



#### ARBORICULTURAL WORKS ORDER

Sheet: 2 of 57 Works Order

| Tree/Item code Species/Work required Rate   | e Quantity       | Cost         |
|---|------------------|--------------|
| SgI/71 (011052) Maple (Norway) (Acer platanoides)<br>RHG Remove - lodging branch  | 1 tree           | 0.00         |
| SgI/72 (011056) Maple (Norway) (Acer platanoides) RDW Rem - deadwood  | 1 tree           | 0.00         |
| SgI/132 (010732) Ash (Unspecified) (Fraxinus species) s/o 163<br>CRL C/R - to clear lamp by 0.5-1m<br>RDW Rem - deadwood  | 1 tree<br>1 tree | 0.00<br>0.00 |
| Sgl/152 (010956) Maple (Norway) (Acer platanoides)  CRL C/R - to clear lamp by 0.5-1m prune back branches to give clearance for light                           | 1 tree           | 0.00         |
| SgI/215 (011352) Ash (Common) (Fraxinus excelsior) see plan<br>RDW Rem - deadwood   | 1 tree           | 0.00         |
| SgI/217 (011360) Ash (Common) (Fraxinus excelsior) see plan<br>RDW Rem - deadwood   | 1 tree           | 0.00         |
| Sgl/267 (010840) Ash (Raywood / Claret) (Fraxinus angustifolia 'Raywood') s/o librar<br>RDW Rem - deadwood  | ry<br>1 tree     | 0.00         |
| Sgl/279 (012360) Prunus (Flowering Cherry) (Prunus 'Tai Haku')<br>RBR Rem - tree by root  | 1 tree           | 0.00         |
| SgI/284 (012380) Hazel (Turkish) (Corylus colurna)<br>RSK REM - stake   | 1 tree           | 0.00         |
| Dennis Road (DENNIS), Abbey   |                  |              |
| Sgl/8 (024220) Sorbus (Rowan) (Sorbus aucuparia) shubbery r/o 64/65 Dennis Rd RBR Rem - tree by root  | 1 tree           | 0.00         |
| Sgl/14 (024604) Prunus (Wild Cherry) (Prunus avium) adj 4 Dennis Rd RDW Rem - deadwood over parking bays.   | 1 tree           | 0.00         |
| Sgl/25 (024696) Prunus (Wild Cherry) (Prunus avium) s/o 26 Dennis Rd CRB C/R - to clear building by lift crown inbetween buildings. prune back from both roofs. | 1 tree           | 0.00         |



#### ARBORICULTURAL WORKS ORDER

Sheet: 3 of 57 Works Order

| Tree/Item code Species/Work required   | Rate | Quantity         | Cost         |
|--|------|------------------|--------------|
| Sgl/30 (024716) Prunus (Wild Cherry) (Prunus avium) o/s 31 Dennis Rd<br>CRL C/R - to clear lamp by 0.5-1m  |      | 1 tree           | 0.00         |
| SgI/32 (024724) Maple (Norway) (Acer platanoides) o/s 29<br>RHG Remove - lodging branch  |      | 1 tree           | 0.00         |
| Sgl/39 (024780) Prunus (Wild Cherry) (Prunus avium) r/o 31 Dennis Rd<br>RBR Rem - tree by root   |      | 1 tree           | 0.00         |
| Sgl/46 (024808) Thorn (Hybrid Cockspur) (Crataegus x lavallei) o/s 69 CRT C/R - by following limb removal, reshape crown appropriately. RHG Remove - lodging branch remove large cracked primary limb roughly facing NE. |      | 1 tree<br>1 tree | 0.00<br>0.00 |
| SgI/62 (024876) Maple (Norway) (Acer platanoides) grass area adj sub station CRL C/R - to clear lamp by 0.5-1m   |      | 1 tree           | 0.00         |
| SgI/77 (024932) Pine (Scot's) (Pinus sylvestris) o/s 7<br>RBR Rem - tree by root   |      | 1 tree           | 0.00         |
| Ditton Court (DITTOC), Abbey   |      |                  |              |
| SgI/13 (024076) Prunus (Unspecified) (Prunus species)  CRB C/R - to clear building by prune back longer branches reaching towards roof.  |      | 1 tree           | 0.00         |
| SgI/14 (024080) Birch (Paper) (Betula papyrifera) CRB C/R - to clear building by by 3m remove branches where necessary.  |      | 1 tree           | 0.00         |
| Ditton Fields (DITTOF), Abbey  |      |                  |              |
| SgI/21 (011824) Birch (Silver) (Betula pendula) o/s 100<br>RBR Rem - tree by root  |      | 1 tree           | 0.00         |
| Sgl/31 (011892) Birch (Silver) (Betula pendula) o/s 319<br>RDW Rem - deadwood  |      | 1 tree           | 0.00         |
| Sgl/35 (011904) Birch (Silver) (Betula pendula) o/s 347/349<br>RDW Rem - deadwood  |      | 1 tree           | 0.00         |



#### ARBORICULTURAL WORKS ORDER

Sheet: 4 of 57 Works Order

| Tree/Item code Species/Work required  | Rate | Quantity | Cost |
|---|------|----------|------|
| Sgl/67 (011664) Birch (Silver) (Betula pendula) o/s 49/51<br>RDW Rem - deadwood   |      | 1 tree   | 0.00 |
| Sgl/93 (011743) Birch (Silver) (Betula pendula) o/s 77 CRG C/R - gardenside by prune back branch growing towards house by 2-3m. |      | 1 tree   | 0.00 |
| Sgl/94 (011744) Birch (Silver) (Betula pendula) o/s 91<br>RDW Rem - deadwood  |      | 1 tree   | 0.00 |
| Sgl/106 (011788) Birch (Downy) (Betula pubescens) o/s 82/84 RDW Rem - deadwood  |      | 1 tree   | 0.00 |
| Ditton Walk (DITTOW), Abbey   |      |          |      |
| SgI/3 (022320) Alder (Common) (Alnus glutinosa) o/s 138 Ditton Walk CRL C/R - to clear lamp by 0.5-1m                           |      | 1 tree   | 0.00 |
| Dunsmore Close (DUNSMC), Abbey  |      |          |      |
| SgI/1 (012800) Ash (Manna) (Fraxinus ornus) r/o 9 RHG Remove - lodging branch remove snapped limb hanging over pathway.         |      | 1 tree   | 0.00 |
| Egerton Close (EGERTC), Abbey   |      |          |      |
| SgI/2 (013004) Sorbus (Unspecified) (Sorbus species) o/s 2<br>RBR Rem - tree by root  |      | 1 tree   | 0.00 |
| SgI/5 (013016) Prunus (Unspecified) (Prunus species) o/s 8/9<br>RBR Rem - tree by root  |      | 1 tree   | 0.00 |
| Fison Road (FISONR), Abbey  |      |          |      |
| Sgl/55 (024632) Lime (Small Leaved) (Tilia cordata) o/s 15-20 Fison Rd<br>RDW Rem - deadwood                                    |      | 1 tree   | 0.00 |



#### ARBORICULTURAL WORKS ORDER

Sheet: 5 of 57 Works Order

| Tree/Item code                         | Species/Work required  | ate   | Quantity         | Cost         |
|--|--|-------|------------------|--------------|
|  | D) Aleksan   |       |                  |              |
| Galfrid Road (GALFR                    | R), Abbey  |       |                  |              |
| SgI/2 (013604)<br>CRP C/R -            | Prunus (Bird Cherry) (Prunus padus) grass s/o 2 repollard  |       | 1 tree           | 0.00         |
| SgI/13 (013660)<br>RDW Rem -           | Ash (Single Leaved) (Fraxinus excelsior 'Diversifolia') o/s 18/20 (deadwood  | )1834 | 1 tree           | 0.00         |
| Garlic Row (GARLIR)                    | , Abbey  |       |                  |              |
| SgI/4 (013812)<br>CRG C/R -            | Ash (Common) (Fraxinus excelsior) SEE PLAN gardenside by 1-2 m   |       | 1 tree           | 0.00         |
| SgI/5 (013816)<br>CRG C/R -            | Ash (Common) (Fraxinus excelsior) SEE PLAN gardenside by 1-2m  |       | 1 tree           | 0.00         |
|  | Ash (Common) (Fraxinus excelsior) SEE PLAN<br>gardenside by 1-2 m<br>to clear lamp by 0.5-1m                           |       | 1 tree<br>1 tree | 0.00<br>0.00 |
| SgI/9 (013832)<br>CLW C/L - (          | Prunus (Unspecified) (Prunus species) SEE PLAN over highway to 5m lift to 5.5 to 6                                     |       | 1 tree           | 0.00         |
| Gerard Close (GERAF                    | RC), Abbey   |       |                  |              |
| SgI/1 (023400)<br>CLG C/L - (          | Lime (Unspecified) (Tilia species) grass s/o 26 Gerrard Rd gardenside to prune off low branches growing towards house. |       | 1 tree           | 0.00         |
| SgI/2 (023404)<br>CLG C/L - (<br>house | Lime (Small Leaved) (Tilia cordata) grass s/o 26 Gerrard Rd gardenside to remove limbs on building side to clear from  |       | 1 tree           | 0.00         |
|  | ve - lodging branch  |       | 1 tree           | 0.00         |
| SgI/3.1 (023468)<br>RBR Rem -          | Willow (Goat) (Salix caprea) grand close tree by root self set willow  |       | 1 tree           | 0.00         |
| SgI/11 (023460)<br>RBR Rem -           | Apple (Eating Cv.) (Malus domestica) tree by root snapped. remove tree and stake.                                      |       | 1 tree           | 0.00         |



#### ARBORICULTURAL WORKS ORDER

Sheet: 6 of 57 Works Order

| Tree/Item code Species/Work required Ra  | ate   | Quantity | Cost |
|--|-------|----------|------|
| Gerard Road (GERARR), Abbey  |       |          |      |
| Sgl/17 (014064) Sorbus (Swedish Whitebeam) (Sorbus x intermedia) s/o 25 Thorley RBR Rem - tree by root   | ye Rd | 1 tree   | 0.00 |
| Sgl/18 (014068) Prunus (Unspecified) (Prunus species) s/o 27 Thorleye Rd CRG C/R - gardenside by 2-3m over neighbouring property.  |       | 1 tree   | 0.00 |
| Sgl/19 (014072) Sorbus (Swedish Whitebeam) (Sorbus x intermedia) s/o 25 Thorley BRANC Reduce specified branch by reduce low limb with woodpecker hole to just above the hole. approx 6m. | ye Rd | 1 tree   |      |
| Hadleigh Court (HADLEC), Abbey   |       |          |      |
| Sgl/9 (024180) Prunus (Bird Cherry) (Prunus padus) shubbery r/o 3 Hadleigh Crt CRB C/R - to clear building by 2m   |       | 1 tree   | 0.00 |
| Headford Close (HEADFC), Abbey   |       |          |      |
| SgI/4 (014612) Sorbus (Unspecified) (Sorbus species) grass s/o 27 Howard Rd RDM Major deadwood remove major deadwood   |       | 1 tree   | 0.00 |
| Helen Close (HELENC), Abbey  |       |          |      |
| Sgl/5 (023680) Maple (Norway) (Acer platanoides) adj 6<br>RDW Rem - deadwood   |       | 1 tree   | 0.00 |
| Sgl/14 (023852) Lime (Small Leaved) (Tilia cordata) grass area adj Velos Walk RDW Rem - deadwood   |       | 1 tree   | 0.00 |
| Howard Close (HOWARC), Abbey   |       |          |      |
| Sgl/4 (014804) Birch (Silver) (Betula pendula) o/s 43/44 RDW Rem - deadwood  |       | 1 tree   | 0.00 |



# Cambridge CC ARBORICULTURAL WORKS ORDER

Sheet: 7 of 57

Works Order

Item Ref:

01782

| Tree/Item code Species/Work required   | Rate | Quantity         | Cost         |
|--|------|------------------|--------------|
| Howard Road (HOWARR), Abbey  |      |                  |              |
| Sgl/84 (015176) Birch (Erman's) (Betula ermanii) opp 109<br>RBR Rem - tree by root   |      | 1 tree           | 0.00         |
| SgI/86 (015188) Birch (Erman's) (Betula ermanii) o/s 112<br>RBR Rem - tree by root   |      | 1 tree           | 0.00         |
| Jack Warren Green (JACKWA), Abbey  |      |                  |              |
| Sgl/6 (015896) Birch (Himalayan) (Betula utilis) o/s 15-17<br>CRL C/R - to clear lamp by 0.5-1m                                    |      | 1 tree           | 0.00         |
| Leonard Close (LEONAC), Abbey  |      |                  |              |
| SgI/1 (024728) Maple (Norway) (Acer platanoides) end of Leonards CI<br>RDW Rem - deadwood  |      | 1 tree           | 0.00         |
| New Street (NEWSTR), Abbey   |      |                  |              |
| SgI/1 (017600) Apple (Unspecified) (Malus species) o/s flats CRB C/R - to clear building by 2-3m.                                  |      | 1 tree           | 0.00         |
| SgI/4 (017620) Lime (Small Leaved Cv.) (Tilia cordata 'Roelvo') o/s flats RBR Rem - tree by root                                   |      | 1 tree           | 0.00         |
| SgI/14 (017652) Lime (Unspecified) (Tilia species) o/s flats  CRB C/R - to clear building by 2m  CRL C/R - to clear lamp by 0.5-1m |      | 1 tree<br>1 tree | 0.00<br>0.00 |
| SgI/17 (017664) Lime (Unspecified) (Tilia species) o/s flats<br>CRL C/R - to clear lamp by 0.5-1m                                  |      | 1 tree           | 0.00         |



#### ARBORICULTURAL WORKS ORDER

Sheet: 8 of 57 Works Order

| Tree/Item code                   | Species/Work required   | Rate | Quantity | Cost |
|----------------------------------|---|------|----------|------|
| Newmarket Road (NE               | WMAR) Abbey   |      |          |      |
| ·                                |   |      |          |      |
| SgI/314 (017072)<br>CRR C/R - ro | Sorbus (Rowan) (Sorbus aucuparia) o/s 552 padside by reduce main limb over road by 2-3m.            |      | 1 tree   | 0.00 |
| SgI/361 (017252)<br>RDW Rem - c  | Maple (Sycamore) (Acer pseudoplatanus) entrance to Ditton La<br>deadwood                            | ane  | 1 tree   | 0.00 |
| Oyster Row (OYSTER)              | , Abbey   |      |          |      |
| SgI/2 (013804)<br>CRT C/R - b    | Leyland Cypress (Common) (x Cupressocyparis leylandii) SEE PLA<br>y 6-8m                            | N    | 1 tree   | 0.00 |
| Peverel Close (PEVER             | C), Abbey   |      |          |      |
| SgI/3 (004208)<br>RDW Rem - c    | Ash (Common) (Fraxinus excelsior)<br>deadwood   |      | 1 tree   | 0.00 |
| SgI/11 (004236)<br>RDW Rem - c   | Poplar (White) (Populus alba)<br>deadwood   |      | 1 tree   | 0.00 |
| SgI/12 (004264)<br>RDW Rem - c   | Plane (London) (Platanus x hispanica)<br>deadwood   |      | 1 tree   | 0.00 |
| SgI/16 (004260)<br>RDW Rem - c   | Ash (Common) (Fraxinus excelsior) 01843<br>deadwood   |      | 1 tree   | 0.00 |
| SgI/18 (004248)<br>RDW Rem - c   | Ash (Common) (Fraxinus excelsior)<br>deadwood   |      | 1 tree   | 0.00 |
| SgI/44 (004355)<br>RDM Major c   | Thorn (Hawthorn) (Crataegus monogyna)<br>leadwood remove large dead limb. marked with yellow cross. |      | 1 tree   | 0.00 |
| Peverel Road (PEVER)             | R), Abbey   |      |          |      |
| SgI/17 (018276)<br>RFR Rem - t   | Sorbus (Rowan) (Sorbus aucuparia) o/s 115<br>ree for replant  |      | 1 tree   | 0.00 |



#### ARBORICULTURAL WORKS ORDER

Sheet: 9 of 57 Works Order

| Tree/Item code Species/Work required Rate  | Quantity         | Cost |
|--|------------------|------|
| SgI/44 (018316) Ash (Unspecified) (Fraxinus species) grass o/s 134 - 144 CRL C/R - to clear lamp by 0.5-1m   | 1 tree           | 0.00 |
| SgI/76 (018464) Ash (Unspecified) (Fraxinus species) o/s 27 RDW Rem - deadwood   | 1 tree           | 0.00 |
| SgI/79 (018492) Ash (Common) (Fraxinus excelsior) s/o 17 01845<br>RDW Rem - deadwood   | 1 tree           | 0.00 |
| Sgl/94 (018532) Ash (Raywood / Claret) (Fraxinus angustifolia 'Raywood') grass o/s 42 RDW Rem - deadwood   | 2 - 64<br>1 tree | 0.00 |
| Rachel Close (RACHEC), Abbey   |                  |      |
| SgI/1 (023708) Lime (Small Leaved) (Tilia cordata) s/o 34<br>CRL C/R - to clear lamp by 0.5-1m   | 1 tree           | 0.00 |
| Sgl/8 (023732) Maple (Norway) (Acer platanoides) o/s 1 Rachel Cl<br>RDW Rem - deadwood   | 1 tree           | 0.00 |
| Sgl/9 (023724) Maple (Norway) (Acer platanoides) opp 4 Helen Cl<br>RDW Rem - deadwood  | 1 tree           | 0.00 |
| SgI/10 (023728) Maple (Norway) (Acer platanoides) opp 4 Helen CI<br>RDW Rem - deadwood   | 1 tree           | 0.00 |
| Sgl/15 (023824) Maple (Norway) (Acer platanoides) s/o 47 Anns Rd<br>RDW Rem - deadwood   | 1 tree           | 0.00 |
| Sgl/17 (023756) Pine (Scot's) (Pinus sylvestris) r/o Rachel CI adj Ditton Lane CRB C/R - to clear building by remove branches growing cloest to house. | 1 tree           | 0.00 |
| Sgl/24 (023788) Maple (Norway) (Acer platanoides) r/o Rachel Cl adj Ditton Lane CRL C/R - to clear lamp by 0.5-1m                                      | 1 tree           | 0.00 |
| Rawlyn Close (RAWLYC), Abbey   |                  |      |
| SgI/3 (019004) Sorbus (Unspecified) (Sorbus species) o/s 14<br>RDW Rem - deadwood  | 1 tree           | 0.00 |



#### ARBORICULTURAL WORKS ORDER

Sheet: 10 of 57 Works Order

| Tree/Item code                  | Species/Work required  | Rate     | Quantity         | Cost |
|---------------------------------|--|----------|------------------|------|
| Rawlyn Court (RAWLY             | D), Abbey  |          |                  |      |
| SgI/2 (019296)<br>CRL C/R - to  | Prunus (Wild Cherry Cv.) (Prunus avium 'Plena') Rawlyn Crt o clear lamp by 0.5-1m prune back from light in alleyway.  Ty at base of tree sever all ivy |          | 1 tree<br>1 tree | 0.00 |
| Rawlyn Road (RAWLYI             | R), Abbey  |          |                  |      |
| _                               | Sorbus (Rowan Cv.) (Sorbus aucuparia 'Beissneri') o/s 9 nove snapped limb facing lamp post   |          | 1 tree           | 0.00 |
| SgI/3 (019260)<br>RDW Rem - d   | Beech (Common) (Fagus sylvatica) island<br>eadwood   |          | 1 tree           | 0.00 |
| -                               | Beech (Common) (Fagus sylvatica) island<br>o clear BT wire by 0.5m   |          | 1 tree           | 0.00 |
| SgI/8 (019276)<br>RDW Rem - d   | Beech (Common) (Fagus sylvatica) island<br>eadwood   |          | 1 tree           | 0.00 |
| Rayson Way (RAYSOW              | ), Abbey   |          |                  |      |
| SgI/15 (019656)<br>RDW Rem - d  | Beech (Common) (Fagus sylvatica) island<br>eadwood   |          | 1 tree           | 0.00 |
| SgI/22 (019648)<br>RDW Rem - d  | Beech (Common) (Fagus sylvatica) island eadwood Remove all major deadwood throughout canopy.   |          | 1 tree           | 0.00 |
| SgI/26 (019640)<br>CRL C/R - tc | Hornbeam (Fastigiate) (Carpinus betulus 'Fastigiata') o/s 15 oclear lamp by 0.5-1m prune back from lamp.   |          | 1 tree           | 0.00 |
| River Lane (RIVERL),            | Abbey  |          |                  |      |
| SgI/3 (020008)<br>RPC Rem - e   | False Acacia (Common) (Robinia pseudoacacia) shrub bed r/o picormics remove basal epi in shrub bed   | Stevenso | n Crt<br>1 tree  | 0.00 |



#### ARBORICULTURAL WORKS ORDER

Sheet: 11 of 57 Works Order

| Tree/Item code                         | Species/Work required   | Rate | Quantity | Cost |
|--|---|------|----------|------|
| Riverside (RIVERS), A                  | Abbey   |      |          |      |
| SgI/8 (020464)<br>RBR Rem -            | Birch (Kashmir) (Betula utilis var. jacquemontii) tree by root  |      | 1 tree   | 0.00 |
| Silverwood Close (SI                   | LVEC), Abbey  |      |          |      |
| SgI/23 (020672)<br>RLB Rem -<br>tree c | Pride of India (Common) (Koelreuteria paniculata) o/s 55 lower branch lowest branch over highway. marked with yellow rayon. |      | 1 tree   | 0.00 |
| Stanesfield Close (ST                  | ΓANEC), Abbey   |      |          |      |
| SgI/1 (021000)<br>RDW Rem -            | Birch (Silver) (Betula pendula) s/o 19 S'field Rd deadwood near lamp  |      | 1 tree   | 0.00 |
| Thorleye Road (THO                     | RLR), Abbey   |      |          |      |
| SgI/2 (021804)<br>CRW C/R -            | Sorbus (Rowan) (Sorbus aucuparia) grass o/s 3 to clear BT wire by 0.5m  |      | 1 tree   | 0.00 |
| SgI/4 (021808)<br>CRW C/R -            | Sorbus (Rowan) (Sorbus aucuparia) grass o/s 1 to clear BT wire by 0.5m  |      | 1 tree   | 0.00 |
| SgI/6.1 (026404)<br>RBR Rem -          | Prunus (Wild Cherry) (Prunus avium) outside 6 thorleye road tree by root  |      | 1 tree   | 0.00 |
| SgI/25 (021884)<br>CRG C/R -           | Prunus (Unspecified) (Prunus species) o/s 35/37<br>gardenside by prune around telephone wires by approx 2-3m.               |      | 1 tree   | 0.00 |
| SgI/26 (021888)<br>RDW Rem -           | Prunus (Wild Cherry) (Prunus avium) o/s 40/42 deadwood  |      | 1 tree   | 0.00 |
| SgI/33 (026400)<br>RBR Rem -           | Willow (Goat) (Salix caprea) thorleye road on property bound tree by root self set  | ary  | 1 tree   | 0.00 |



#### ARBORICULTURAL WORKS ORDER

Sheet: 12 of 57 Works Order

| Tree/Item code Species/Work required Rate   | e Quantity       | Cost |
|---|------------------|------|
| Wadloes Road (WADLOR), Abbey  |                  |      |
| SgI/2 (022204) Sorbus (Rowan) (Sorbus aucuparia) o/s 15<br>RBR Rem - tree by root                         | 1 tree           | 0.00 |
| SgI/18 (022704) Maple (Norway) (Acer platanoides) RDW Rem - deadwood                                      | 1 tree           | 0.00 |
| SgI/20 (022696) Sorbus (Unspecified) (Sorbus species) RBR Rem - tree by root                              | 1 tree           | 0.00 |
| SgI/27 (022668) Maple (Norway) (Acer platanoides)<br>RDW Rem - deadwood                                   | 1 tree           | 0.00 |
| SgI/29 (022660) Maple (Norway) (Acer platanoides) RDW Rem - deadwood over hanging pathway.                | 1 tree           | 0.00 |
| SgI/30 (022656) Maple (Norway) (Acer platanoides) RDW Rem - deadwood overhanging pathway.                 | 1 tree           | 0.00 |
| SgI/68 (022496) Maple (Norway) (Acer platanoides) RDW Rem - deadwood                                      | 1 tree           | 0.00 |
| Sgl/90 (022412) Prunus (Japanese Cherry Cv.) (Prunus serrulata 'Sunset Boulevard') RBR Rem - tree by root | o/s 55<br>1 tree | 0.00 |
| Whitehill Road (WHITER), Abbey  |                  |      |
| SgI/6 (022816) Sorbus (Rowan) (Sorbus aucuparia) o/s 142<br>RBR Rem - tree by root                        | 1 tree           | 0.00 |
| SgI/7 (022820) Sorbus (Rowan) (Sorbus aucuparia) o/s 77<br>RBR Rem - tree by root                         | 1 tree           | 0.00 |
| SgI/12 (022832) Birch (Silver) (Betula pendula) o/s 136<br>RDW Rem - deadwood remove major deadwood.      | 1 tree           | 0.00 |
| SgI/14 (022840) Sorbus (Rowan) (Sorbus aucuparia) opp 132/134<br>RBR Rem - tree by root                   | 1 tree           | 0.00 |



#### ARBORICULTURAL WORKS ORDER

Sheet: 13 of 57 Works Order

Item Ref: 01782

| Tree/Item code Species/Work required  | Rate | Quantity | Cost |
|---|------|----------|------|
| SgI/62 (023104) Maple (Unspecified) (Acer species) o/s 58<br>CRL C/R - to clear lamp by 0.5-1m remove branches in front of lamp |      | 1 tree   | 0.00 |
| SgI/71 (022992) Sorbus (Unspecified) (Sorbus species) o/s 33 RBR Rem - tree by root   |      | 1 tree   | 0.00 |
| SgI/82 (023256) Walnut (Common) (Juglans regia) CRB C/R - to clear building by prune back from holyoake court by 2-3 m          |      | 1 tree   | 0.00 |

#### Expenditure code analysis :-

Expenditure code not specified

Schedule item analysis :-

| CLG | C/L - gardenside to            | 2 trees @ 0.00  |
|-----|--------------------------------|-----------------|
| CLW | C/L - over highway to 5m       | 1 tree @ 0.00   |
| COC | C/O                            | 1 tree @ 0.00   |
| CRB | C/R - to clear building by     | 8 trees @ 0.00  |
| CRG | C/R - gardenside by            | 6 trees @ 0.00  |
| CRL | C/R - to clear lamp by 0.5-1m  | 15 trees @ 0.00 |
| CRP | C/R - repollard                | 1 tree @ 0.00   |
| CRR | C/R - roadside by              | 2 trees @ 0.00  |
| CRT | C/R - by                       | 3 trees @ 0.00  |
| CRW | C/R - to clear BT wire by 0.5m | 3 trees @ 0.00  |
| RBR | Rem - tree by root             | 24 trees @ 0.00 |
| RDM | Major deadwood                 | 2 trees @ 0.00  |
| RDW | Rem - deadwood                 | 48 trees @ 0.00 |
| RFR | Rem - tree for replant         | 1 tree @ 0.00   |
| RHG | Remove - lodging branch        | 6 trees @ 0.00  |
| RLB | Rem - lower branch             | 1 tree @ 0.00   |
| RPC | Rem - epicormics               | 1 tree @ 0.00   |
| RSK | REM - stake                    | 1 tree @ 0.00   |

Contractor: Total cost: 0.00

Issued by:

Jake Camilleri



Sheet: 14 of 57

Item Ref: 01782

# Barnes Close (BARNEC), Abbey PEVEREL 07 38 BARNES CLOSE 79 9 8 11

This map is reproduced from Ordnance Survey material with the permission of Her Majesty's Stationery Office (c) Crown copyright.

Unauthorised reproduction infringes Crown copyright and may lead to prosecution or civil proceedings." Cambridge City Council (Licence No. 100019730) 2006.



Sheet: 15 of 57

Item Ref: 01782

# Barnwell Road (BARNWR), Abbey 40 152 215

This map is reproduced from Ordnance Survey material with the permission of Her Majesty's Stationery Office (c) Crown copyright.

Unauthorised reproduction infringes Crown copyright and may lead to prosecution or civil proceedings." Cambridge City Council (Licence No. 100019730) 2006.



Sheet: 16 of 57



This map is reproduced from Ordnance Survey material with the permission of Her Majesty's Stationery Office (c) Crown copyright.

Unauthorised reproduction infringes Crown copyright and may lead to prosecution or civil proceedings." Cambridge City Council (Licence No. 100019730) 2006.



Sheet: 17 of 57



This map is reproduced from Ordnance Survey material with the permission of Her Majesty's Stationery Office (c) Crown copyright.

Unauthorised reproduction infringes Crown copyright and may lead to prosecution or civil proceedings." Cambridge City Council (Licence No. 100019730) 2006.



Sheet: 18 of 57



This map is reproduced from Ordnance Survey material with the permission of Her Majesty's Stationery Office (c) Crown copyright.

Unauthorised reproduction infringes Crown copyright and may lead to prosecution or civil proceedings." Cambridge City Council (Licence No. 100019730) 2006.



Sheet: 19 of 57

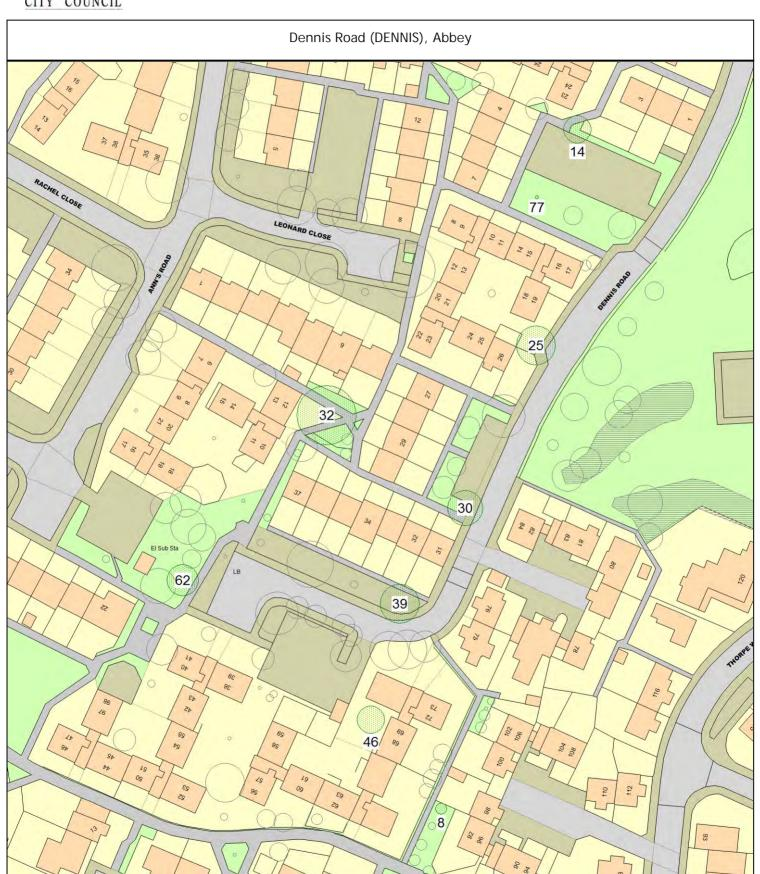


This map is reproduced from Ordnance Survey material with the permission of Her Majesty's Stationery Office (c) Crown copyright.

Unauthorised reproduction infringes Crown copyright and may lead to prosecution or civil proceedings." Cambridge City Council (Licence No. 100019730) 2006.



Sheet: 20 of 57

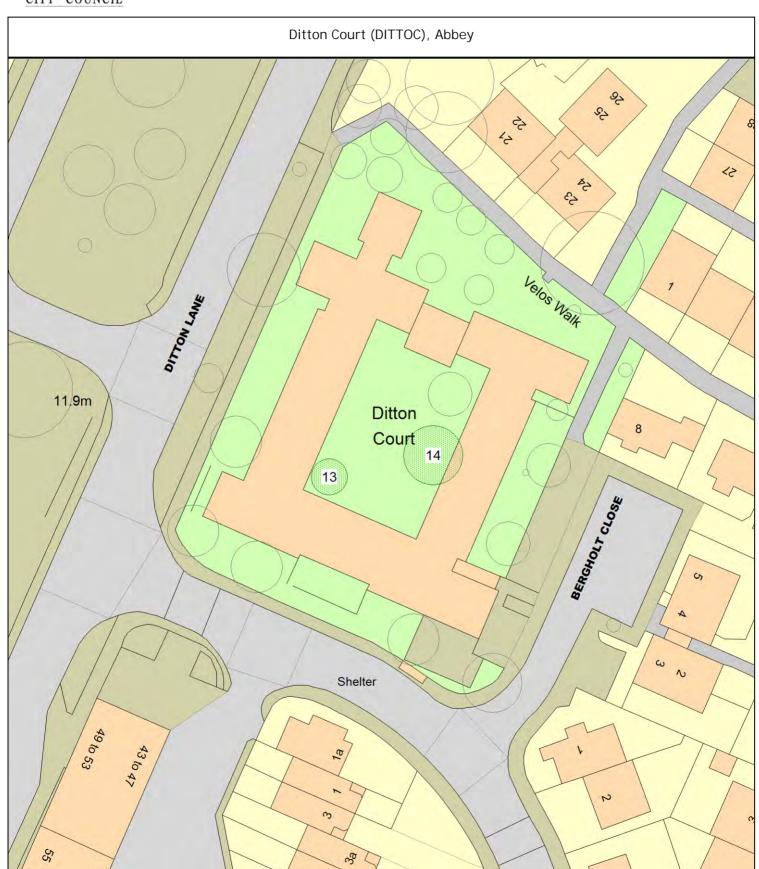


This map is reproduced from Ordnance Survey material with the permission of Her Majesty's Stationery Office (c) Crown copyright.

Unauthorised reproduction infringes Crown copyright and may lead to prosecution or civil proceedings." Cambridge City Council (Licence No. 100019730) 2006.



Sheet: 21 of 57



This map is reproduced from Ordnance Survey material with the permission of Her Majesty's Stationery Office (c) Crown copyright.

Unauthorised reproduction infringes Crown copyright and may lead to prosecution or civil proceedings." Cambridge City Council (Licence No. 100019730) 2006.



Sheet: 22 of 57



This map is reproduced from Ordnance Survey material with the permission of Her Majesty's Stationery Office (c) Crown copyright.

Unauthorised reproduction infringes Crown copyright and may lead to prosecution or civil proceedings." Cambridge City Council (Licence No. 100019730) 2006.



Sheet: 23 of 57



This map is reproduced from Ordnance Survey material with the permission of Her Majesty's Stationery Office (c) Crown copyright.

Unauthorised reproduction infringes Crown copyright and may lead to prosecution or civil proceedings." Cambridge City Council (Licence No. 100019730) 2006.



Sheet: 24 of 57

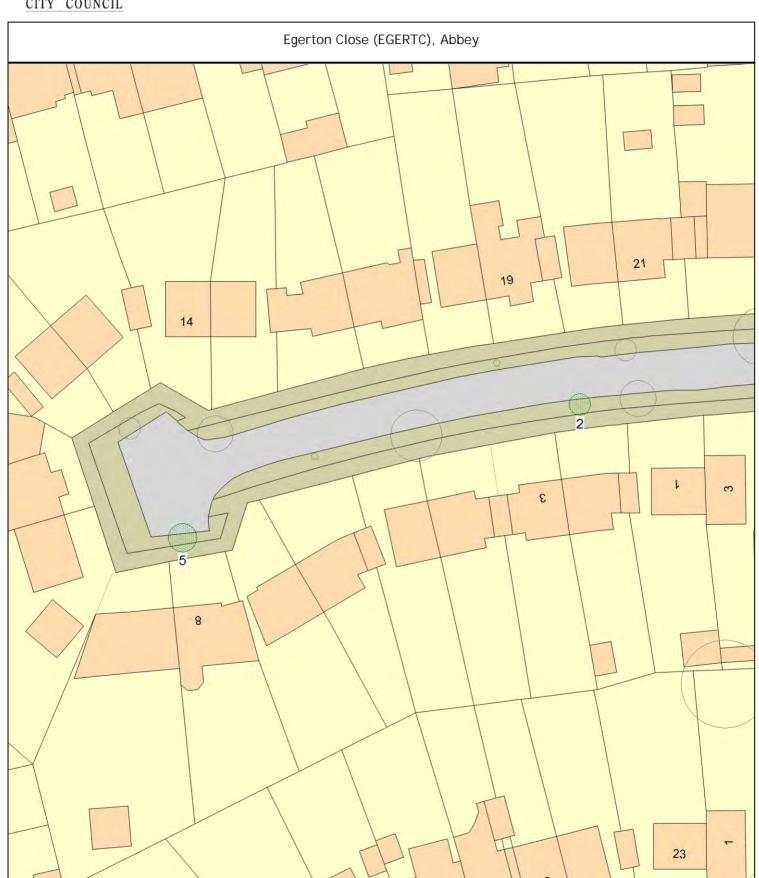


This map is reproduced from Ordnance Survey material with the permission of Her Majesty's Stationery Office (c) Crown copyright.

Unauthorised reproduction infringes Crown copyright and may lead to prosecution or civil proceedings." Cambridge City Council (Licence No. 100019730) 2006.



Sheet: 25 of 57



This map is reproduced from Ordnance Survey material with the permission of Her Majesty's Stationery Office (c) Crown copyright.

Unauthorised reproduction infringes Crown copyright and may lead to prosecution or civil proceedings." Cambridge City Council (Licence No. 100019730) 2006.



Sheet: 26 of 57



This map is reproduced from Ordnance Survey material with the permission of Her Majesty's Stationery Office (c) Crown copyright.

Unauthorised reproduction infringes Crown copyright and may lead to prosecution or civil proceedings." Cambridge City Council (Licence No. 100019730) 2006.



Sheet: 27 of 57



This map is reproduced from Ordnance Survey material with the permission of Her Majesty's Stationery Office (c) Crown copyright.

Unauthorised reproduction infringes Crown copyright and may lead to prosecution or civil proceedings." Cambridge City Council (Licence No. 100019730) 2006.



Sheet: 28 of 57



This map is reproduced from Ordnance Survey material with the permission of Her Majesty's Stationery Office (c) Crown copyright.

Unauthorised reproduction infringes Crown copyright and may lead to prosecution or civil proceedings." Cambridge City Council (Licence No. 100019730) 2006.



Sheet: 29 of 57



This map is reproduced from Ordnance Survey material with the permission of Her Majesty's Stationery Office (c) Crown copyright.

Unauthorised reproduction infringes Crown copyright and may lead to prosecution or civil proceedings." Cambridge City Council (Licence No. 100019730) 2006.



Sheet: 30 of 57



This map is reproduced from Ordnance Survey material with the permission of Her Majesty's Stationery Office (c) Crown copyright.

Unauthorised reproduction infringes Crown copyright and may lead to prosecution or civil proceedings." Cambridge City Council (Licence No. 100019730) 2006.



Sheet: 31 of 57



This map is reproduced from Ordnance Survey material with the permission of Her Majesty's Stationery Office (c) Crown copyright.

Unauthorised reproduction infringes Crown copyright and may lead to prosecution or civil proceedings." Cambridge City Council (Licence No. 100019730) 2006.



Sheet: 32 of 57



This map is reproduced from Ordnance Survey material with the permission of Her Majesty's Stationery Office (c) Crown copyright.

Unauthorised reproduction infringes Crown copyright and may lead to prosecution or civil proceedings." Cambridge City Council (Licence No. 100019730) 2006.



Sheet: 33 of 57



This map is reproduced from Ordnance Survey material with the permission of Her Majesty's Stationery Office (c) Crown copyright.

Unauthorised reproduction infringes Crown copyright and may lead to prosecution or civil proceedings." Cambridge City Council (Licence No. 100019730) 2006.



Sheet: 34 of 57

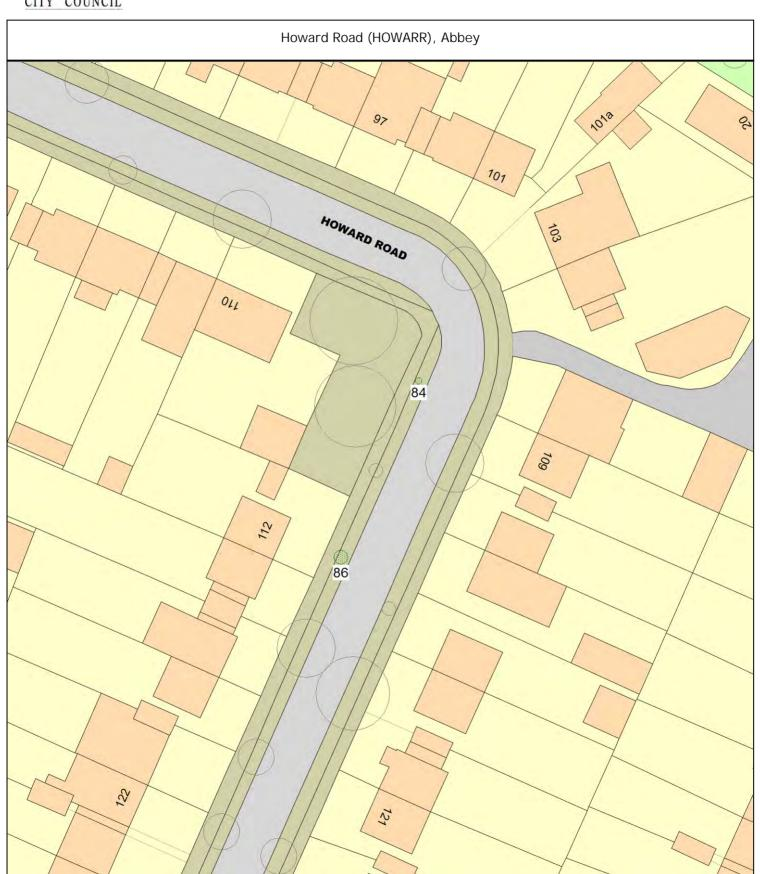


This map is reproduced from Ordnance Survey material with the permission of Her Majesty's Stationery Office (c) Crown copyright.

Unauthorised reproduction infringes Crown copyright and may lead to prosecution or civil proceedings." Cambridge City Council (Licence No. 100019730) 2006.



Sheet: 35 of 57



This map is reproduced from Ordnance Survey material with the permission of Her Majesty's Stationery Office (c) Crown copyright.

Unauthorised reproduction infringes Crown copyright and may lead to prosecution or civil proceedings." Cambridge City Council (Licence No. 100019730) 2006.



Sheet: 36 of 57



This map is reproduced from Ordnance Survey material with the permission of Her Majesty's Stationery Office (c) Crown copyright.

Unauthorised reproduction infringes Crown copyright and may lead to prosecution or civil proceedings." Cambridge City Council (Licence No. 100019730) 2006.



Sheet: 37 of 57

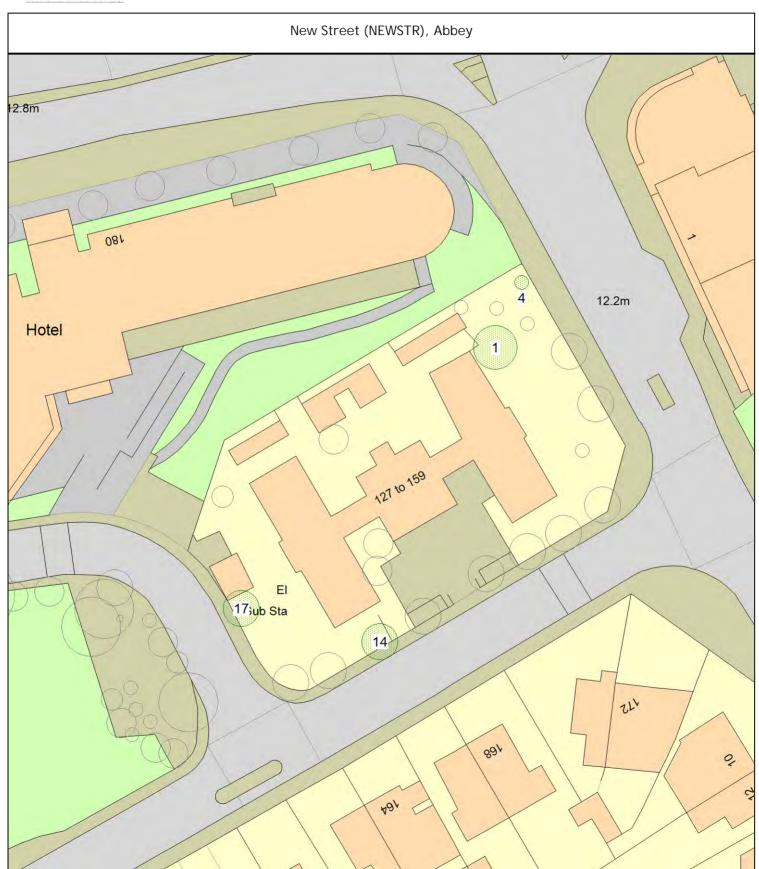


This map is reproduced from Ordnance Survey material with the permission of Her Majesty's Stationery Office (c) Crown copyright.

Unauthorised reproduction infringes Crown copyright and may lead to prosecution or civil proceedings." Cambridge City Council (Licence No. 100019730) 2006.



Sheet: 38 of 57



This map is reproduced from Ordnance Survey material with the permission of Her Majesty's Stationery Office (c) Crown copyright.

Unauthorised reproduction infringes Crown copyright and may lead to prosecution or civil proceedings." Cambridge City Council (Licence No. 100019730) 2006.



Sheet: 39 of 57

Item Ref: 01782

## CITY COUNCIL Newmarket Road (NEWMAR), Abbey 361

This map is reproduced from Ordnance Survey material with the permission of Her Majesty's Stationery Office (c) Crown copyright.

Unauthorised reproduction infringes Crown copyright and may lead to prosecution or civil proceedings." Cambridge City Council (Licence No. 100019730) 2006.



Sheet: 40 of 57

Item Ref: 01782

# Newmarket Road (NEWMAR), Abbey (1) 361

This map is reproduced from Ordnance Survey material with the permission of Her Majesty's Stationery Office (c) Crown copyright.

Unauthorised reproduction infringes Crown copyright and may lead to prosecution or civil proceedings." Cambridge City Council (Licence No. 100019730) 2006.



Sheet: 41 of 57



This map is reproduced from Ordnance Survey material with the permission of Her Majesty's Stationery Office (c) Crown copyright.

Unauthorised reproduction infringes Crown copyright and may lead to prosecution or civil proceedings." Cambridge City Council (Licence No. 100019730) 2006.



Sheet: 42 of 57

Item Ref: 01782

# Newmarket Road (NEWMAR), Abbey (3)

This map is reproduced from Ordnance Survey material with the permission of Her Majesty's Stationery Office (c) Crown copyright.

Unauthorised reproduction infringes Crown copyright and may lead to prosecution or civil proceedings." Cambridge City Council (Licence No. 100019730) 2006.



Sheet: 43 of 57



This map is reproduced from Ordnance Survey material with the permission of Her Majesty's Stationery Office (c) Crown copyright.

Unauthorised reproduction infringes Crown copyright and may lead to prosecution or civil proceedings." Cambridge City Council (Licence No. 100019730) 2006.



Sheet: 44 of 57



This map is reproduced from Ordnance Survey material with the permission of Her Majesty's Stationery Office (c) Crown copyright.

Unauthorised reproduction infringes Crown copyright and may lead to prosecution or civil proceedings." Cambridge City Council (Licence No. 100019730) 2006.



Sheet: 45 of 57

Item Ref: 01782

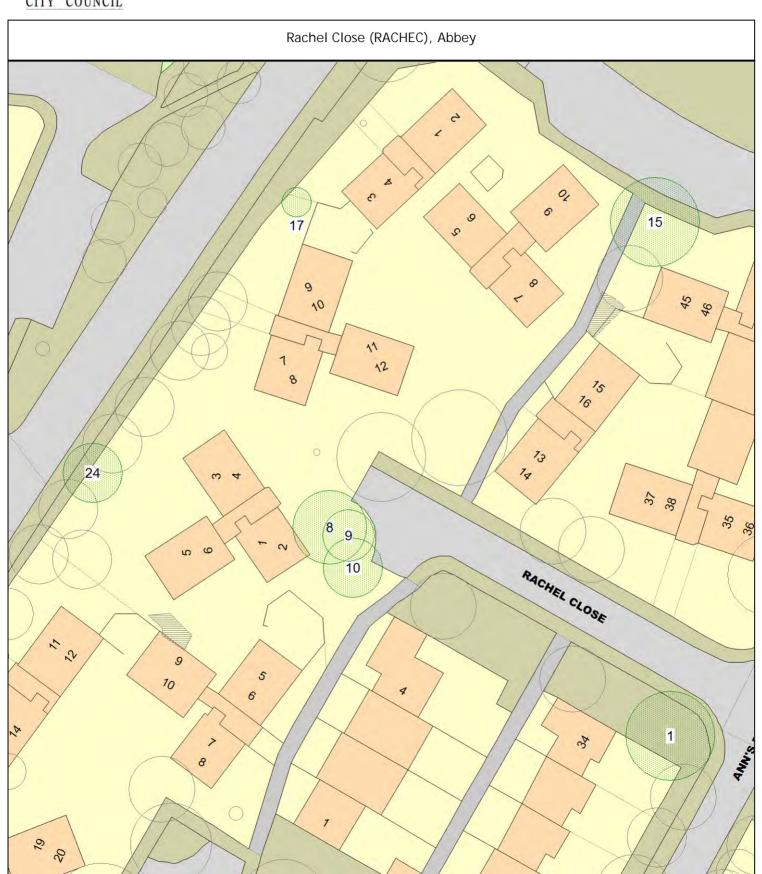
## Peverel Road (PEVERR), Abbey 76

This map is reproduced from Ordnance Survey material with the permission of Her Majesty's Stationery Office (c) Crown copyright.

Unauthorised reproduction infringes Crown copyright and may lead to prosecution or civil proceedings." Cambridge City Council (Licence No. 100019730) 2006.



Sheet: 46 of 57

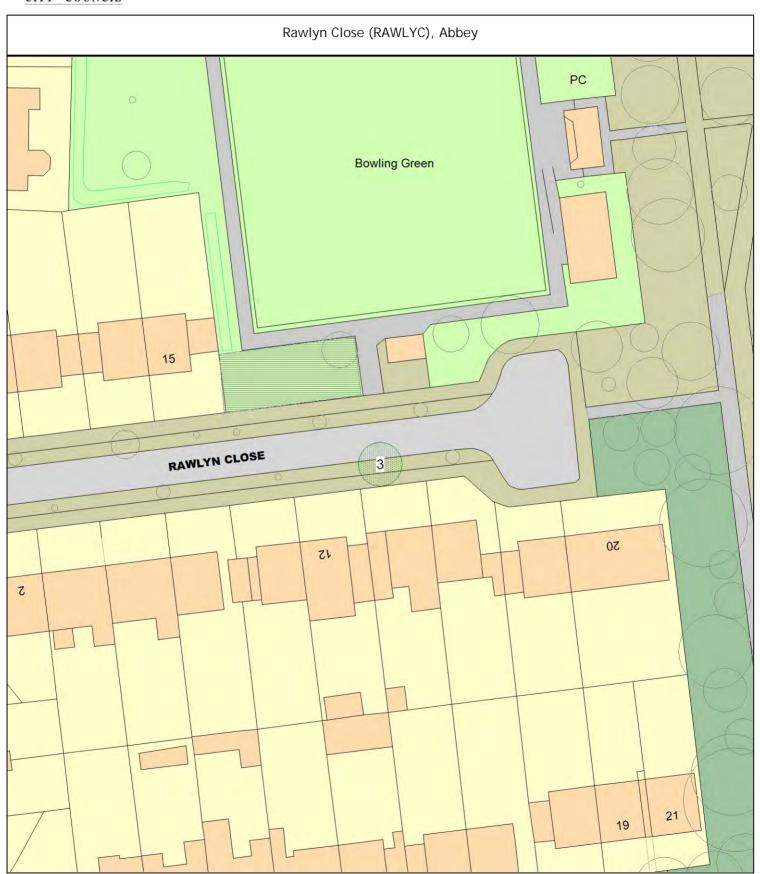


This map is reproduced from Ordnance Survey material with the permission of Her Majesty's Stationery Office (c) Crown copyright.

Unauthorised reproduction infringes Crown copyright and may lead to prosecution or civil proceedings." Cambridge City Council (Licence No. 100019730) 2006.



Sheet: 47 of 57



This map is reproduced from Ordnance Survey material with the permission of Her Majesty's Stationery Office (c) Crown copyright.

Unauthorised reproduction infringes Crown copyright and may lead to prosecution or civil proceedings." Cambridge City Council (Licence No. 100019730) 2006.



Sheet: 48 of 57



This map is reproduced from Ordnance Survey material with the permission of Her Majesty's Stationery Office (c) Crown copyright.

Unauthorised reproduction infringes Crown copyright and may lead to prosecution or civil proceedings." Cambridge City Council (Licence No. 100019730) 2006.



Sheet: 49 of 57



This map is reproduced from Ordnance Survey material with the permission of Her Majesty's Stationery Office (c) Crown copyright.

Unauthorised reproduction infringes Crown copyright and may lead to prosecution or civil proceedings." Cambridge City Council (Licence No. 100019730) 2006.



Sheet: 50 of 57



This map is reproduced from Ordnance Survey material with the permission of Her Majesty's Stationery Office (c) Crown copyright.

Unauthorised reproduction infringes Crown copyright and may lead to prosecution or civil proceedings." Cambridge City Council (Licence No. 100019730) 2006.



Sheet: 51 of 57

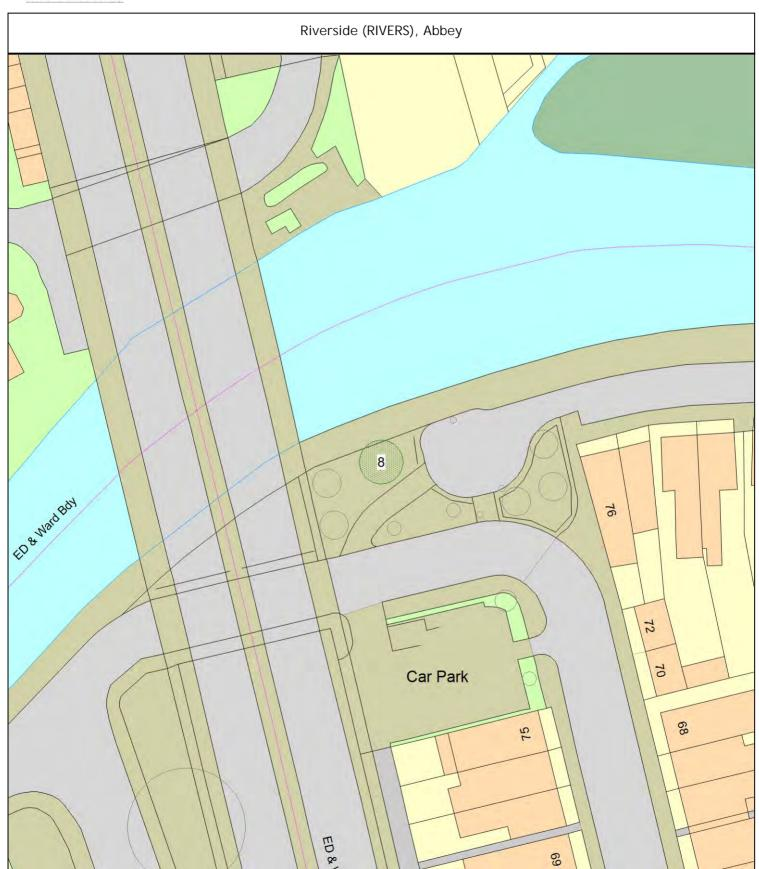


This map is reproduced from Ordnance Survey material with the permission of Her Majesty's Stationery Office (c) Crown copyright.

Unauthorised reproduction infringes Crown copyright and may lead to prosecution or civil proceedings." Cambridge City Council (Licence No. 100019730) 2006.



Sheet: 52 of 57

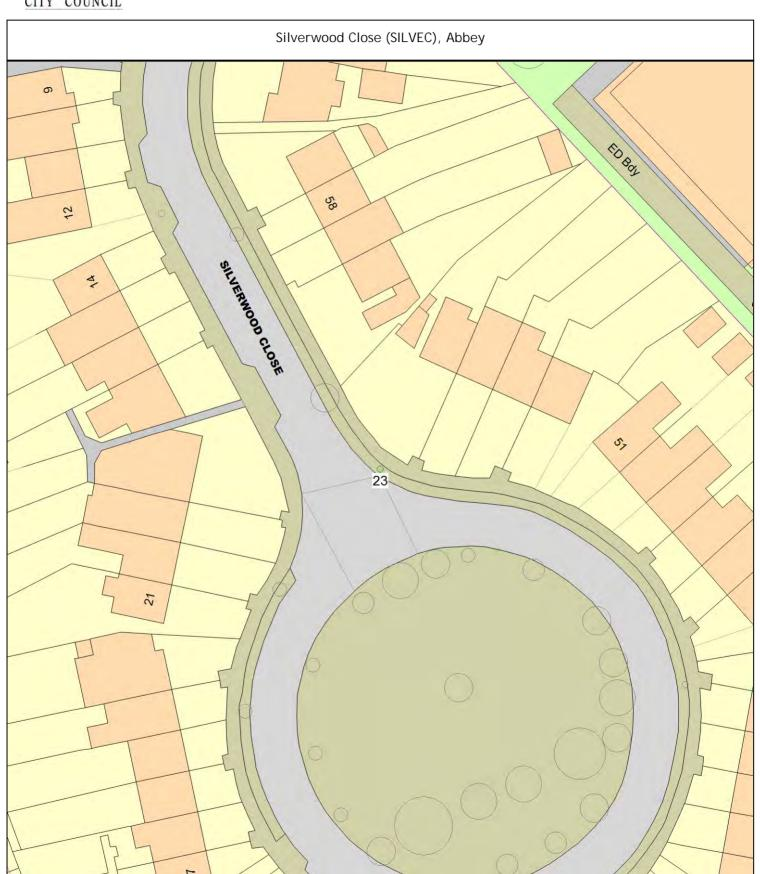


This map is reproduced from Ordnance Survey material with the permission of Her Majesty's Stationery Office (c) Crown copyright.

Unauthorised reproduction infringes Crown copyright and may lead to prosecution or civil proceedings." Cambridge City Council (Licence No. 100019730) 2006.



Sheet: 53 of 57

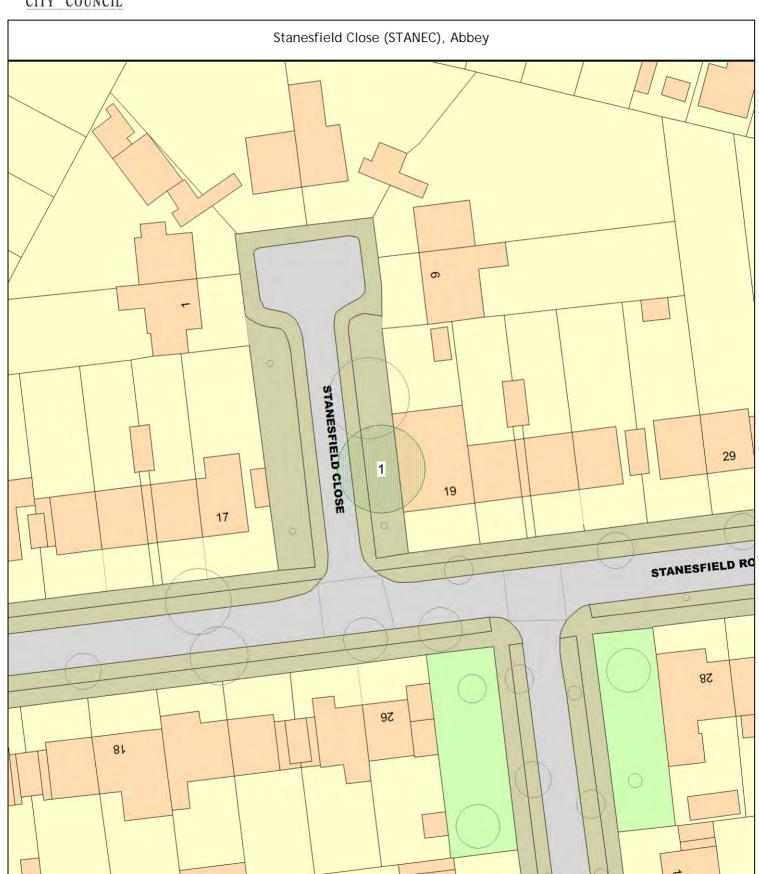


This map is reproduced from Ordnance Survey material with the permission of Her Majesty's Stationery Office (c) Crown copyright.

Unauthorised reproduction infringes Crown copyright and may lead to prosecution or civil proceedings." Cambridge City Council (Licence No. 100019730) 2006.



Sheet: 54 of 57



This map is reproduced from Ordnance Survey material with the permission of Her Majesty's Stationery Office (c) Crown copyright.

Unauthorised reproduction infringes Crown copyright and may lead to prosecution or civil proceedings." Cambridge City Council (Licence No. 100019730) 2006.



Sheet: 55 of 57



This map is reproduced from Ordnance Survey material with the permission of Her Majesty's Stationery Office (c) Crown copyright.

Unauthorised reproduction infringes Crown copyright and may lead to prosecution or civil proceedings." Cambridge City Council (Licence No. 100019730) 2006.



Sheet: 56 of 57

Item Ref: 01782

## Wadloes Road (WADLOR), Abbey 30 29 27 20

This map is reproduced from Ordnance Survey material with the permission of Her Majesty's Stationery Office (c) Crown copyright.

Unauthorised reproduction infringes Crown copyright and may lead to prosecution or civil proceedings." Cambridge City Council (Licence No. 100019730) 2006.



Sheet: 57 of 57



This map is reproduced from Ordnance Survey material with the permission of Her Majesty's Stationery Office (c) Crown copyright.

Unauthorised reproduction infringes Crown copyright and may lead to prosecution or civil proceedings." Cambridge City Council (Licence No. 100019730) 2006.