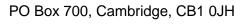


## PLANNED TREE MAINTENANCE

Tree Works Notification			Created	l By:		
Public Scrutiny			Date:			
Tree Works reference number and schedule title						
Wards included v	within nla	anned works:				
	Within pie					
Abbey		East Chestertor	า		en Ediths	
Arbury		Kings Hedges		Rom		
Castle		Market			pington	
Cherry Hinton		Newnham		West	Chesterton	
Coleridge		Petersfield				
Within following Highways	Council	service areas: Housing		Parks	S	
Size of schedule	- based		ees incl			
Small		Medium		Large		
( < 10 trees)		(11 - 50 trees)			O trees)	
Brief description	of the w	orks				



www.cambridge.gov.uk • Switchboard: 01223 457000



### **Tree Works Notification**

For tree works submitted under a 'Tree Works Notification' I refer you to Policy GM3 of the Cambridge City Council Citywide Tree Strategy 2016-2026 Part 2:

"All planned tree works will be published on the Council website and through site notices for the community to access at least 20 working days before implementation. The council sees this as an important tool for communicating to the local community about tree work planned for their area and the reasons why the works are necessary." https://www.cambridge.gov.uk/tree-strategy

The notification period will run for 20 days from the date of publication of the schedule.

The majority of the works contained within these schedules consists of minor pruning to address health and safety issues, or more significant works to remove trees that are obviously dead, dying or diseased, or replacement planting for trees that have been removed.

A brief outline of the planned works can be found in the table shown above however; full details of the planned works can be found within the attached schedules and maps.

Please note: where trees are due to be felled, these are marked on site with green tape.

### **Public Scrutiny**

For tree works submitted for 'Public Scrutiny' A brief outline of the planned works which we wish to be publicly scrutinised can be found within the attached schedules and maps which will be available for ten working days following the date of publication.

The planned works could involve either removing healthy trees over 75mm in diameter as measured at 1.5m above ground level and/or any tree work or batch of works that will have a significant impact on the landscape character of an area as assessed by an arboricultural officer. This will include crown reductions of over 30% in branch length on trees that have not previously been reduced.

The table above provides details of the works which are open for public scrutiny, please note that some tree works schedules may contain other works in other service areas than those open to this level of scrutiny. The following details only relate to the significant works considered for scrutiny. Please note: where trees are

due to be felled, these are clearly marked on site with green tape.

I refer you to Policy GM5 of the Cambridge City Council <u>Citywide Tree Strategy</u> 2016-2026 Part 2:

"When considering tree works on City Council land, the Council will invite resident and stakeholder comment regarding the following kinds of work:

- a) Any tree work which will have a significant impact on the character of an area.
- b) Felling healthy trees of over 75mm diameter"

If you wish to make a comment about any of the works proposed, please submit them via this link: <u>Comment on a tree work schedule</u>. All unresolved objections to tree work subject to public scrutiny will be determined by the relevant Executive Councillor.



### ARBORICULTURAL WORKS ORDER

Sheet: 1 of 18 Works Order

Item Ref: 01783

Location:

LWO January 22

Order no/ref:

Contract/Client Ref:

Item created: 14 January 2022

Priority of works: Start on/after: Complete by:

Site type:

Tree/Item code Species/Work required	Rate	Quantity	Cost
Brampton Road (BRAMPR), Romsey			
SgI/21 (366880) Sorbus (Whitebeam Cv.) (Sorbus aria 'Lutescens') o/s 76 CRG C/R - gardenside by 1-2m CRW C/R - to clear BT wire by 0.5m		1 tree 1 tree	0.00 0.00
Cherry Hinton Recreation Ground (CHERRO), Cherry Hinton  Sgl/124 (542424) Prunus (Blackthorn) (Prunus spinosa)  RGL Rem - tree to ground level remove fallen tree leaning on fence of 16 headington close what3words guilty.maple.nest		1 tree	0.00
Darwin Drive (DARWID), Arbury			
SgI/5 (083828) Prunus (Wild Cherry) (Prunus avium) o/s Francis Darwin Court CL4 Crown lift to 4m CRB C/R - to clear building by 1-2m		1 tree 1 tree	0.00
Greystoke Road (GREYSR), Cherry Hinton			
Sgl/30 (145524) Prunus (Hybrid Cherry) (Prunus x schmittii) o/s 35 RGL Rem - tree to ground level RST Rem - stump		1 tree 1 tree	0.00 0.00
Hazelwood Close (HAZELC), Arbury			
SgI/72 (087688) Elm (Unspecified) (Ulmus species) RKR Rem - tree and kill root remove small self set Elm sucker		1 tree	0.00



## ARBORICULTURAL WORKS ORDER

Sheet: 2 of 18 Works Order

Tree/Item code Species/Work required	Rate	Quantity	Cost
Tree/Territorie species/Werk required	Nate	Quantity	0031
Sgl/73 (087692) Maple (Norway) (Acer platanoides) CRB C/R - to clear building by 2-3m		1 tree	0.00
SgI/74 (087704) Maple (Norway) (Acer platanoides) CRB C/R - to clear building by 2-3m		1 tree	0.00
SgI/75 (087696) Maple (Norway) (Acer platanoides) COP Coppice		1 tree	0.00
Sgl/76 (087700) Maple (Norway) (Acer platanoides) COP Coppice		1 tree	0.00
Highfield Avenue tree belt (HGHFLDTB), West Chesterton			
Sgl/12 (026272) Scholar's Tree (Common) (Styphnolobium japonica) CRS C/R - sides by 3-5m of the low canopy reaching over garden of 28 redfern.		1 tree	0.00
Histon Road Cemetery (HISTOU), Arbury			
Sgl/90 (517652) Yew (English) (Taxus baccata) CLG C/L - gardenside to 4m CRS C/R - sides by reduce lateral branches flat/building side back by 1-2m		1 tree 1 tree	0.00 0.00
Jesus Green (JESUSI), Market			
Sgl/169 (520032) Apple (Crab) (Malus sylvestris) RFR Rem - tree for replant		1 tree	0.00
Larkin Close (LARKIC), Kings Hedges			
Sgl/28 (227872) Prunus (Wild Cherry) (Prunus avium) s/o flats CRB C/R - to clear building by 2-3m RDW Rem - deadwood		1 tree 1 tree	0.00 0.00



## ARBORICULTURAL WORKS ORDER

Sheet: 3 of 18 Works Order

Tree/Item code Species/Work required	Rate	Quantity	Cost
Sgl/29 (227868) Maple (Norway) (Acer platanoides) s/o flats			
CL4 Crown lift to 4m		1 tree	
CRS C/R - sides by reduce crown facing flats by 2-3m		1 tree	0.00
CRHG C/R - height by reduce the overhang over the flats roof back by at		1 tree	0.00
least 4-5m or in line with sides.			
RDW Rem - deadwood		1 tree	0.00
Paradise Nature Reserve (PARADN), Newnham			
SgI/23 (007816) Ash (Common) (Fraxinus excelsior) adj Owlstone Croft			
CRT C/R - by tree has split at base of trunk. reduce section over the road by 8-10m and section over paradise Nature Reserve by 6-8m		1 tree	0.00
Rush Grove (RUSHGR), Cherry Hinton			
SgI/6 (150034) Mulberry (Black) (Morus nigra) r/o block 14-18  BRANC Reduce specified branch by reduce lowest branch growing towards no.23 by 2m		1 tree	
St Andrew's Church Chesterton (STANDU), East Chesterton			
Sgl/66 (531568) Maple (Sycamore) (Acer pseudoplatanus)  CRB C/R - to clear building by prune back from no. 48 Longworth Ave by 2-3m		1 tree	0.00
St Thomas's Road (STTHOM), Coleridge			
SgI/20 (187692) Thorn (Hawthorn) (Crataegus monogyna) SSIVY Sever and strip ivy up to 1 metre above ground level		1 tree	
Walpole Road (WALPOR), Cherry Hinton			
SgI/147 (153548) Prunus (Unspecified) (Prunus species) r/o 78 ST Bede's Cresc RFR Rem - tree for replant	ent	1 tree	0.00



### ARBORICULTURAL WORKS ORDER

Sheet: 4 of 18 Works Order

Item Ref: 01783

Expenditure code analysis:-

Expenditure code not specified

Schedule item analysis :-

CLG	C/L - gardenside to	1 tree @ 0.00
COP	Coppice	2 trees @ 0.00
CRB	C/R - to clear building by	5 trees @ 0.00
CRG	C/R - gardenside by	1 tree @ 0.00
CRHG	C/R - height by	1 tree @ 0.00
CRS	C/R - sides by	3 trees @ 0.00
CRT	C/R - by	1 tree @ 0.00
CRW	C/R - to clear BT wire by 0.5m	1 tree @ 0.00
RDW	Rem - deadwood	2 trees @ 0.00
RFR	Rem - tree for replant	2 trees @ 0.00
RGL	Rem - tree to ground level	2 trees @ 0.00
RKR	Rem - tree and kill root	1 tree @ 0.00
RST	Rem - stump	1 tree @ 0.00

Contractor: Total cost: 0.00

Issued by:

Kenny McGregeor



Sheet: 5 of 18



This map is reproduced from Ordnance Survey material with the permission of Her Majesty's Stationery Office (c) Crown copyright.

Unauthorised reproduction infringes Crown copyright and may lead to prosecution or civil proceedings." Cambridge City Council (Licence No. 100019730) 2006.



Sheet: 6 of 18

Item Ref: 01783





Sheet: 7 of 18

Item Ref: 01783

# CITY COUNCIL Darwin Drive (DARWID), Arbury FRANCIS DARWIN COURT gç *t*



Sheet: 8 of 18

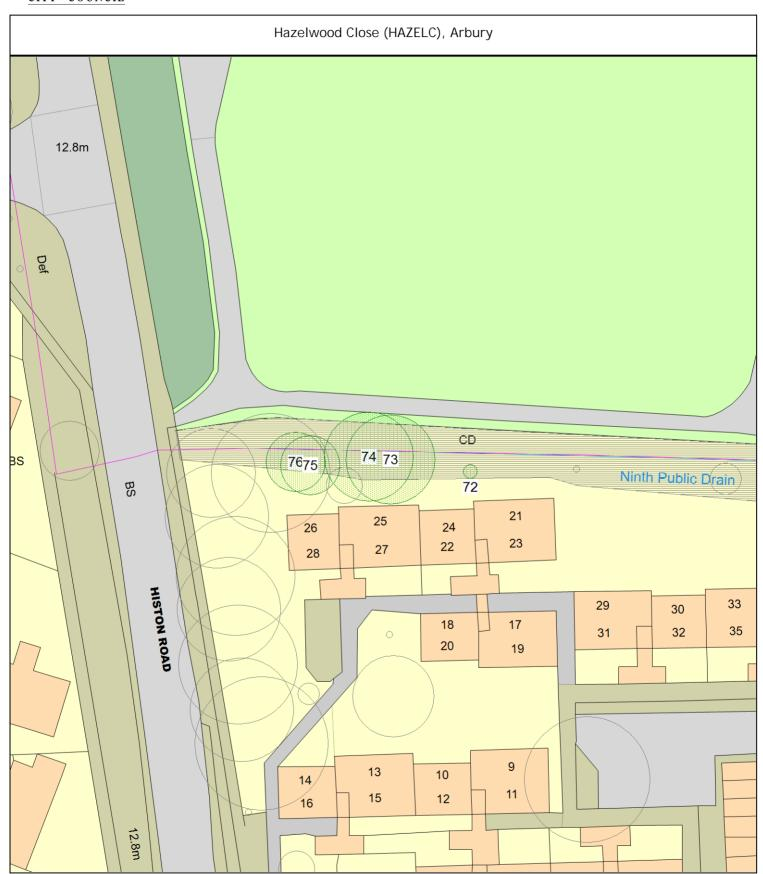


This map is reproduced from Ordnance Survey material with the permission of Her Majesty's Stationery Office (c) Crown copyright.

Unauthorised reproduction infringes Crown copyright and may lead to prosecution or civil proceedings." Cambridge City Council (Licence No. 100019730) 2006.



Sheet: 9 of 18



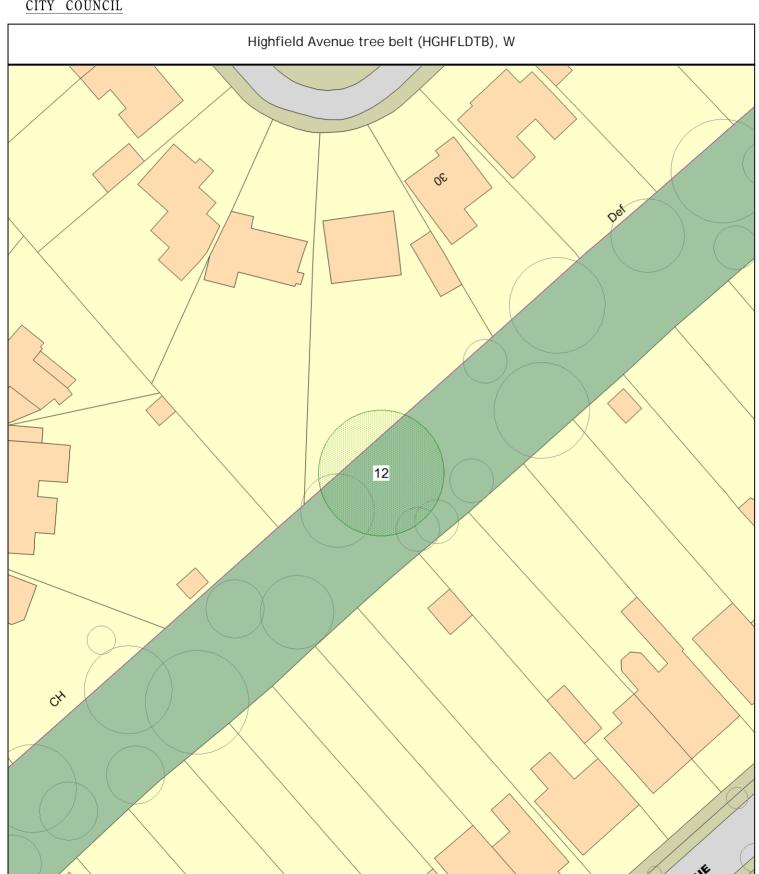
This map is reproduced from Ordnance Survey material with the permission of Her Majesty's Stationery Office (c) Crown copyright.

Unauthorised reproduction infringes Crown copyright and may lead to prosecution or civil proceedings." Cambridge City Council (Licence No. 100019730) 2006.



Sheet: 10 of 18

Item Ref: 01783





Sheet: 11 of 18

CAMBRIDGE



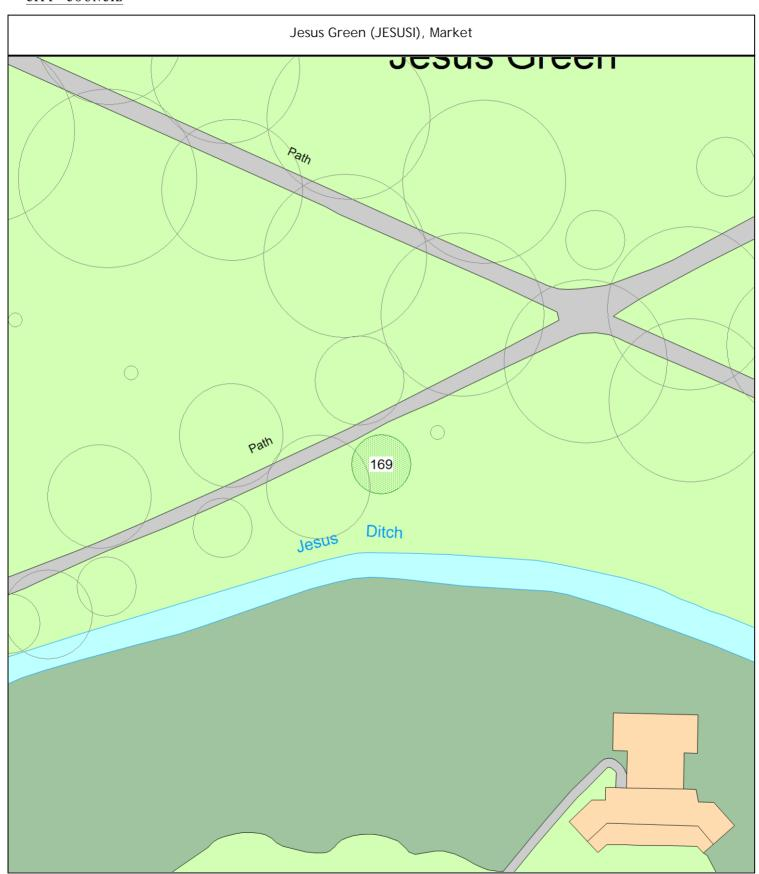
This map is reproduced from Ordnance Survey material with the permission of Her Majesty's Stationery Office (c) Crown copyright.

Unauthorised reproduction infringes Crown copyright and may lead to prosecution or civil proceedings." Cambridge City Council (Licence No. 100019730) 2006.



Sheet: 12 of 18

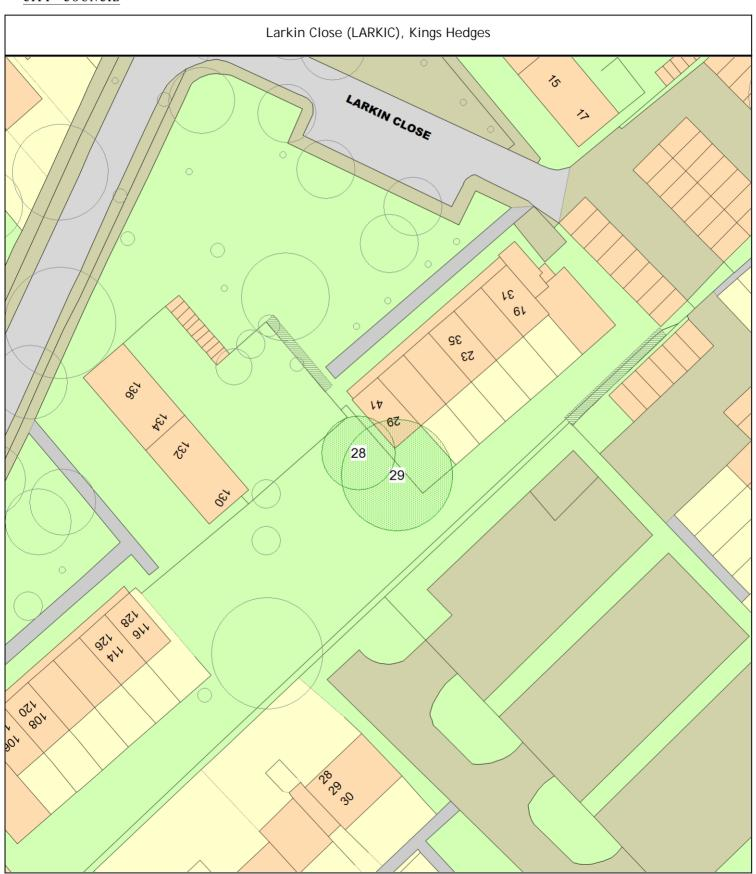
Item Ref: 01783





Sheet: 13 of 18

Item Ref: 01783





Sheet: 14 of 18



This map is reproduced from Ordnance Survey material with the permission of Her Majesty's Stationery Office (c) Crown copyright.

Unauthorised reproduction infringes Crown copyright and may lead to prosecution or civil proceedings." Cambridge City Council (Licence No. 100019730) 2006.



Sheet: 15 of 18

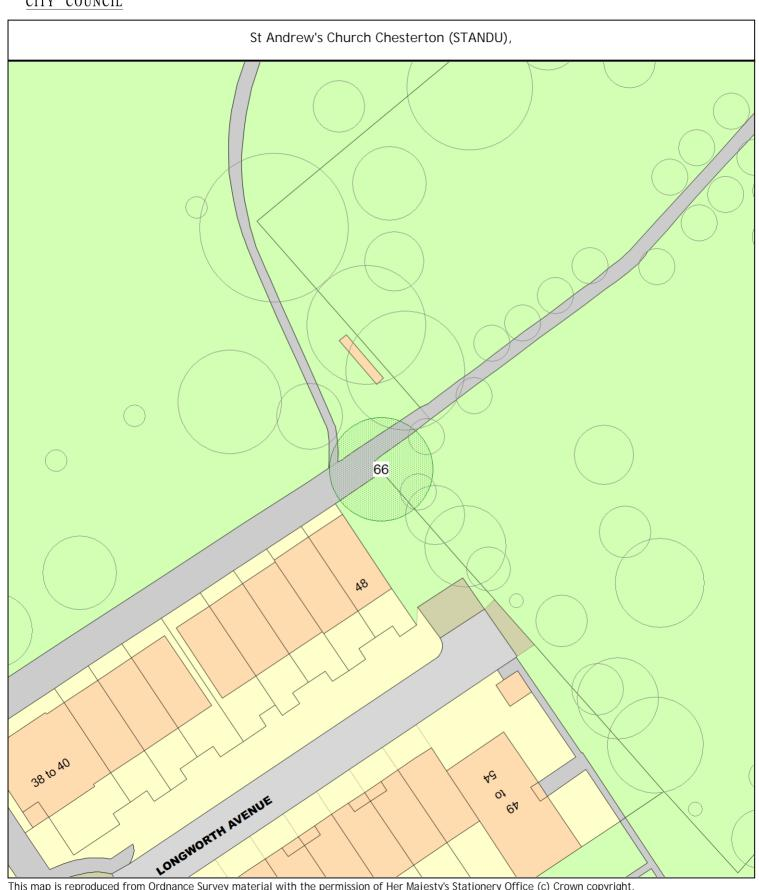


This map is reproduced from Ordnance Survey material with the permission of Her Majesty's Stationery Office (c) Crown copyright.

Unauthorised reproduction infringes Crown copyright and may lead to prosecution or civil proceedings." Cambridge City Council (Licence No. 100019730) 2006.



Sheet: 16 of 18

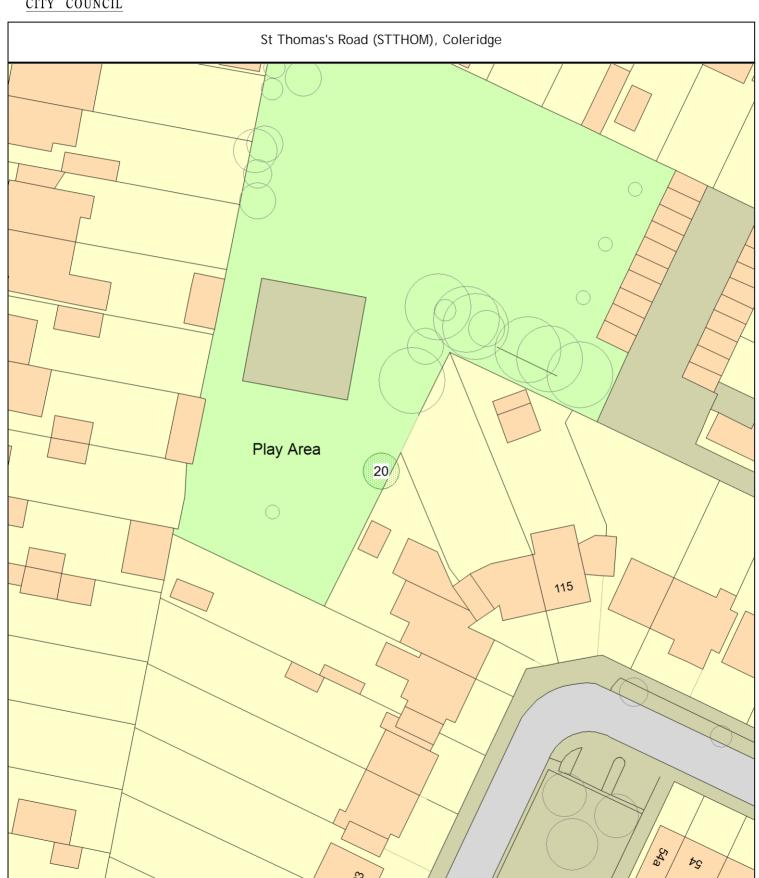


This map is reproduced from Ordnance Survey material with the permission of Her Majesty's Stationery Office (c) Crown copyright.

Unauthorised reproduction infringes Crown copyright and may lead to prosecution or civil proceedings." Cambridge City Council (Licence No. 100019730) 2006.



Sheet: 17 of 18



This map is reproduced from Ordnance Survey material with the permission of Her Majesty's Stationery Office (c) Crown copyright.

Unauthorised reproduction infringes Crown copyright and may lead to prosecution or civil proceedings." Cambridge City Council (Licence No. 100019730) 2006.



Sheet: 18 of 18



This map is reproduced from Ordnance Survey material with the permission of Her Majesty's Stationery Office (c) Crown copyright.

Unauthorised reproduction infringes Crown copyright and may lead to prosecution or civil proceedings." Cambridge City Council (Licence No. 100019730) 2006.