

PLANNED TREE MAINTENANCE

Tree Works Notification	Cr	eated By:				
Public Scrutiny	Date:					
Tree Works reference number and schedule title						
Wards included within p	planned works:					
Abbey	East Chesterton	Queen Ediths				
Arbury	Kings Hedges	Romsey				
Castle	Market	Trumpington				
Cherry Hinton	Newnham	West Chesterton				
Coleridge	Petersfield					
Within following Counc Highways	il service areas:	Parks				
Size of schedule – base	d on number of trees	included witihin:				
Small (< 10 trees)	Medium (11 - 50 trees)	Large (> 50 trees)				
Brief description of the						

PO Box 700, Cambridge, CB1 0JH

www.cambridge.gov.uk • Switchboard: 01223 457000



Tree Works Notification

For tree works submitted under a 'Tree Works Notification' I refer you to Policy GM3 of the Cambridge City Council Citywide Tree Strategy 2016-2026 Part 2:

"All planned tree works will be published on the Council website and through site notices for the community to access at least 20 working days before implementation. The council sees this as an important tool for communicating to the local community about tree work planned for their area and the reasons why the works are necessary." https://www.cambridge.gov.uk/tree-strategy

The notification period will run for 20 days from the date of publication of the schedule.

The majority of the works contained within these schedules consists of minor pruning to address health and safety issues, or more significant works to remove trees that are obviously dead, dying or diseased, or replacement planting for trees that have been removed.

A brief outline of the planned works can be found in the table shown above however; full details of the planned works can be found within the attached schedules and maps.

Please note: where trees are due to be felled, these are marked on site with green tape.

Public Scrutiny

For tree works submitted for 'Public Scrutiny' A brief outline of the planned works which we wish to be publicly scrutinised can be found within the attached schedules and maps which will be available for ten working days following the date of publication.

The planned works could involve either removing healthy trees over 75mm in diameter as measured at 1.5m above ground level and/or any tree work or batch of works that will have a significant impact on the landscape character of an area as assessed by an arboricultural officer. This will include crown reductions of over 30% in branch length on trees that have not previously been reduced.

The table above provides details of the works which are open for public scrutiny, please note that some tree works schedules may contain other works in other service areas than those open to this level of scrutiny. The following details only relate to the significant works considered for scrutiny. Please note: where trees are

due to be felled, these are clearly marked on site with green tape.

I refer you to Policy GM5 of the Cambridge City Council <u>Citywide Tree Strategy</u> <u>2016-2026 Part 2</u>:

"When considering tree works on City Council land, the Council will invite resident and stakeholder comment regarding the following kinds of work:

- a) Any tree work which will have a significant impact on the character of an area.
- b) Felling healthy trees of over 75mm diameter"

If you wish to make a comment about any of the works proposed, please submit them via this link: <u>Comment on a tree work schedule</u>. All unresolved objections to tree work subject to public scrutiny will be determined by the relevant Executive Councillor.

ABRIDGE CITY COUNCIL

Sheet: 1 of 24

Works Order

Item Ref: 02173

CITI COUNCIL						
Location: TMP West Chesterton		Order no/ref: Contract/Client Ref: Item created: 14 February 2024				
Site type:		Priority of works: Start on/after: Complete by:				
Tree/Item code	Species/Work required	Rate	Quantity	Cost		
Ascham Road (ASCF	IAR), West Chesterton					
Sgl/14 (428232)	Prunus (Flowering Cherry) (Pru (///maple.worry.winter)	ınus 'Pink Shell') opp 9/11				
RFR Rem	- tree for replant		1 tree	0.00		

Belvoir Road (BELVOR), West Chesterton

Sgl/1 (420400) Lime (Small Leaved) (Tilia cordata) s/o 16 Humberstone Rd (///trap. CRB C/R - to clear building by - prune back the 3 limbs over roof, into trunk.	pipe.shorts) 1 tree	0.00
RDW Rem - deadwood	1 tree	0.00
Sgl/9 (420420) Lime (Small Leaved) (Tilia cordata) o/s 48 (///loaded.maple.guard) CLT C/L - to lift to just above gutter height RDW Rem - deadwood	1 tree 1 tree	0.00 0.00
Sgl/10 (420424) Lime (Common) (Tilia x europaea) o/s 39 (///tuck.rests.entire) CL5 Crown lift to 5m - on building side	1 tree	

Carlton Way (CARLTW), West Chesterton

SgI/25 (083080)	Alder (Italian) (Alnus cordata)	o/s 18	(///beams.loses.buyers)	
CL2.5 Crown I	ift to 2.5m			1 tree
Newly planted 20)19/2020			

Chesterton Road (CHESTS), West Chesterton

Sgl/54 (041524)	Lime (Silver Cv.) (Tilia tomentosa 'Brabant') (///ritual.polite.heap)		
CLT C/L-t	o - remove 3 lowest limbs into mainstem	1 tree	0.00

Sgl/56 (041488) Lime (Silver Cv.) (Tilia tomentosa 'Brabant') 223/225 (///fines.trader.pops) CLY Crown lift by - Remove lowest 4 limbs into mainstem 1 tree



Sheet: 2 of 24

ARBORICULTURAL WORKS ORDER

Works Order

Tree/Item code Species/Work required Rate	Quantity	Cost
Sgl/60 (421376) Lime (Silver Cv.) (Tilia tomentosa 'Brabant') o/s 215-217 (///decide CLT C/L - to - remove 3 lowest branches	e.young.pigs) 1 tree	0.00
Sgl/61 (421368) Lime (Unspecified) (Tilia species) o/s 207 (///trades.limp.rabble) CLT C/L - to - crown lift to 5m on building side, remove dead limb. Take back other growth into side branches	1 tree	0.00
Sgl/62 (421604) Lime (Silver Cv.) (Tilia tomentosa 'Brabant') (///bliss.fallen.same) CLT C/L - to - remove 3 lowest limbs	1 tree	0.00
Sgl/70 (421360) Lime (Silver Cv.) (Tilia tomentosa 'Brabant') (///gets.intelligible.ch CL2.5 Crown lift to 2.5m - do not remove any significant branches, prune out smaller growth up to 2.5m.	op) 1 tree	
Newly planted 2019/2020		
Sgl/84 (421280) Lime (Large Leaf) (Tilia platyphyllos) opp 99 (///wonderfully.think RDW Rem - deadwood - above pavement and parking spot	s.asleep) 1 tree	0.00
Chestnut Grove (CHESTG), West Chesterton		
Sgl/2 (421804) Aesculus (Horse Chestnut) (Aesculus hippocastanum) o/s 23		
(///stay.bounty.rear)BRANC Reduce specified branch by - remove limb over parking space into main side branch.	1 tree	
Prune back branches from houses 23 and 24 by 2-3m.		
Corona Road (CORONR), West Chesterton		
Sgl/1 (422000) Pear (Callery Cv.) (Pyrus calleryana 'Chanticleer') s/o 28 (///meant.: BRANC Reduce specified branch by - reduce height of leader growing over roadside by 2-3m	snack.poker) 1 tree	
Croft Holme Lane (CROFTH), West Chesterton		
Sgl/1 (421292) Lime (Silver Cv.) (Tilia tomentosa 'Brabant') o/s Staples (///weep.fir CLY Crown lift by - remove bottom 4 branches	red.popped) 1 tree	



ARBORICULTURAL WORKS ORDER

Sheet: 3 of 24

Works Order

Tree/Item code Species/Work requir	ed	Rate	Quantity	Cost
De Freville Avenue (DEFREV), West Cheste	erton			
De l'reville Avende (DEI REV), West cheste				
C	Cv.) (Sorbus aria 'Lutescens') o/s 27 (///	office.cr	-	
CL2.5 Crown lift to 2.5m	m remove small low branch on read		1 tree	0.00
side into main stem.	im - remove small low branch on road		1 tree	0.00
prune back surrounding bran	ches on roadside			
RPC Rem - epicormics - Remove e	pi to flush with the floor		1 tree	0.00
Sgl/18 (422896) Sorbus (Whitebeam) (Sorbus aria) o/s 43 (///ages.loaded.wc	orks)		
BRANC Reduce specified branch by - 41-39 by 2m. Bring in side as	Reduce height in trunk facing houses	·	1 tree	
Sgl/28 (422880) Sorbus (Whitebeam) (Sorbus aria) o/s 73 (///rubble.drives.b	ath)		
\$WR Recommended Works - see C facing 71.			1 tree	
- Remove ivy				
Sgl/31 (422860) Sorbus (Whitebeam (///snack.agreed.sc	Cv.) (Sorbus aria 'Lutescens') o/s 80/82			
	ing branches in to mainstem where		1 tree	0.00
Gilbert Road (GILBER), Arbury				
Sgl/66 (423332) Birch (Silver) (Betul RFR Rem - tree for replant	a pendula) o/s 116/118 (///dips.music.h	uman)	1 tree	0.00
YTM Young tree maintenance - Re	Imus 'New Horizon') o/s 107/109 (///lace move poorly attached leader, facing	.fixed.la	ikes) 1 tree	0.00
roadside at approx 3m in hei CLT C/L - to - approx 2.5m	ght.		1 tree	0.00
	Imus 'New Horizon') o/s 83/85 (///sheep.	simple.r	,	
CL2.5 Crown lift to 2.5m			1 tree	
Sgl/99 (423392) Elm (Hybrid Cv.) (U CL2.5 Crown lift to 2.5m	Imus 'New Horizon') o/s 62 (///organ.loud	d.palace) 1 tree	
Sgl/101 (423244) Elm (Hybrid Cv.) (CL2.5 Crown lift to 2.5m	Ulmus 'New Horizon') o/s 53 (///joined.fa	armer.m	aking) 1 tree	



ARBORICULTURAL WORKS ORDER

Sheet: 4 of 24

Works Order

Tree/Item code Species/W	/ork required	Rate	Quantity	Cost
SgI/109 (423408) Elm (Hy CLT C/L - to - Remove	/brid Cv.) (Ulmus 'New Horizon') o/s 38/40 (///s the lowest 4 branches	snows.zeal.en	counter) 1 tree	0.00
Sgl/135 (423452) Elm (Hy CL2.5 Crown lift to 2.5m	ybrid Cv.) (Ulmus 'New Horizon') opp school (///	'trips.forces.h	nired) 1 tree	
Gurney Way (GURNEW), West Cl	nesterton			
•	ow) (Pyrus nivalis) o/s 3 (///will.nurses.alone) oranch by - remove stub from tear out		1 tree	
Highfield Avenue (HIGHFA), We	st Chesterton			
	thorn (Willow Leaved) (Hippophae salicifolia 'Stro	eetwise') 31/	33	
CL2.5 Crown lift to 2.5m	o.exam.quarrel)		1 tree	
•	ver) (Betula nigra) o/s 14/16 (///faces.mash.us	sage)		
CL2.5 Crown lift to 2.5m BRANC Reduce specified I	oranch by - remove secondary leader on roadside		1 tree 1 tree	
Highworth Avenue (HIGHWA), W	/est Chesterton			
o	n Cv. (Cultivar) (Liquidambar styraciflua 'Worple	sdon') o/s 15.	/17	
location 4 CLY Crown lift by - Rei	on consultation (///counts.scuba.elaborate) move 4 lowest branches		1 tree	
	m Cv. (Cultivar) (Liquidambar styraciflua 'Worples	sdon') o/s 8/	10	
CLY Crown lift by - Rei	on consultation (///asks.report.acute) move 5 lowest branches		1 tree	
G	n Cv. (Cultivar) (Liquidambar styraciflua Worples	sdon') o/s 9/	11	
	on consultation (///clock.alarm.tribes) nove the 3 lowest branches		1 tree	
Sgl/8 (425040) Sorbus (Sv CLY Crown lift by - rer	vedish Whitebeam) (Sorbus x intermedia) o/s 6 nove 2 lowest branches	(///soaks.cod	ol.today) 1 tree	



Sheet: 5 of 24

ARBORICULTURAL WORKS ORDER

Works Order

Tree/Item code	Species/Work required	Rate	Quantity	Cost
Hurst Park Avenue (H	IURSTP), West Chesterton			
	Direh (Cilver) (Detule pendule) o (o FF (F7 (///colled cilent fil	~ ~)		
SgI/32 (425468) BRANC Reduce	Birch (Silver) (Betula pendula) o/s 55/57 (///called.silent.fil e specified branch by - reduce tallest branch by 2m	es)	1 tree	
	e - lodging branch		1 tree	0.00
	deadwood		1 tree	0.00
SgI/41 (425488) RDW Rem - c	Birch (Unspecified) (Betula species) o/s 75/77 (///focal.legs deadwood on low branch over road	.family)	1 tree	0.00
	0 West Chasterton			
Leys Avenue (LEYSAV), west chester ton			
Sgl/14 (426020)	Birch (Chinese Red Barked) (Betula albosinensis 'Fascination') (///civic.winter.slap)	32/34		
CL2.5 Crown	lift to 2.5m		1 tree	
SgI/25 (426036)	Thorn (Midland Hawthorn Cv.) (Crataegus laevigata 'Paul's Scar (///final.tested.exist)	⁻let') o/	s 12/14	
RFR Rem - t	tree for replant		1 tree	0.00
Manhattan Drive (MAI	NHAD), West Chesterton			
SgI/2 (426404)	Prunus (Purple-leaf Plum) (Prunus cerasifera 'Pissardii') o/s 12 (///lush.gear.rams)			
RFR Rem - t	tree for replant		1 tree	0.00
Metcalfe Road (METC	AR), West Chesterton			
SgI/1 (426600)	Birch (Silver) (Betula pendula) adj 22 Carlton way (///emerge	nears s	witch)	
0 1 /	e specified branch by - reduce low limb over road by approx	.years.s	1 tree	
* it is tl	he limb with a patch of exposed sapwood under it.			
Sgl/31 (426696)	Birch (Chinese Red Barked) (Betula albosinensis 'Fascination')	opp 2/4		
CLT C/L - to	(///tuned.flap.intervals) p 1.5m		1 tree	0.00



ARBORICULTURAL WORKS ORDER

Sheet: 6 of 24

Works Order

Sgl/6 (427508)	CHAA), West Chesterton Birch (Chinese Red Barked) (Betula albosinensis 'Fascination') a (///asserts.sober.arts)	dj 2		
		dj 2		
		2		
CL3 Crown I			1 tree	
	Apple (Three Lobed Crab) (Malus trilobata) o/s 8/10 (///space	es.grit.vi	-	
CLT C/L - to	i 2m		1 tree	0.00
Sgl/12 (427496)	Apple (Three Lobed Crab) (Malus trilobata) o/s 12/14 (///laz	y.evenly		
YIM Young t roadsid	ree maintenance - remove competing leader, closest to the e.		1 tree	0.00
CL2.5 Crown I	ift to 2.5m		1 tree	
v	Birch (Silver) (Betula pendula) o/s 36/38 (///fruit.cakes.dizz remove deadwood	y)	1 tree	0.00
SgI/25 (427444)	Thorn (Hybrid Cockspur) (Crataegus x lavallei) o/s 41/43 (///give.nobody.newly)			
	specified branch by - see central leader with crack in owing towards 43, reduce by 2m.		1 tree	
Expenditure code	analysis -			

Expenditure	ahoo	not	snecified
Lypenuiture	COUE	ΠOL	specifieu

Schedule ne	m analysis :-	
CLH	C/L - over highway to 3.5-4.5m	1 tree @ 0.00
CLT	C/L - to	10 trees @ 0.00
COC	C/0	1 tree @ 0.00
CRB	C/R - to clear building by	1 tree @ 0.00
RDW	Rem - deadwood	5 trees @ 0.00
RFR	Rem - tree for replant	4 trees @ 0.00
RHG	Remove - lodging branch	1 tree @ 0.00
RPC	Rem - epicormics	1 tree @ 0.00
YTM	Young tree maintenance	2 trees @ 0.00

ARBORICULTURAL WORKS ORDER

CAMBRIDGE CITY COUNCIL

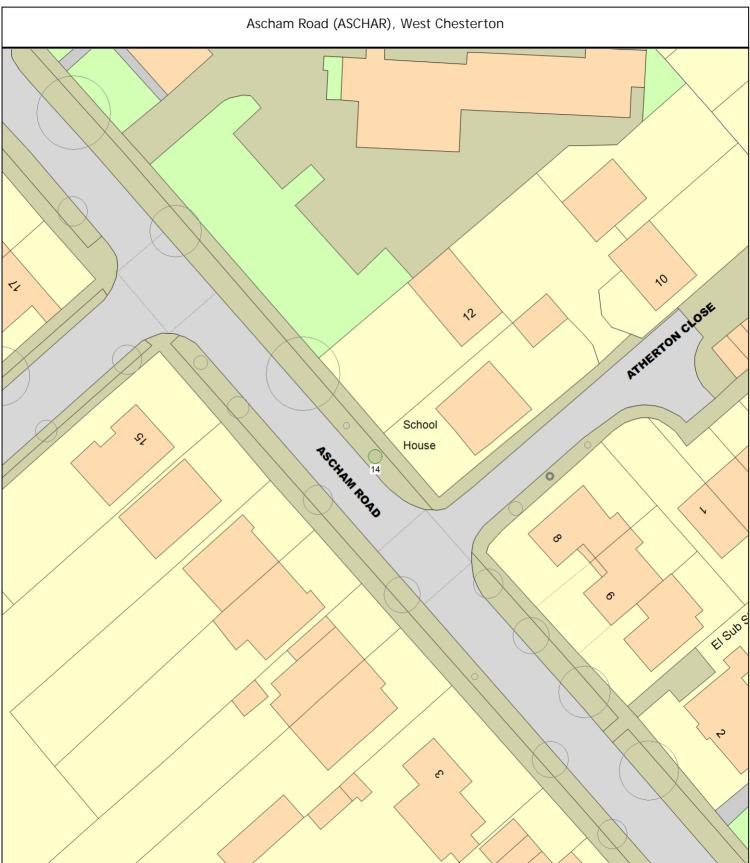
Sheet: 7 of 24

Works Order

Item Ref: 02173

Contractor: Total cost: 0.00 Issued by: Jake Camilleri

CAMBRIDGE CITY COUNCIL



This map is reproduced from Ordnance Survey material with the permission of Her Majesty's Stationery Office (c) Crown copyright. Unauthorised reproduction infringes Crown copyright and may lead to prosecution or civil proceedings." Cambridge City Council (Licence No. 100019730) 2006.

CAMBRIDGE CITY COUNCIL



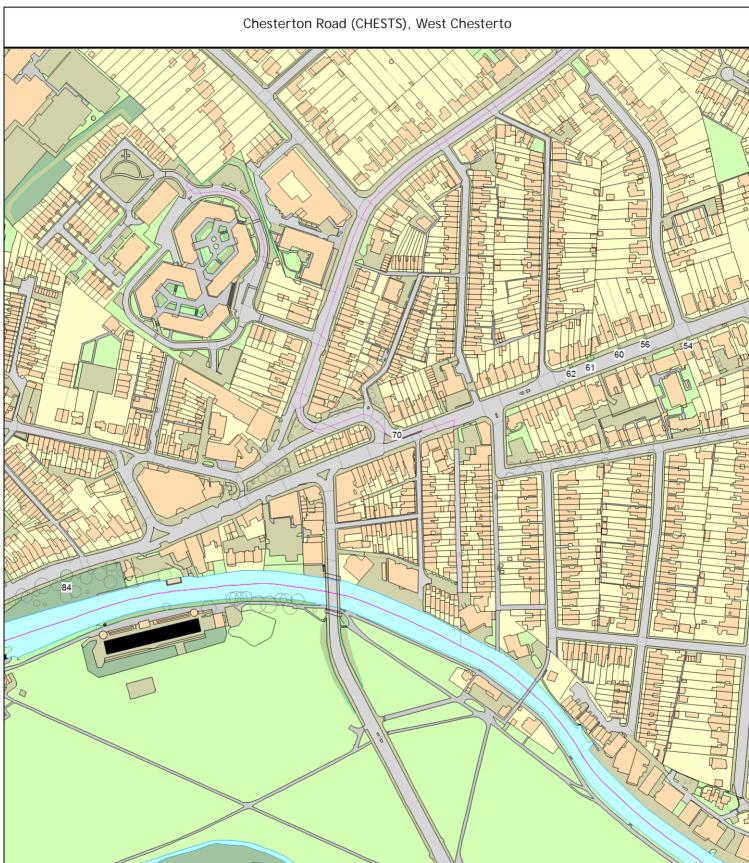
This map is reproduced from Ordnance Survey material with the permission of Her Majesty's Stationery Office (c) Crown copyright. Unauthorised reproduction infringes Crown copyright and may lead to prosecution or civil proceedings." Cambridge City Council (Licence No. 100019730) 2006.





This map is reproduced from Ordnance Survey material with the permission of Her Majesty's Stationery Office (c) Crown copyright. Unauthorised reproduction infringes Crown copyright and may lead to prosecution or civil proceedings." Cambridge City Council (Licence No. 100019730) 2006.





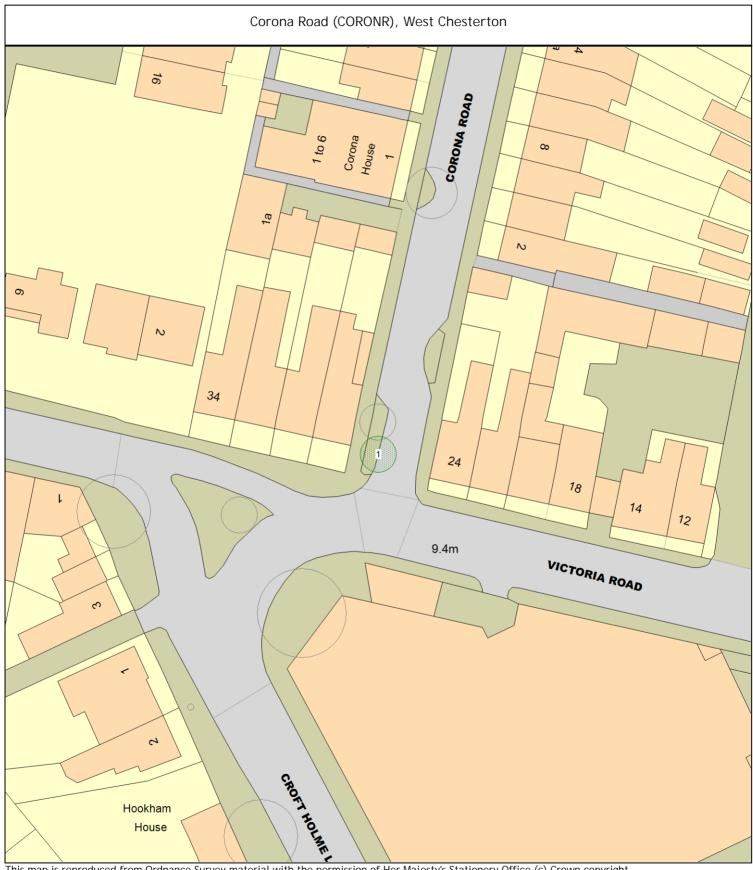
This map is reproduced from Ordnance Survey material with the permission of Her Majesty's Stationery Office (c) Crown copyright. Unauthorised reproduction infringes Crown copyright and may lead to prosecution or civil proceedings." Cambridge City Council (Licence No. 100019730) 2006.





This map is reproduced from Ordnance Survey material with the permission of Her Majesty's Stationery Office (c) Crown copyright. Unauthorised reproduction infringes Crown copyright and may lead to prosecution or civil proceedings." Cambridge City Council (Licence No. 100019730) 2006.





This map is reproduced from Ordnance Survey material with the permission of Her Majesty's Stationery Office (c) Crown copyright. Unauthorised reproduction infringes Crown copyright and may lead to prosecution or civil proceedings." Cambridge City Council (Licence No. 100019730) 2006.





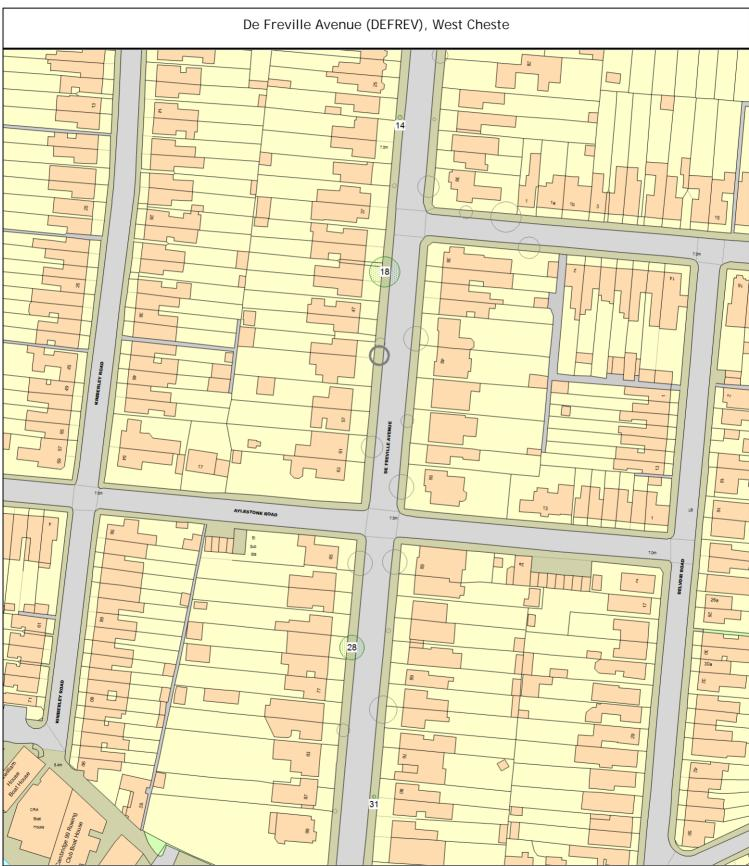


This map is reproduced from Ordnance Survey material with the permission of Her Majesty's Stationery Office (c) Crown copyright. Unauthorised reproduction infringes Crown copyright and may lead to prosecution or civil proceedings." Cambridge City Council (Licence No. 100019730) 2006.

ARBORICULTURAL WORKS ORDER



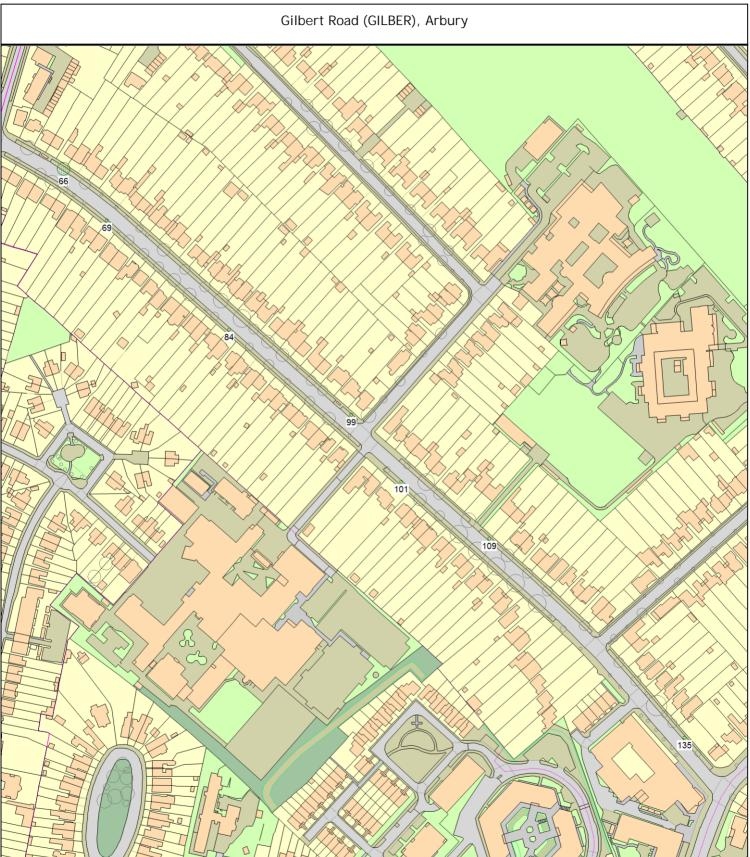
Item Ref: 02173



This map is reproduced from Ordnance Survey material with the permission of Her Majesty's Stationery Office (c) Crown copyright. Unauthorised reproduction infringes Crown copyright and may lead to prosecution or civil proceedings." Cambridge City Council (Licence No. 100019730) 2006.

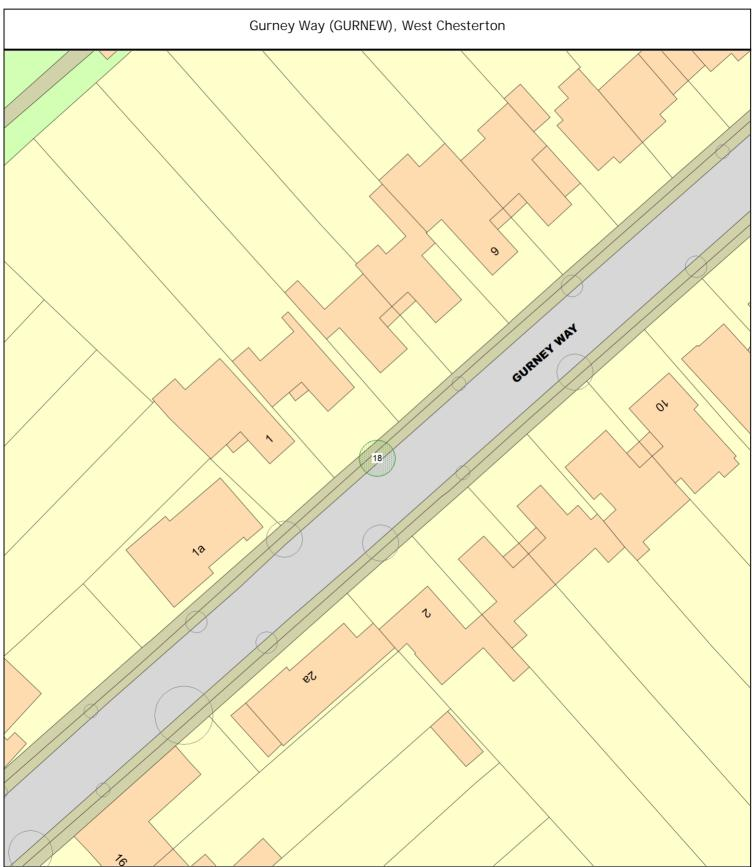
ARBORICULTURAL WORKS ORDER





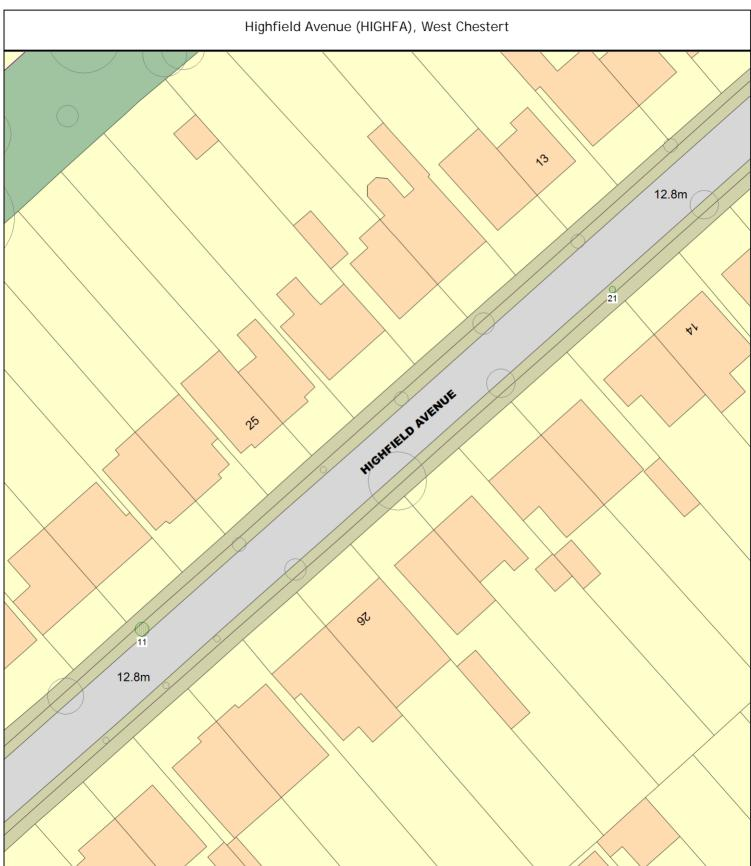
This map is reproduced from Ordnance Survey material with the permission of Her Majesty's Stationery Office (c) Crown copyright. Unauthorised reproduction infringes Crown copyright and may lead to prosecution or civil proceedings." Cambridge City Council (Licence No. 100019730) 2006.





This map is reproduced from Ordnance Survey material with the permission of Her Majesty's Stationery Office (c) Crown copyright. Unauthorised reproduction infringes Crown copyright and may lead to prosecution or civil proceedings." Cambridge City Council (Licence No. 100019730) 2006.

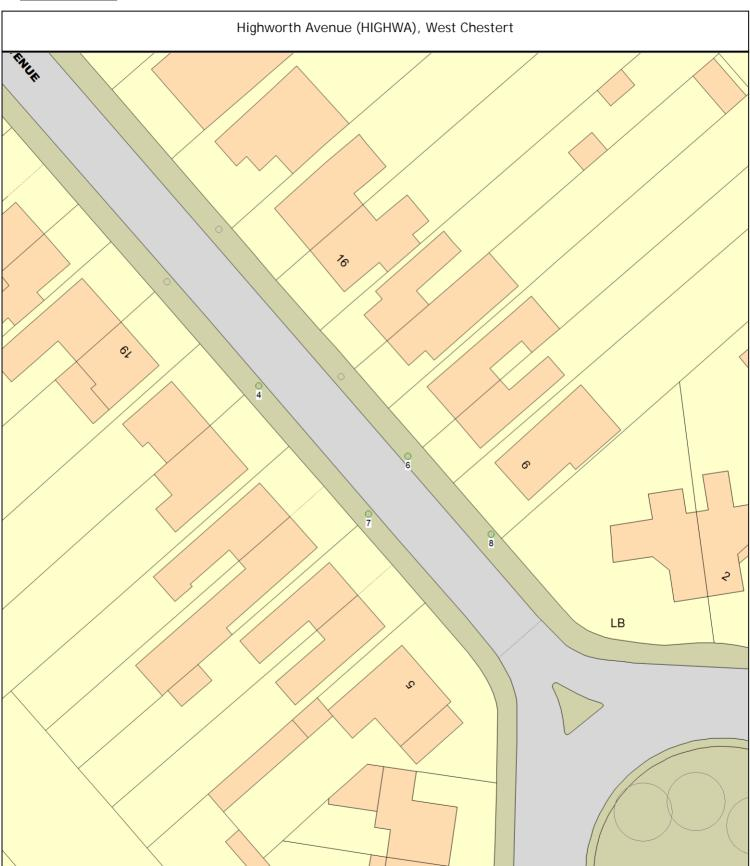




This map is reproduced from Ordnance Survey material with the permission of Her Majesty's Stationery Office (c) Crown copyright. Unauthorised reproduction infringes Crown copyright and may lead to prosecution or civil proceedings." Cambridge City Council (Licence No. 100019730) 2006.

ARBORICULTURAL WORKS ORDER

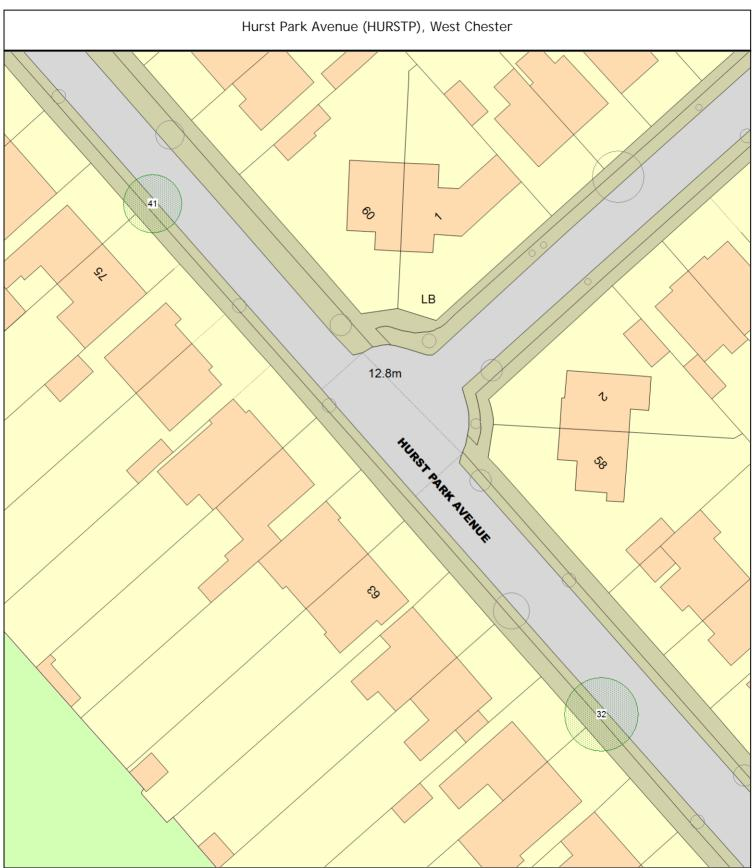




This map is reproduced from Ordnance Survey material with the permission of Her Majesty's Stationery Office (c) Crown copyright. Unauthorised reproduction infringes Crown copyright and may lead to prosecution or civil proceedings." Cambridge City Council (Licence No. 100019730) 2006.



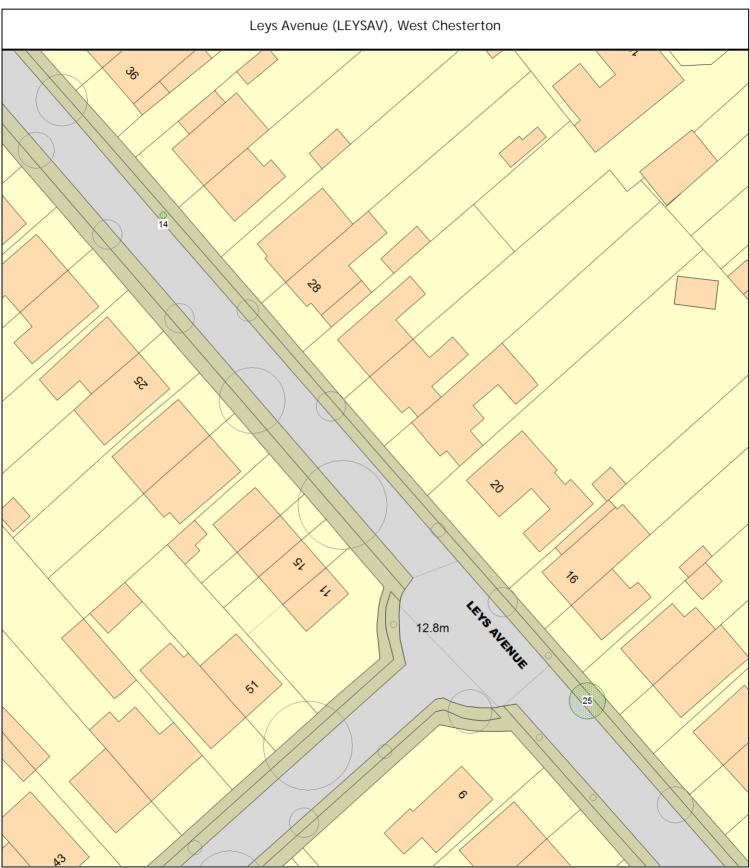




This map is reproduced from Ordnance Survey material with the permission of Her Majesty's Stationery Office (c) Crown copyright. Unauthorised reproduction infringes Crown copyright and may lead to prosecution or civil proceedings." Cambridge City Council (Licence No. 100019730) 2006.







This map is reproduced from Ordnance Survey material with the permission of Her Majesty's Stationery Office (c) Crown copyright. Unauthorised reproduction infringes Crown copyright and may lead to prosecution or civil proceedings." Cambridge City Council (Licence No. 100019730) 2006.

DGE

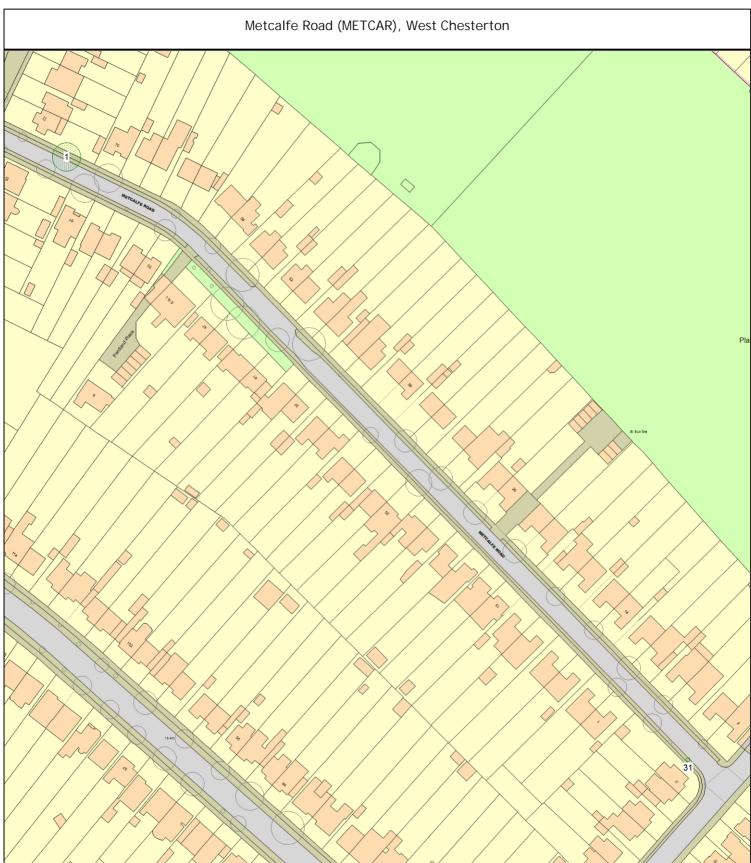
CITY COUNCIL

ARBORICULTURAL WORKS ORDER



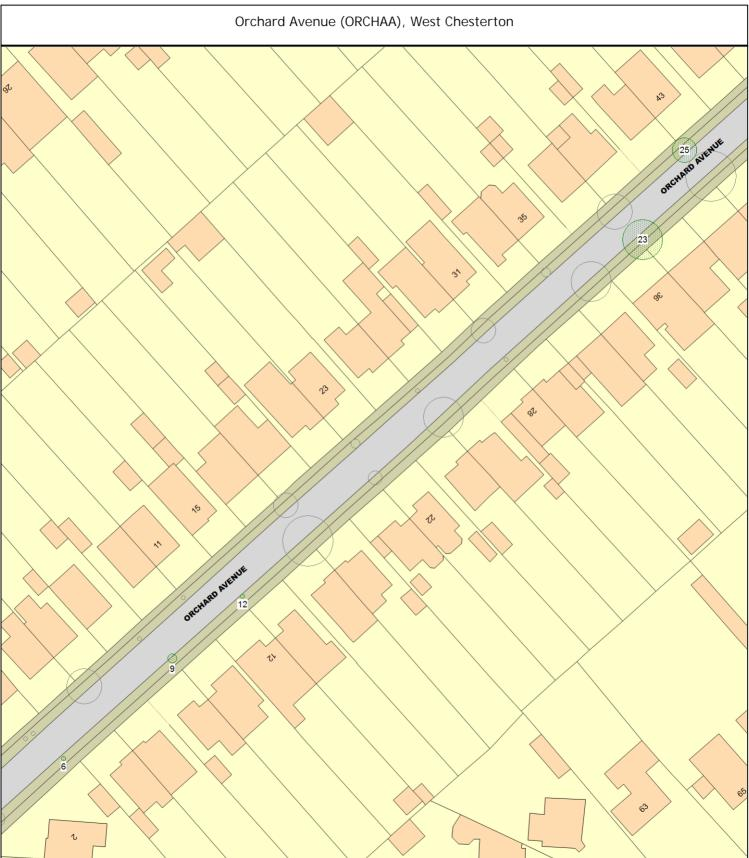
This map is reproduced from Ordnance Survey material with the permission of Her Majesty's Stationery Office (c) Crown copyright. Unauthorised reproduction infringes Crown copyright and may lead to prosecution or civil proceedings." Cambridge City Council (Licence No. 100019730) 2006.

ARBORICULTURAL WORKS ORDER



This map is reproduced from Ordnance Survey material with the permission of Her Majesty's Stationery Office (c) Crown copyright. Unauthorised reproduction infringes Crown copyright and may lead to prosecution or civil proceedings." Cambridge City Council (Licence No. 100019730) 2006.





This map is reproduced from Ordnance Survey material with the permission of Her Majesty's Stationery Office (c) Crown copyright. Unauthorised reproduction infringes Crown copyright and may lead to prosecution or civil proceedings." Cambridge City Council (Licence No. 100019730) 2006.